Late Backup <u>H</u>

AN ORDINANCE REZONING AND CHANGING THE ZONING MAP FOR THE **PROPERTY LOCATED AT 2420 NUECES STREET IN THE WEST UNIVERSITY** NEIGHBORHOOD PLAN AREA FROM MULTIFAMILY RESIDENCE **DENSITY-NEIGHBORHOOD MODERATE** HIGH PLAN (MF-4-NP)COMBINING DISTRICT TO MULTIFAMILY RESIDENCE MODERATE HIGH **DENSITY-CONDITIONAL OVERLAY-NEIGHBORHOOD PLAN (MF-4-CO-NP) COMBINING DISTRICT.**

BE IT ORDAINED BY THE CITY COUNCIL OF THE CITY OF AUSTIN:

PART 1. The zoning map established by Section $25-2_{\pi}191$ of the City Code is amended to change the base district from multifamily residence moderate high density-neighborhood plan (MF-4-NP) combining district to multifamily residence moderate high density-conditional overlay-neighborhood plan (MF-4-CO-NP) combining district on the property described in Zoning Case No. C14-2007-0117, on file at the Neighborhood Planning and Zoning Department, as follows:

Lots 8-9, Outlot 48, Division D, Frank Rainey Subdivision, a subdivision in the City of Austin, Travis County, the property being more particularly described in a deed of record in Volume 1993, Page 410, of the Deed Records of Travis County, Texas (the "Property"),

locally known as 2420 Nueces Street, in the City of Austin, Travis County, Texas, and generally identified in the map attached as Exhibit "A".

PART 2. The Property within the boundaries of the conditional overlay combining district established by this ordinance is subject to the following conditions:

Development of the Property must comply with the site development standards of the MF-4 zoning district. The Property may not be developed under Chapter 25-2, Subchapter 3, Article 3, Division 9 (*University Neighborhood Overlay District Requirements*) of the City Code.

PART 3. Except as otherwise provided in this ordinance, the Property is subject to Ordinance No. 040826-57 that established the West University neighborhood plan combining district.

Draft 12/10/2007

5

6

7 8

9 10

11

12

13

14

15

16 17

18

19

20

21 22⁻

23

24 25

26

27 28

29

30

31

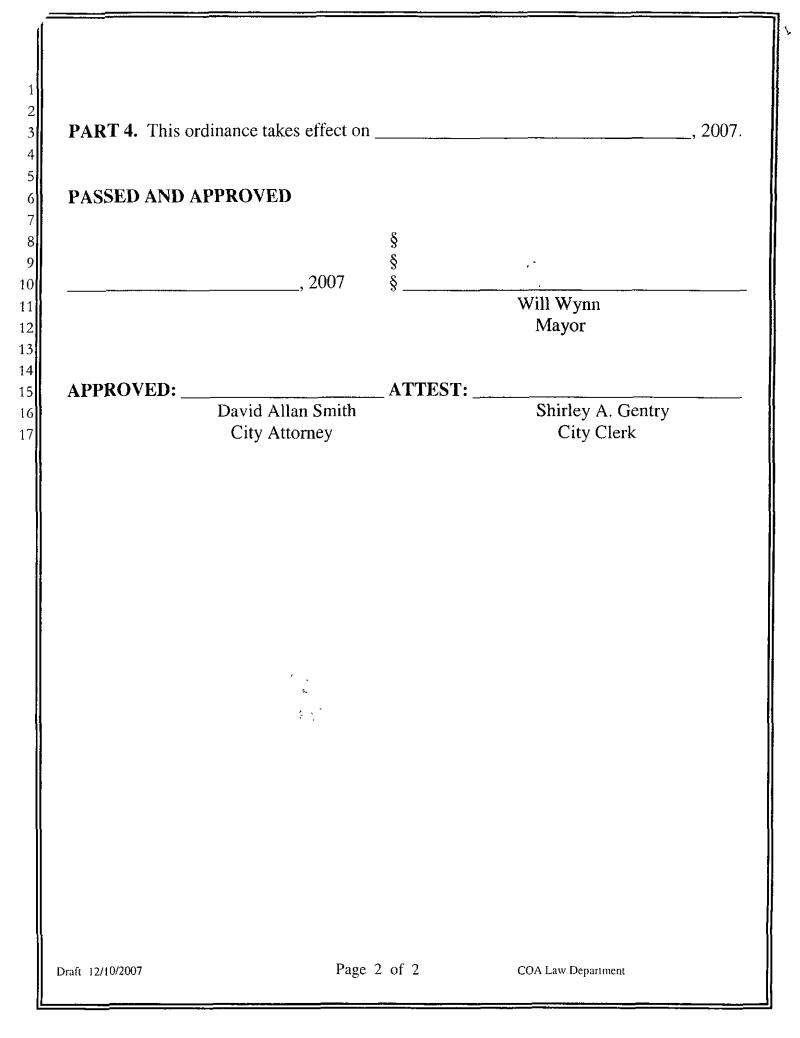
32| 33

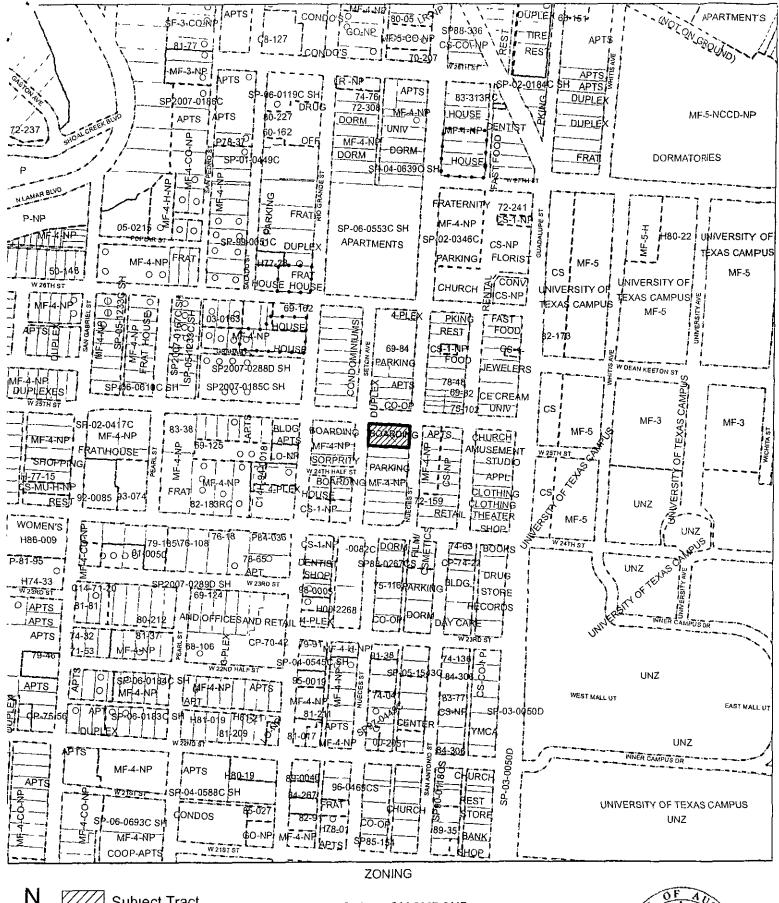
34

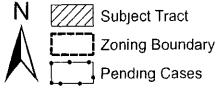
35

36 37

COA Law Department







1" = 400'

ZONING CASE# C14-2007-0117 ADDRESS[,] 2420 NUECES ST SUBJECT AREA: 0.4142 ACRES GRID, J24 MANAGER[,] J. ROUSSELIN



OPERATOR SM No warranty is made by the City of Aust

This map has been produced by GTS. Services for the sole purpose of geographic reference No warranty is made by the City of Austin regarding specific accuracy or completeness.