

Parks & Recreation Department Public Works Department Transportation Department Late Backup



# Greater Austin Trails Program

- Follow-Up on Council Resolution 20080424-64

March 26, 2009



# Why are We Here?



- Overview
- **▶** Trails Master Plan
- **▶** Process Changes
- Organizational Changes
- **→** Advantages of the Proposed Approach ,
- **→** Interactive Map
- **▶** Report on Working Group Accomplishments
- **▶** Follow-Up/Next Steps
- Questions



#### Overview – Resolution 2008-0424-64



- **▶** What was the Council's Concern?
  - Provide an integrated and inclusive approach to planning trails that served both recreational and multi-modal transportation needs.
- **→** To whom were the concerns addressed?
  - Parks and Recreation
  - Public Works
  - Transportation
- **▶** What did the Council ask us to do?
  - Adopt a comprehensive approach to trails planning.
  - Coordinate with other stakeholders.
  - Develop implementation strategies.
  - Provide a report on completion of these tasks prior to presentation of the Bicycle Master Plan and Parks and Recreation Long Range Plan.



#### Trails Master Plan



- **→** Vision
- Purpose
- **⇒** Structure
- **▶** Inclusive
- **▶** Processes for Revising and Updating the Plan
- **▶** Potential Funding Mechanism
- **➡** Reporting and Accountability



#### Trails Master Plan Vision



To create an interconnected non-motorized network of on-road routes and off-road trail corridors the provide both single and multi-use purposes that include recreation, environmental and historic preservation, transportation, and socialization and health benefits.



#### Trails Master Plan Purpose



# Provide a platform to enhance multi-jurisdictional and interdisciplinary planning for regional execution and implementation with the following objectives:

- Assure new development or redevelopment does not interrupt proposed or planned trail routes or otherwise hinder efficient public access to or from the trail.
- **▶** Develop the mechanisms necessary to require land or public easement.
- → Assure current and future code regulations and policies do not conflict or impede with future trail implementation.
- ♣ Assure resources for sustainable design, construction, and maintenance of the trails network through Capital Improvement Projects, operating budgets, and other funding sources.



## Trails Program "Inclusivity"



- ▶ Plan will be prepared transparently with full public participation
- "Owning" Departments
  - Parks and Recreation
  - Public Works
  - Transportation
- Stakeholder Organizations
  - Watershed Protection and Development Review
  - Austin Water Utility
  - Austin Energy
  - Real Estate
  - Neighborhood Planning & Zoning
  - Texas Department of Transportation
  - Travis County
  - Others



#### Trails Master Plan Structure



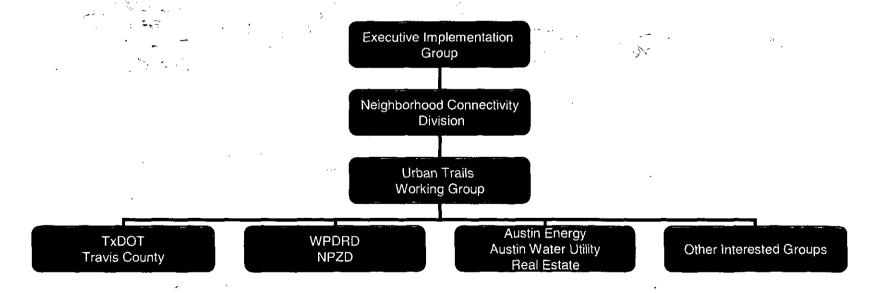
- **▶** Vision Statement
- Purpose
- **▶** Current and Future Trails Inventory
  - Geospatial Database
  - Interactive Map
- **→** Process for Updating and Revising the Plan
  - Integrated with Parks and Recreation Master Plan
  - Connectivity with Sidewalks and Bicycle Plans
- **▶** Funding and Development Strategy
  - Cost Estimates
  - Prioritization Mechanism
- **▶** Reporting and Accountability Mechanism



#### Implementation – Organizational Changes



- **▶** Executive Implementation Group: PARD-PWD-ATD
- ➡ Conversion of Bicycle & Pedestrian Programs Office and Child Safety Program to Neighborhood Connectivity Division in PWD
  - Ownership of Bicycle, Sidewalk, and Trails Master Plans
  - "Open-Platform" model supports all three Departments...
  - Administrative control of Urban Trails Working Group





#### Implementation – Process Changes



- Neighborhood Connectivity Division supports multiple agencies.
- **▶** Integrated Planning/Decentralized Execution
  - Individual Departments budget for their responsibilities
- → Incorporate trails planning into the Development Review process.
- **▶** Distinguish among types of trails and assign responsibility/accountability.

Type of Trail	"Owner"	Responsibilities
Nature/Recreation	PARD	Planning, Engineering*, Construction, Maintenance
Urban/Commuter	ATD PWD	Planning, Engineering*, Construction and Maintenance

<sup>\*</sup>PWD provides project management for collaborative projects



#### Advantages



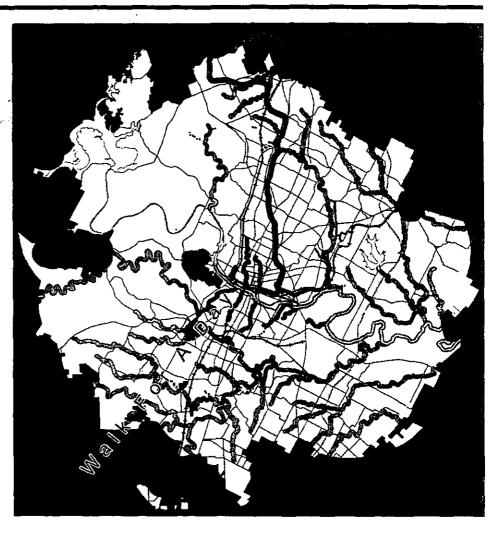
- Unified vision for Urban Trails program
  - Cross-departmental
  - **▶** Integration into development review process
- **⇒** Executive level commitment
- **▶** Collaboration across multiple programs to promote trails implementation
- **→** Clear delineation of responsibilities among Departments
- ⇒ Single point of contact for management/administration
  - Integration with bicycle and sidewalk plans
  - Efficient use of resources
  - Comprehensive approach to funding: CIP, O&M, Grants, Transportation Funds, Other Sources

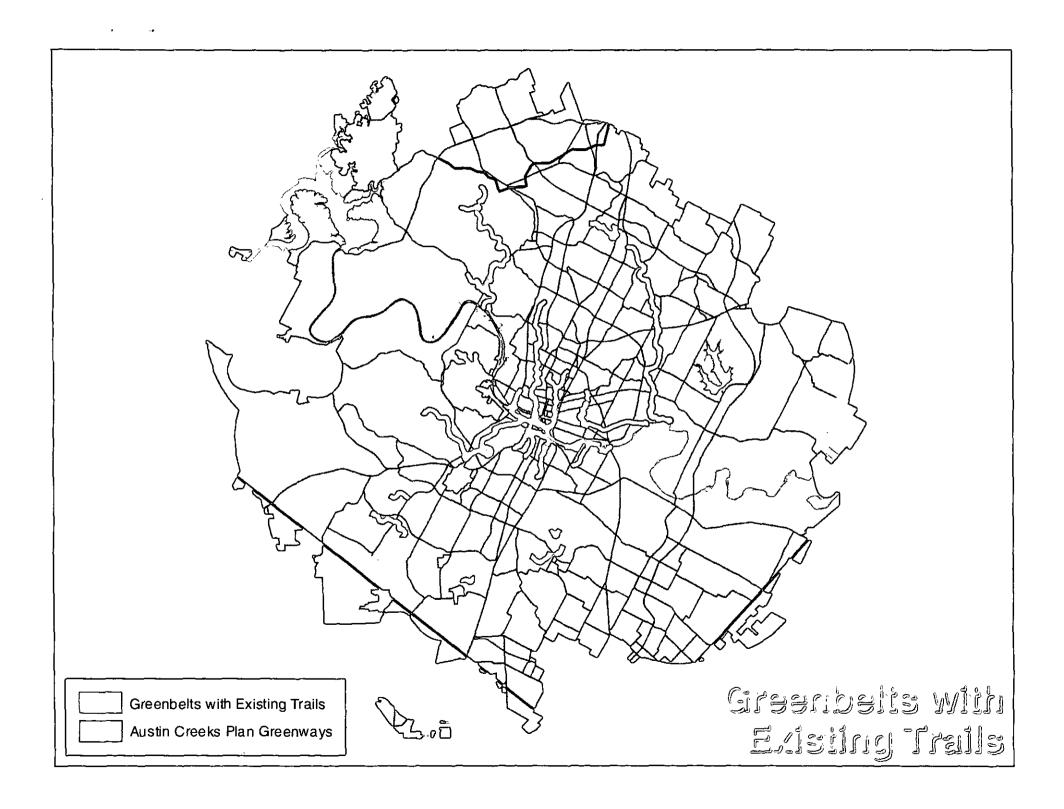


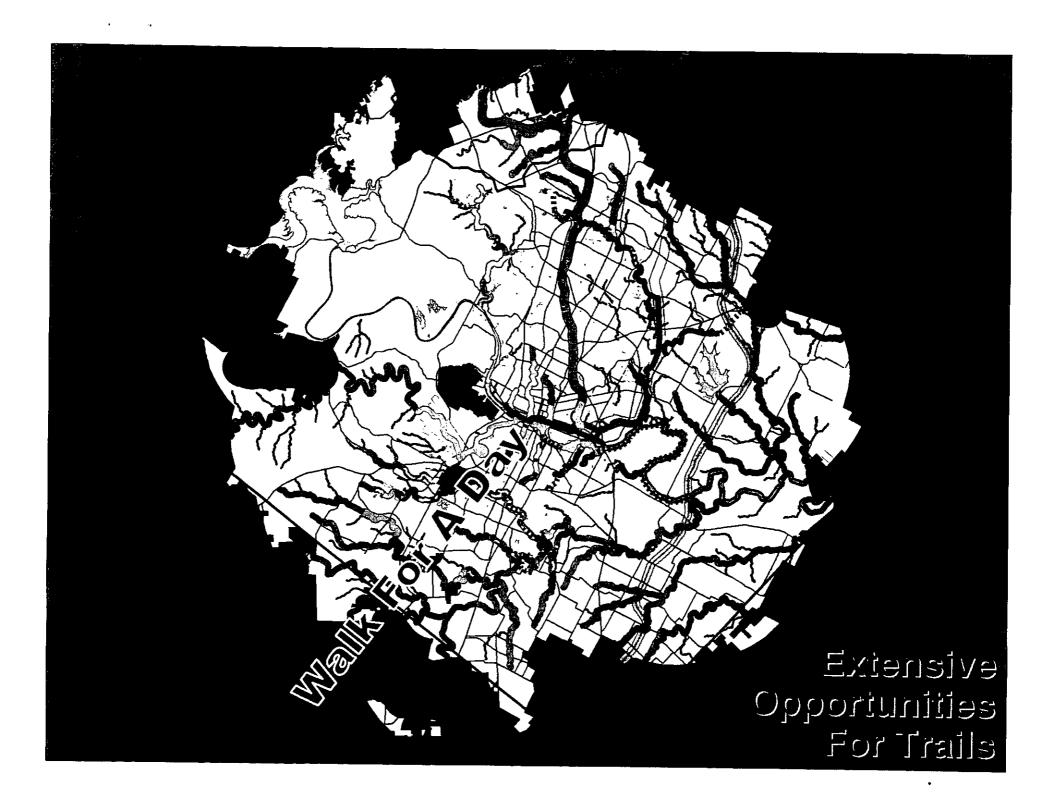
#### Interactive Map



- WPDRD has ownership of the database and map
- Trails Navigator to be integrated with sidewalk and bicycle versions









## Working Group Accomplishments



- ➡ Heightened awareness among City Departments and partner agencies.
- **▶** Identified process and organizational changes.
- **→** Cross-referenced Trails, Sidewalks, and Bicycle Plans.
- **▶** Coordinated regional trails planning efforts.
- **▶** Created map and geospatial database integrated among bicycle, sidewalk, and parks master plans.
- **▶** Researched local and national jurisdictions with relation to best practices in trails planning and network integration.



#### Report back to Council



# **▶** Resolution 20080424-64 required:

- ✓ PARD, PWD, and ATD collaborate to adopt a comprehensive and unified interdepartmental vision and coordinated plan.
- ✓ Direct other City departments with related assets and management responsibilities to participate and lend necessary resources to the creation of the coordinated plan.
- ✓ Develop implementation strategies including, but not limited to:
  - ✓ Interdepartmental consultation and coordination
  - ✓ Development of a map to guide implementation of the coordinate plan.
  - ✓ Identify any additional City departmental plans or processes into which the Trails Plan should be integrated
  - ✓ Identify any required organizational and process changes
- ✓ Provide a report to the Council on completion of these tasks prior to presentation of the Bicycle Master and PARD Long Range Plan update.

#### Next Steps



- ▶ Incorporate trails planning, construction, and maintenance into 2010 budget and work plans.
- **▶** Initiate comprehensive master planning effort.
- **⇒** Seek alternative funding sources:
  - Operating funds
  - Bond funds
  - Federal programs (Potential Stimulus Funding)
  - Transportation programs
  - Partnerships
- **▶** Provide status update to Land Use and Transportation Subcommittee in November.



#### Questions



# Sara Hensley, Director Parks and Recreation Department City of Austin

Howard Lazarus, Director
Public Works Department
City of Austin

Robert Spillar, Director
Austin Transportation Department
City of Austin