Late Backup RDINANCE NO.

AN ORDINANCE REZONING AND CHANGING THE ZONING MAP TO ADD A NEIGHBORHOOD PLAN COMBINING DISTRICT TO THE BASE ZONING DISTRICTS ON APPROXIMATELY 669 ACRES OF LAND GENERALLY KNOWN AS THE GEORGIAN ACRES NEIGHBORHOOD PLAN AREA AND TO CHANGE THE BASE ZONING DISTRICTS ON 43 TRACTS OF LAND.

BE IT ORDAINED BY THE CITY COUNCIL OF THE CITY OF AUSTIN:

PART 1. The zoning map established by Section 25-2-191 of the City Code is amended to add a neighborhood plan (NP) combining district to each base zoning district within the property, and to change the base zoning districts on 43 tracts of land within the property (the "Property") described in Zoning Case No. C14-2010-0049, on file at the Planning and Development Review Department, as follows:

Approximately 669 acres of land in the City of Austin, Travis County, Texas, more particularly described and identified in the attached Exhibit "A" (the Tract Map);

generally known as the Georgian Acres neighborhood plan combining district, locally known as the area bounded by Rundberg Lane on the north, IH-35 on the east, U.S. Highway 183 on the south and North Lamar Boulevard on the west, in the City of Austin, Travis County, Texas, and identified in the map attached as Exhibit "B" (the Zoning Map).

Except as otherwise specifically provided in this ordinance, the existing base zoning districts and conditions remain in effect.

PART 2. The base zoning districts for the 43 tracts of land are changed from interimfamily residence (I-SF-3) district, family residence (SF-3) district, multifamily residence low density (MF-2) district, multifamily residence medium density (MF-3) district, neighborhood office (NO) district, limited office (LO) district, limited office-conditional overlay (LO-CO) combining district, limited office-mixed use-conditional overlay (LO-MU-CO) combining district, general office (GO) district, general office-conditional overlay (GO-CO) combining district, neighborhood commercial (LR) district, community commercial (GR) district, general commercial services (CS) district, general commercial services-conditional overlay (CS-CO) combining district, commercial-liquor sales (CS-1) district, and limited industrial service (LI) district, to family residence-neighborhood plan (SF-3-NP) combining district, townhouse and condominium residence-neighborhood plan

Page 1 of 10

COA Law Department

Draft: 6/15/2010

l

(SF-6-NP) combining district, multifamily residence medium density-neighborhood plan (MF-3-NP) combining district, multifamily residence medium density-conditional overlayneighborhood plan (MF-3-CO-NP) combining district, multifamily residence moderate high density-conditional overlay-neighborhood plan (MF-4-CO-NP) combining district, neighborhood office-mixed use-neighborhood plan (NO-MU-NP) combining district, limited office-mixed use-neighborhood plan (LO-MU-NP) combining district, general office office-vertical mixed use building-neighborhood plan (GO-V-NP) combining district, neighborhood commercial-neighborhood plan (LR-NP) combining district, neighborhood commercial-mixed use-neighborhood plan (LR-MU-NP) combining district, neighborhood commercial-mixed use-vertical mixed use building-neighborhood plan (LR-MU-V-NP) combining district, community commercial-conditional overlay-neighborhood plan (GR-CO-NP) combining district, community commercial-mixed use- vertical mixed use building-conditional overlay-neighborhood plan (GR-MU-V-CO-NP) combining district, community commercial-vertical mixed use building-conditional overlayneighborhood plan (GR-V-CO-NP) combining district, general commercial servicesneighborhood plan (CS-NP) combining district, general commercial services-vertical mixed use building-neighborhood plan (CS-V-NP) combining district, general commercial services-conditional overlay-neighborhood plan (CS-CO-NP) combining district, general commercial services-vertical mixed use building-conditional overlay-neighborhood plan (CS-V-CO-NP) combining district, general commercial services-mixed use-vertical mixed use building-conditional overlay-neighborhood plan (CS-MU-V-CO-NP) combining district, commercial-liquor sales-vertical mixed use building-conditional overlayneighborhood plan (CS-1-V-CO-NP) combining district, and, commercial-liquor salesmixed use-vertical mixed use building-conditional overlay-neighborhood plan (CS-1-MU-V-CO-NP) combining district, as more particularly described and identified in the chart below:

Tract #	TCAD Property ID	COA Address or Legal Description	From	То
•	246681	9325 N LAMAR BLVD		
	246676 (portion)	9315 N LAMAR BLVD	CS	CS-V-CO-NP
		9311.5 N LAMAR BLVD		
		9313 N LAMAR BLVD		
		9311 N LAMAR BLVD		
101		9307.5 N LAMAR BLVD		
		9309 N LAMAR BLVD		
		9307 N LAMAR BLVD		
	246675	9209 N LAMAR BLVD	7	
	246674	9207 N LAMAR BLVD		
	246674	700.5 COOPER DR]	

5

6

8

9

10

11

12

13

14

15

16

17

18

19

20

21

22

23

24

25

Tract#	TCAD Property ID	COA Address or Legal Description	From	To
102	243096	8929 N LAMAR BLVD	GR	GR-V-CO-NP
	243027	8911 N LAMAR BLVD		
	243029 (portion)	8905 N LAMAR BLVD		
	243028 (portion)	8833 N LAMAR BLVD		
	243028 (portion)	8901 N LAMAR BLVD		
	243030	707 CARPENTER AVE		
	243031	611 CARPENTER AVE		
		8831 N LAMAR BLVD		
103		8829 N LAMAR BLVD	CS	CS-V-CO-NP
		8807 N LAMAR BLVD		
	241794 (portion)	8825 N LAMAR BLVD		
	241774 (portion)	8823 N LAMAR BLVD		
		8821 N LAMAR BLVD		
		8817 N LAMAR BLVD		
		8817.5 N LAMAR BLVD		
	243017 (portion)	8827 N LAMAR BLVD		
	241704 (nortion)	8807 N LAMAR BLVD		CD MILV CO
104	241794 (portion)	8803 N LAMAR BLVD	GR	GR-MU-V-CO- NP
	241792 (portion)	608 DEEN AVE		
105	241792 (portion)	710 DEEN AVE	LR	LR-MU-NP
106	241784	606 DEEN AVE	SF-3	NO-MU-NP
100	241794 (portion)	8807 N LAMAR BLVD	NO	NO-MO-NP
	241805	8745 N LAMAR BLVD		
	241804	8741 N LAMAR BLVD	i	
	241803	8735 N LAMAR BLVD		
	241802	8729 N LAMAR BLVD]	CS-V-CO-NP
107	241801	8723 N LAMAR BLVD	CS	
	241800	8715 N LAMAR BLVD		
	241799	8711 N LAMAR BLVD		
	241798	8703 N LAMAR BLVD		
		8701 N LAMAR BLVD		
108	241806	607 DEEN AVE A	GR	GR-V-CO-NP
109	241807	605 DEEN AVE	GO	GO-V-NP
		8631 N LAMAR BLVD	CG	CS-V-CO-NP
İ	241823	8613 N LAMAR BLVD		
110		8617 N LAMAR BLVD		
110	241821	8607 N LAMAR BLVD	CS	
	241820	8605 N LAMAR BLVD		
	241818 (portion)	706 BEAVER ST		
111		8603.5 N LAMAR BLVD	CC 1	CC 1 V CO ND
111	241819	8603 N LAMAR BLVD	CS-1	CS-1-V-CO-NP
112	241022	8543 N LAMAR BLVD	CS	CS-V-CO-NP
	241832	8545 N LAMAR BLVD		
<u> </u>	241827	701 BEAVER ST		

8 (portion) 40462 40463 40464 5 (portion) 40466 40449 5 (portion) 40447	8513 N LAMAR BLVD 8501 N LAMAR BLVD 8419 N LAMAR BLVD 8525 N LAMAR BLVD 8415 N LAMAR BLVD 8409 N LAMAR BLVD 8407.5 N LAMAR BLVD 8407 N LAMAR BLVD LOT 4 C B P COMMERCIAL SUBD 8405 N LAMAR BLVD 8321 N LAMAR BLVD LOT 4 C B P COMMERCIAL SUBD LOT 5 C B P COMMERCIAL SUBD LOT 5 C B P COMMERCIAL SUBD 8313 N LAMAR BLVD 8319 N LAMAR BLVD 8325 N LAMAR BLVD 8327 N LAMAR BLVD	MF-2 MF-2	SF-3-NP SF-3-NP
40462 40463 40464 5 (portion) 40466 40449 5 (portion) 40440	8419 N LAMAR BLVD 8525 N LAMAR BLVD 8415 N LAMAR BLVD 8409 N LAMAR BLVD 8407.5 N LAMAR BLVD 8407 N LAMAR BLVD LOT 4 C B P COMMERCIAL SUBD 8405 N LAMAR BLVD 8321 N LAMAR BLVD LOT 4 C B P COMMERCIAL SUBD LOT 5 C B P COMMERCIAL SUBD LOT 5 C B P COMMERCIAL SUBD 8313 N LAMAR BLVD 8319 N LAMAR BLVD 8319 N LAMAR BLVD 8305 N LAMAR BLVD		
40462 40463 40464 5 (portion) 40466 40449 5 (portion) 40440	8525 N LAMAR BLVD 8415 N LAMAR BLVD 8409 N LAMAR BLVD 8407.5 N LAMAR BLVD 8407 N LAMAR BLVD LOT 4 C B P COMMERCIAL SUBD 8405 N LAMAR BLVD 8321 N LAMAR BLVD LOT 4 C B P COMMERCIAL SUBD LOT 5 C B P COMMERCIAL SUBD LOT 5 C B P COMMERCIAL SUBD 8313 N LAMAR BLVD 8319 N LAMAR BLVD 8315 N LAMAR BLVD 8305 N LAMAR BLVD		
40463 40464 5 (portion) 40466 40449 5 (portion) 40440	8415 N LAMAR BLVD 8409 N LAMAR BLVD 8407.5 N LAMAR BLVD 8407 N LAMAR BLVD LOT 4 C B P COMMERCIAL SUBD 8405 N LAMAR BLVD 8321 N LAMAR BLVD LOT 4 C B P COMMERCIAL SUBD LOT 5 C B P COMMERCIAL SUBD 8313 N LAMAR BLVD 8319 N LAMAR BLVD 8315 N LAMAR BLVD 8305 N LAMAR BLVD		
40463 40464 5 (portion) 40466 40449 5 (portion) 40440	8409 N LAMAR BLVD 8407.5 N LAMAR BLVD 8407 N LAMAR BLVD LOT 4 C B P COMMERCIAL SUBD 8405 N LAMAR BLVD 8321 N LAMAR BLVD LOT 4 C B P COMMERCIAL SUBD LOT 5 C B P COMMERCIAL SUBD 8313 N LAMAR BLVD 8319 N LAMAR BLVD 8319 N LAMAR BLVD 8305 N LAMAR BLVD		
40464 5 (portion) 40466 40449 5 (portion) 40440	8409 N LAMAR BLVD 8407.5 N LAMAR BLVD 8407 N LAMAR BLVD LOT 4 C B P COMMERCIAL SUBD 8405 N LAMAR BLVD 8321 N LAMAR BLVD LOT 4 C B P COMMERCIAL SUBD LOT 5 C B P COMMERCIAL SUBD 8313 N LAMAR BLVD 8319 N LAMAR BLVD 8319 N LAMAR BLVD 8305 N LAMAR BLVD		
5 (portion) 40466 40449 5 (portion) 40440	8407 N LAMAR BLVD LOT 4 C B P COMMERCIAL SUBD 8405 N LAMAR BLVD 8321 N LAMAR BLVD LOT 4 C B P COMMERCIAL SUBD LOT 5 C B P COMMERCIAL SUBD 8313 N LAMAR BLVD 8319 N LAMAR BLVD 8235 N LAMAR BLVD 8305 N LAMAR BLVD		
5 (portion) 40466 40449 5 (portion) 40440	LOT 4 C B P COMMERCIAL SUBD 8405 N LAMAR BLVD 8321 N LAMAR BLVD LOT 4 C B P COMMERCIAL SUBD LOT 5 C B P COMMERCIAL SUBD 8313 N LAMAR BLVD 8319 N LAMAR BLVD 8235 N LAMAR BLVD 8305 N LAMAR BLVD		
40466 40449 5 (portion) 40440	SUBD 8405 N LAMAR BLVD 8321 N LAMAR BLVD LOT 4 C B P COMMERCIAL SUBD LOT 5 C B P COMMERCIAL SUBD 8313 N LAMAR BLVD 8319 N LAMAR BLVD 8235 N LAMAR BLVD 8305 N LAMAR BLVD		
10449 5 (portion) 10440 10447	8405 N LAMAR BLVD 8321 N LAMAR BLVD LOT 4 C B P COMMERCIAL SUBD LOT 5 C B P COMMERCIAL SUBD 8313 N LAMAR BLVD 8319 N LAMAR BLVD 8235 N LAMAR BLVD 8305 N LAMAR BLVD		
10449 5 (portion) 10440 10447	8321 N LAMAR BLVD LOT 4 C B P COMMERCIAL SUBD LOT 5 C B P COMMERCIAL SUBD 8313 N LAMAR BLVD 8319 N LAMAR BLVD 8235 N LAMAR BLVD 8305 N LAMAR BLVD		
5 (portion) 40440 40447	LOT 4 C B P COMMERCIAL SUBD LOT 5 C B P COMMERCIAL SUBD 8313 N LAMAR BLVD 8319 N LAMAR BLVD 8235 N LAMAR BLVD 8305 N LAMAR BLVD		
10440	SUBD LOT 5 C B P COMMERCIAL SUBD 8313 N LAMAR BLVD 8319 N LAMAR BLVD 8235 N LAMAR BLVD 8305 N LAMAR BLVD		
10447	LOT 5 C B P COMMERCIAL SUBD 8313 N LAMAR BLVD 8319 N LAMAR BLVD 8235 N LAMAR BLVD 8305 N LAMAR BLVD	MF-2	SF-3-NP
	8313 N LAMAR BLVD 8319 N LAMAR BLVD 8235 N LAMAR BLVD 8305 N LAMAR BLVD		
	8319 N LAMAR BLVD 8235 N LAMAR BLVD 8305 N LAMAR BLVD		
	8235 N LAMAR BLVD 8305 N LAMAR BLVD		
6 (portion)	8305 N LAMAR BLVD		ł
6 (portion)	——————————————————————————————————————		
4000000			
	404.5 W POWELL LN	CS	CS-V-NP
237937	404 W POWELL LN		
7936	214 W POWELL LN		
7935	208 W POWELL LN		
727383 (portion)	202 W POWELL LN		
	204 W POWELL LN		
	204.5 W POWELL LN		
	8231 N LAMAR BLVD		
240461 (portion)	8233 N LAMAR BLVD	LI	CS-NP
	8201 N LAMAR BLVD		
0451	606 W POWELL LN		CS-NP
(portion)	8071 N LAMAR BLVD	CS-1	CS-1-MU-V- CO-NP
9652	719 W POWELL LN	CS	CS-MU-V-CO-
9653	8133 N LAMAR BLVD		NP
		LI	
		CS	-
	- · · · · · · · · · · · · · · · · · · ·	0 5	
799n l			
			1
7989	611 W POWEIT IN		
7989 7988			4
(9654 7967 7968 5966 7990	9654 8145 N LAMAR BLVD 7967 715 W POWELL LN 7968 711 W POWELL LN 6966 619 W POWELL LN 7990 617 W POWELL LN 7989 615 W POWELL LN	9654 8145 N LAMAR BLVD 7967 715 W POWELL LN 7968 711 W POWELL LN 6966 619 W POWELL LN 7990 617 W POWELL LN 7989 615 W POWELL LN

Tract #	TCAD Property ID	COA Address or Legal Description	From	То
	239646	8079 N LAMAR BLVD		
	239650 (portion)	8071 N LAMAR BLVD		}
		8071 N LAMAR BLVD	GR; CS	
		618.5 W ANDERSON LN WB		
	239649	NE TRI OF LOT 2 * LESS W		
		17.13 AV SANTA MARIA		
		VILLAGE		
	237954	8080 PURNELL DR		
	236507	400 W ANDERSON LN WB	_	
	237965	214 W WONSLEY DR	cs	
	237964	210 W WONSLEY DR		
	237963	206 W WONSLEY DR		1
	237962	204 W WONSLEY DR		1
	237982	202 W WONSLEY DR	_	
	237981	200 W WONSLEY DR	_}	
		200.5 W WONSLEY DR		
120	237953	501 W POWELL LN	CS	CS-V-NP
	237949	102 W POWELL LN		
	237948	8212 GEORGIAN DR		
	237947	8216 GEORGIAN DR		
121	237946	8222 GEORGIAN DR	GR	LR-NP
121	237945	8226 GEORGIAN DR		
	237944	8230 GEORGIAN DR		
		8238 GEORGIAN DR		
		8240 GEORGIAN DR		
	238191	408 E WONSLEY DR		
	238195	93.83X100FT ABS 789 SUR 57 WALLACE J P		
122	238190	410 E WONSLEY DR	MF-3	LO-MU-NP
-	238197	501 E POWELL LN	-	
		500 E WONSLEY DR		
1	238189	508 E WONSLEY DR		
7	238188	502 E WONSLEY DR		
[238196	501 E POWELL LN	SF-3	
	238192	503 E POWELL LN	1	1
123	238193	601 E POWELL LN		LR-MU-NP
	238187	504 E WONSLEY DR	1	
	238186	602 E WONSLEY DR	MF-3	
<u> </u> -	238185	700.5 E WONSLEY DR		
124	238199	704 E WONSLEY DR	CS	CS-CO-NP
-		8100 N IH 35 SVRD SB	CS; I-SF-3	2.2011
+	238198	8112.5 N IH 35 SVRD SB		
1		8114.5 N IH 35 SVRD SB	CS	
<u> </u> -		8120 N IH 35 SVRD SB		
	238200	8122.5 N IH 35 SVRD SB	CS [

Tract #	TCAD Property ID	COA Address or Legal Description	From	То	
		8128.5 N IH 35 SVRD SB	CS-1		
	229202	707.5 E POWELL LN	J C3-1		
	238203	8128 N IH 35 SVRD SB	CS	7	
		8142 N IH 35 SVRD SB			
125A	238213	500 E POWELL LN	CS-CO	CS-CO-NP	
	238212	600 E POWELL LN			
		700 E POWELL LN	7	CS-CO-NP	
	238211	8214 N IH 35 SVRD SB			
125B	Į.	8210 N IH 35 SVRD SB	CS		
	238210	8200 N IH 35 SVRD SB	7		
	238208	8222.5 N IH 35 SVRD SB	7	ļ	
	238208	8230 N IH 35 SVRD SB	7		
126	238214	8302 N IH 35 SVRD SB	CS	MF-3-CO-NP	
107	238204	505 OERTLI LN	GE 3	 	
127	238207	511 OERTLI LN	SF-3	SF-6-NP	
128A	239690	8312 N IH 35 SVRD SB	GR	CS-CO-NP	
128B	568102	8408 N IH 35 SVRD SB	CS-CO	CS-CO-NP	
128C	568101	8416 N IH 35 SVRD SB	CS	CS-CO-NP	
	239677	600 BARWOOD PK	LO	MF-3-NP	
129		601 BARWOOD PK			
		604.5 BARWOOD PK			
	426174	606 BARWOOD PK		CS-CO-NP	
		700.5 BARWOOD PK	1		
130	426173	8500 N IH 35 SVRD SB	CS		
		8502.5 N IH 35 SVRD SB			
	426172	8610 N IH 35 SVRD SB]		
·		8618 N IH 35 SVRD SB	CS M	MF-4-CO-NP	
	239687	8630 N IH 35 SVRD SB			
131		8720.5 N IH 35 SVRD SB			
		8820 N IH 35 SVRD SB			
•		8800 N IH 35 SVRD SB			
	242067	9000 N IH 35 SVRD SB	SF-3		
		9010 N IH 35 SVRD SB		Ī	
	242066	9014 N IH 35 SVRD SB	CS	CS-CO-NP	
122		9038 N IH 35 SVRD SB			
132	242065	9034 N IH 35 SVRD SB			
	243377	9038 N IH 35 SVRD SB			
Ţ	243378 (portion)	9106 CAPITOL DR			
	243376	9120 N IH 35 SVRD SB			
122	243378 (portion)	9106 CAPITOL DR	CD	CD CO MD	
133	243375	601 MIDDLE LN	GR	GR-CO-NP	
	243358	602 MIDDLE LN		· · · · · · · · · · · · · · · · · · ·	
134	243361	604 MIDDLE LN	LR	SF-3-NP	
	243360	606 MIDDLE LN			

19

Tract #	TCAD Property ID	COA Address or Legal Description	From	То
135A		700 MIDDLE LN		GR-CO-NP
	243345	9200 N IH 35 SVRD SB	GR	
		9204 N IH 35 SVRD SB		
135B	243367	9220 N IH 35 SVRD SB	CD	GR-CO-NP
		9304.5 N IH 35 SVRD SB	GR	
135C	243344	9318 N IH 35 SVRD SB	GR	GR-CO-NP
135D -	243357	505 E RUNDBERG LN	GR	CD CO MD
1330	243356	503 E RUNDBERG LN	LO	GR-CO-NP
-	243343	411 E RUNDBERG LN	LO	
	243342	409 E RUNDBERG LN	SF-3	
	243366	407 E RUNDBERG LN		
	243365	405 E RUNDBERG LN		LR-MU-V-NP
136	243364	403 E RUNDBERG LN	GO-CO	
130	243363	401 E RUNDBERG LN		
	243341	311 E RUNDBERG LN	LO	
Ĺ		313 E RUNDBERG LN		
	244948	305 E RUNDBERG LN	SF-3	
	244947	301 E RUNDBERG LN	7 31-3	
	244932	205 E RUNDBERG LN	LO-CO	
		9306.5 NORTH DR		
137	244931	201 E RUNDBERG LN	LO	LR-MU-V-NP
	244930	105 E RUNDBERG LN	LOMUCO	
	244929	101 E RUNDBERG LN	LO-MU-CO	

PART 3. The following applies to a single-family residential use, a duplex residential use, or a two-family residential use within the boundaries of the NP:

- A. Impervious cover and parking placement restrictions apply as set forth in Section 25-2-1603 of the Code.
- B. Garage placement restrictions apply as set forth in Section 25-2-1604 of the Code.
- C. Front porch setback applies as set forth in Section 25-2-1602.

- **PART 4.** The Property within the boundaries of the conditional overlay combining district established by this ordinance is subject to the following conditions:
 - A. The following uses are conditional uses of Tracts 101, 102 104, 107, 108, 110 112, 118, and 119:

Automotive washing (of any type)
Automotive sales
Drive-in service as an accessory
use to a commercial use

Automotive repair services Hotel-motel

- B. A hotel-motel use is a conditional use of Tracts 124, 125B, 126, 128A, 128B, 128C, 130, 132, 133, and 135A 135D.
- C. The following applies to Tract 125A.
 - 1. A site plan or building permit for the Property may not be approved, released, or issued, if the completed development or uses of the Property, considered cumulatively with all existing or previously authorized development and uses, generate traffic that exceeds 675 trips per day.
 - 2. The maximum height for a building or structure is 40 feet from ground level.
 - 3. A privacy fence shall be provided and maintained along the west and north property lines.
 - 4. A 50-foot wide undisturbed buffer shall be provided along the north property line.
 - 5. A 25-foot wide undisturbed buffer shall be provided on the west property lines.
 - 6. Improvements permitted within the buffers zone are limited to drainage, underground utility improvements or those improvements that may be otherwise required by the City of Austin or specifically authorized in this ordinance.

7. The following uses are conditional uses:

Hotel-motel
Theater

Convenience storage

Plant nursery

Construction sales & services

8. The following uses are prohibited uses:

Maintenance & service facilities

Automotive rentals

Automotive sales

Campground

Commercial off-street parking

Equipment sales

Funeral services

General retail sales (general)

Indoor sports and recreation

Laundry services

Monument retail sales

Outdoor entertainment

Pawn shop services

Restaurant (limited)

Service station

Veterinary services

Equipment repair services

Exterminating services

Public secondary educational facilities

Agricultural sales & services Automotive repair services

Automotive washing (of any type)

Commercial blood plasma center

Drop-off recycling collection

facility

General retail sales (convenience)

Indoor entertainment

Kennels

Hospital services

Off-site accessory parking

Outdoor sports and recreation

Restaurant (general)

Transportation terminal

Vehicle storage

Private secondary educational

facilities

Community recreation (private)

Community recreation (public)

D. The following applies to Tract 128B.

A site plan or building permit for the Property may not be approved, released, or issued, if the completed development or uses of the Property, considered cumulatively with all existing or previously authorized development and uses, generate traffic that exceeds 2,000 trips per day.

11

13

14

15

16

17

18

19 20

21

22

23

24

25

26

27

28

29 30

31

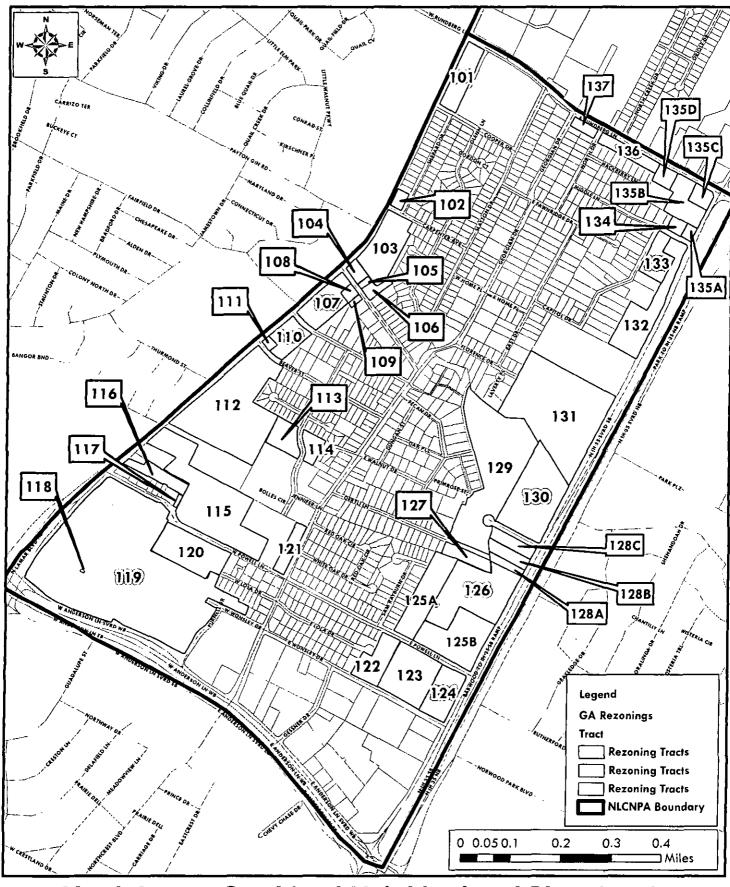
32

33

34

35

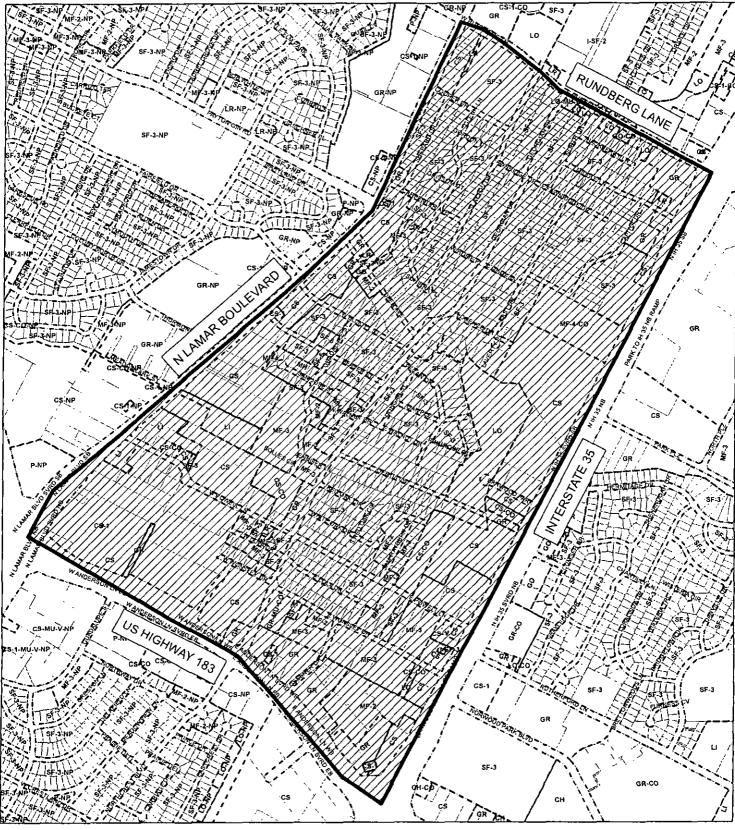
The following applies to Tract	131.
maintenance of a six-foot privaleng the western portion of t	ire property shall require construction and vacy fence and a vegetative buffer 50 feet wide the property sufficient to insure privacy between e-family development adjacent to the tract.
<u>=</u>	ted under this ordinance, the Property may be the regulations established for the respective base as of the City Code.
This ordinance takes effect on _	, 2010.
AND APPROVED	
. 2010	§ § §
	Lee Leffingwell Mayor
ED:	ATTEST:
Karen M. Kennard Acting City Attorney	Shirley A. Gentry City Clerk
	Redevelopment of the ent maintenance of a six-foot pri along the western portion of the tract and the existing single otherwise specifically restrict and used in accordance with the tract applicable requirement. This ordinance takes effect on



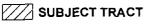


North Lamar Combined Neighborhood Planning Area Georgian Acres Neighborhood Plan Combining District Zoning Case # C14-2010-0049

EXHIBIT B









PENDING CASE

ZONING

ZONING CASE#: C14-2010-0049

GEORGIAN ACRES NEIGHBORHOOL ADDRESS:

PLANNING AREA

SUBJECT AREA: 669.83 ACRES L28-30 & K29 GRID:

MANAGER: **JACOB BROWNING**

This map has been produced by the Communications Technology Management Dept. on behalf of the Planning Development Review Dept. for the sole purpose of geographic reference. No warranty is made by the City of Austin regarding specific accuracy or completeness.

