ZONING CHANGE REVIEW SHEET

CASE: C14-2010-0131 - Roy G. Guerrero Colorado River Park

P.C. DATE: December 14, 2010

ADDRESS: 700 Grove Boulevard

OWNER/APPLICANT: City of Austin Parks and Recreation Department (Gregory Montes)

AGENT: City of Austin Planning and Development Review Department (Stephen Rye)

ZONING FROM: RR-CO-NP, GO-MU-CO-NP <u>TO</u>: P-NP

AREA: 28.116 acres (1,224,732 ft²)

<u>SUMMARY STAFF RECOMMENDATION</u>: Staff recommends approval of P-NP (Public-Neighborhood Plan) district zoning.

DEPARTMENT COMMENTS: This 28.116 acre property was purchased by the City of Austin with general obligation bond money approved by voters in 2006 for constructing, renovating, improving and equipping public parks, recreation centers, natural areas, and other related facilities. The Parks and Recreation Department seeks to rezone the property in order to be able to make recreational facility improvements on the site. Staff supports the request for rezoning and recommends approval of P-NP zoning that will allow PARD to plan and complete improvements on the park property.

NEIGHBORHOOD PLANNING STAFF RECOMMENDATION: Staff recommends approval of a neighborhood plan amendment to the Civic Land use category designation of the Future Land Use Map of the East Riverside/Oltorf Combined Neighborhood Plan on this property. The East Riverside/Oltorf Planning Contact team also recommends approval of the neighborhood plan amendment request.

EXISTING ZONING AND LAND USES:

	ZONING	LAND USES
Site	RR-CO-NP, GO-MU-CO-NP	Undeveloped
North	P-NP	Sports Complex/Undeveloped
South	GO	Community College
East	P-NP/ SF-3-NP	Undeveloped/Single Family
West	LO-MU/GO-MU	Undeveloped

NEIGHBORHOOD PLAN: East Riverside/Oltorf Combined Neighborhood Plan

TIA: Waived

WATERSHED: Country Club East

DESIRED DEVELOPMENT ZONE: Yes

CAPITOL VIEW CORRIDOR: No

HILL COUNTRY ROADWAY: No

NEIGHBORHOOD ORGANIZATIONS:

PODER El Concilio Coalition of Mexican American Neighborhood Associations Montopolis Neighborhood Association Montopolis Area Neighborhood Alliance River Bluff Neighborhood Association East Riverside/Oltorf Neighborhood Association Crossing Garden Homeowners Association Austin Neighborhoods Council Southeast Coalition

CASE HISTORIES

NUMBER	REQUEST	COMMISSION	COUNCIL
C14-00-2047	From SF-3 to GO- CO and RR-CO	Approved staff recommendation of MF-1 and RR for floodplains (5- 2, RV/RC-NAY)	Approved GO-CO (TR 1 & 2); and RR for floodplain with conditions 1ST RDG (6- 0,); approved GO-CO (7-0); 2ND/3RD RDGS
C14-05-0113.05 (Pleasant Valley Neighborhood Plan)	From GO-CO and RR-CO to GO- MU-CO and RR- CO	Approved GO-MU-CO for tract 1 and 2 and RR for floodplain; with conditions	Approved GO-CO for tract 1 and 2 and RR for floodplain; with conditions (6-0,); Approved GO- MU-CO (6-0); 2ND/3RD RDGS

BASIS FOR RECOMMENDATION

1. Zoning should allow for reasonable use of the property.

The recommended zoning will for improvement of the property for recreational purposes by the City of Austin Parks and Recreation Department.

2. Zoning should promote the goal of environmental protection.

The recommended zoning will promote a preserve the existing undeveloped character of the property and further environmental protection as its use as a recreational area.

EXISTING CONDITIONS

Environmental

1. The site is not located over the Edwards Aquifer Recharge Zone. The site is in the Desired Development Zone. The site is in the Country Club East Watershed of the Colorado River Basin, which is classified as a Suburban Watershed by Chapter 25-8 of the City's Land Development Code. Under current watershed regulations, development or redevelopment on this site will be subject to the following impervious cover limits:

Development Classification	% of Net Site Area	% with Transfers
Single-Family	50%	60%
(minimum lot size 5750 sq. ft.)		
Other Single-Family or Duplex	55%	60%
Multifamily	60%	70%
Commercial	80%	90%

- 2. According to flood plain maps, there is a floodplain within the project boundary. Based upon the close proximity of flood plain, offsite drainage should be calculated to determine the exact location of the boundaries. No development is permitted in the Critical Water Quality Zone, while impervious cover is limited to 30% in the Water Quality Transition Zone.
- 3. Standard landscaping and tree protection will be required in accordance with LDC 25-2 and 25-8 for all development and/or redevelopment.
- 4. Numerous trees will likely be impacted with a proposed development associated with this rezoning case. Please be aware that an approved rezoning status does not eliminate a proposed development's requirements to meet the intent of the tree ordinances. If further explanation or specificity is needed, please contact the City Arborist at 974-1876. At this time, site specific information is unavailable regarding other vegetation, areas of steep slope, or other environmental features such as bluffs, springs, canyon rimrock, caves, sinkholes, and wetlands.
- 5. Under current watershed regulations, development or redevelopment on this site will be subject to the following water quality control requirements:
 - Structural controls: Sedimentation and filtration basins with increased capture volume and 2 year detention.
- 6. At this time, no information has been provided as to whether this property has any pre-existing approvals that preempt current water quality or Code requirements.

Water and Wastewater

If the landowner intends to serve the site with City of Austin water and wastewater utilities, the landowner, at own expense will be responsible for providing the water and wastewater utility improvements, offsite main extensions, system upgrades, utility relocations and or abandonments required. The water and wastewater plan must be in accordance with the City of Austin utility design

criteria. The water and wastewater utility plan must be reviewed and approved by the Austin Water Utility. All water and wastewater construction must be inspected by the City of Austin. The landowner must pay the City inspection fee with the utility construction. The landowner must pay the tap and impact fee once the landowner makes an application for a City of Austin water and wastewater utility tap permit.

Transportation:

No additional right-of-way is needed at this time.

Existing Street Characteristics:

	Name	ROW	Pavement	Classification	Sidewalks	Bike Route	Capital Metro
L	Grove Blvd	90'	varies	Arterial	Yes	No	Yes

Site Plan:

This site is within the Controlled Compatible Land Use Area of Austin-Bergstrom International Airport, but outside the Airport Overlay Zones. Development on this property is limited by Chapter 25-13 of the Austin City Code. Airport hazards as defined in Federal Aviation Regulations Part 77, as adopted by the City in Sections 25-13-23, are prohibited. For more information, contact Joe Medici, Airport Planner, 530-6563.

Any new development is subject to Subchapter E. Design Standards and Mixed Use. Additional comments will be made when the site plan is submitted.

The site is subject to compatibility standards, along the east property line for height if the building is over 60'. Additional design regulations will be enforced at the time a site plan is submitted.

CITY COUNCIL DATE: January 13, 2011

ACTION:

ORDINANCE READINGS: 1st

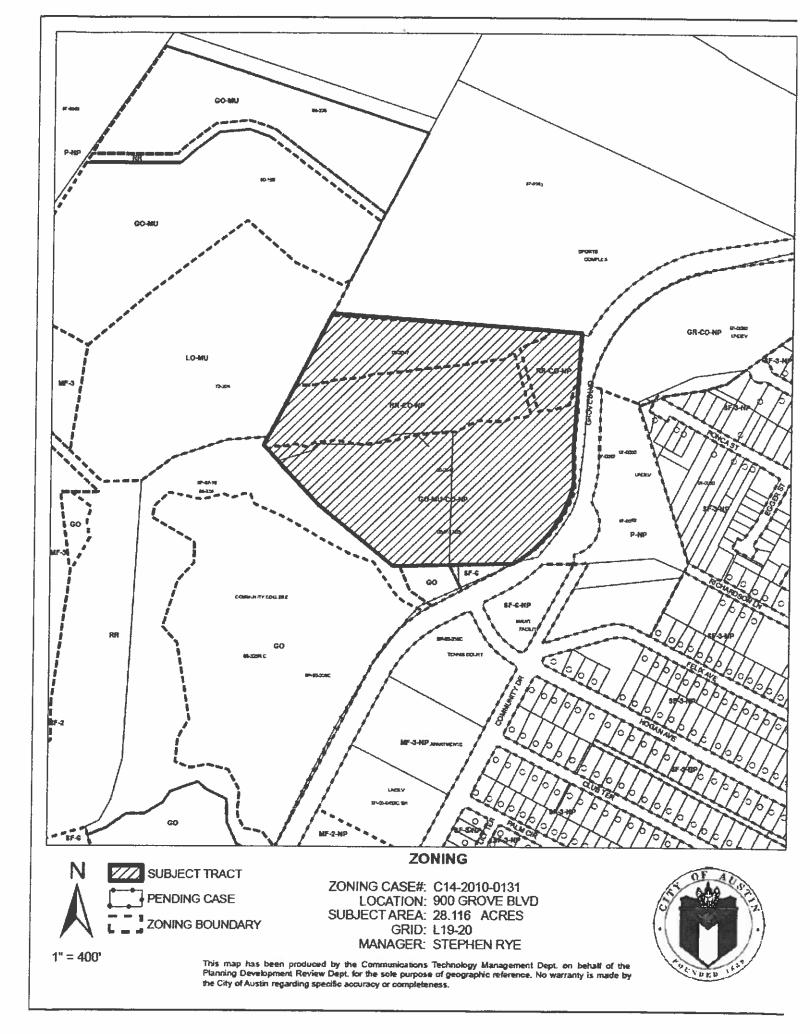
2nd

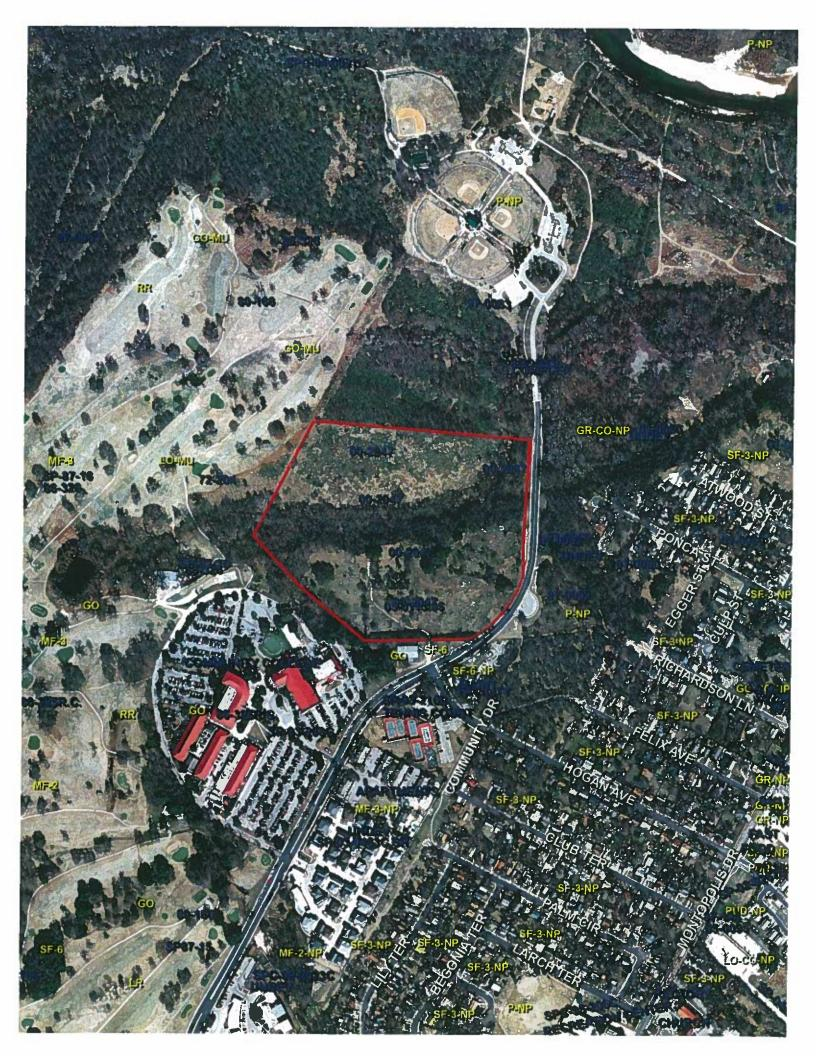
3rd

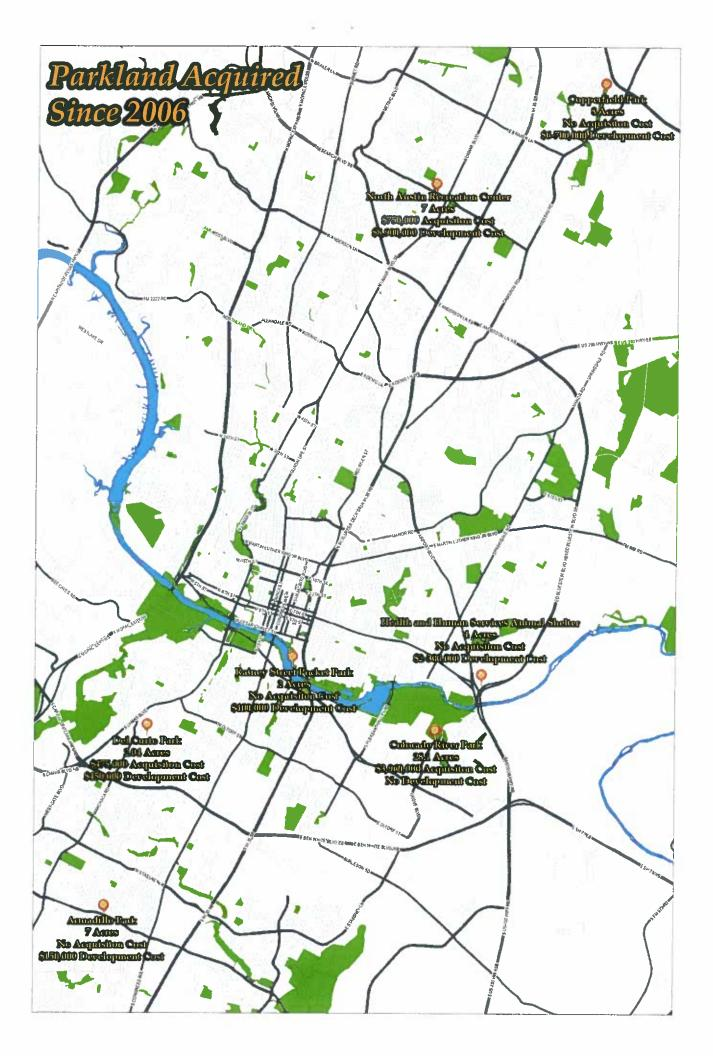
ORDINANCE NUMBER:

CASE MANAGER: Stephen Rye

PHONE: 974-7604 stephen.rye@ci.austin.tx.us







PUBLIC HEARING INFORMATION	Written comments must be submitted to the board or commission (or the contact person listed on the notice) before or at a public hearing. Your
This zoning/rezoning request will be reviewed and acted upon at two public hearings: before the Land Use Commission and the City Council. Although applicants and/or their agent(s) are	comments should include the board or commission's name, the scheduled date of the public hearing, and the Case Number and the contact person listed on the notice.
expected to attend a public hearing, you are not required to attend. However, if you do attend, you have the opportunity to speak FOR or AGAINST the proposed development or change. You may also contact a neighborhood or environmental	Case Number: C14-2010-0131 Contact: Stephen Rye, 512-974-7604 Public Hearing: Dec. 14, 2010, Planning Commission Jan. 13, 2011, City Council
organization that has expressed an interest in an application affecting your neighborhood.	Susane Almanze Chan MNRCT [I am in favor Your Name (please print)
During its public hearing, the board or commission may postpone or continue an application's hearing to a later date, or may evaluate the City staff's recommendation and public input	1406 Varcues & Austin TX > X741
forwarding its own recommendation to the City Council. If the board or commission announces a specific date and time for a postponement or continuation that is not later than 60 days from the announcement, no further notice is required.	Daytime Telephone: 472-5921
During its public hearing, the City Council may grant or deny a zoning request, or rezone the land to a less intensive zoning than requested but in no case will it grant a more intensive zoning.	Comments: Ou Jeptenber 13, the montrals Norighborhood Contact Teams voted Coganist the Zoning Change.
CO	
DISTRICT to certain commercial districts. The MU Combining District simply allows residential uses in addition	
to those uses already allowed in the seven commercial zoning districts. As a result, the MU Combining District allows the	
combination of office, retail, commercial, and residential uses within a single development	
For additional information on the City of Austin's land	If you use this form to comment, it may be returned to: City of Austin Planning & Development Review Department
development process, visit our website:	Stephen Rye
	Austin, TX 78767-8810

INTERESTED PARTY INFORMATION	Written comments concerning the site plan application may be
Interested parties are specifically defined in section 25-1-131 of the City Code. To view the Code on-line, go to this link: http://www.amlegal.com/austin_tx/.	submitted to the case manager on this form. Comments on a separate form should include the case number and the contact person listed on the notice.
Besides the applicant or owner listed in an application, a person can become an interested party if they communicate an interest to the City through the Case Manager and if they satisfy at least one of	Case Number: SP-2007-0212C.SH(XT) Contact: Susan Kirby, (512) 974-2769 or Yolanda Parada, (512) 974-2784
the following criteria: 1) they occupy a primary residence that is within 500 feet of the site of the proposed development; 2) they are the record owner of property within 500 feet of the site of the monoced	Left am in favor \Box I object \Box I meet the requirements for and request to be an interested party
development; or 3) they are an officer of an environmental or neighborhood organization that has an interest in the site of the	SUSANCE Alman 200, Cheir March 10101 Name (please print) Telephone number
proposea aevelopment or whose aeclared boundaries are within 300 feet of the site of the proposed development.	1406 Varcas Rd Address(es) affected by this application (Street, City, ZIP Code)
If a person satisfies the criteria to become an interested party, they must communicate an interest by delivering a written statement to	Austratic 7874 (Mailing address (Street, Aty, 21P Code)
the Case Manager or by making telephone contact with the Case Manager. The communication must: 1) generally identify the issues of concern; 2) include the person's name, telephone phone number,	A ven Olmy 12-16-10 Signature Date Date
and mailing address; 3) be delivered before the earliest date on which action on the application may occur; and 4) if the communication is by	Comments:
telephone, be confirmed in writing not later than seven days after the earliest date on which action on the application may occur.	
	Mail comment forms to:
	City of Austin Planning and Development Review Department Attn: Susan Kirby
	Austin, TX 78767-1088