



Bond Oversight Committee


June 2, 2008




























































ANSC Pond (before)





ANSC Pond (before)





ANSC Pond (during)





ANSC Pond (during)
























Beginning at Longhorn Dam headed West, we are doing improvements on drainage, trail heads, retaining walls and surface areas











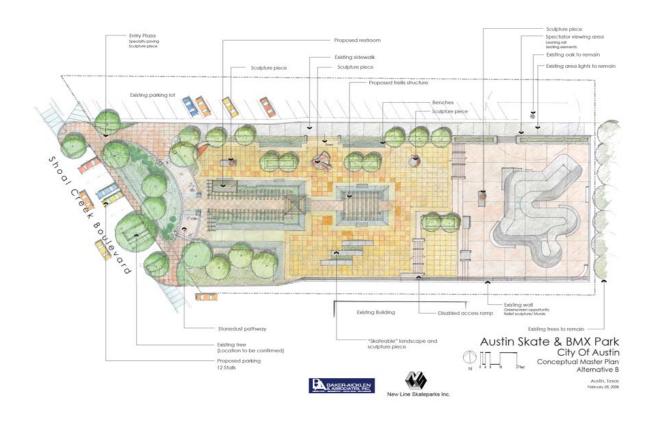








Austin Skate & BMX Park























Oak Springs



Oak Spring 1. Located at the base of a former rock trough. This may be the historic location where farmers washed their produce before taking it to market. (Rosewood Neighborhood Plan) WPDRD staff Scott Hiers in photo.



Oaks Springs



Oak Spring 3. Large elephant ears dominate the discharge point. WPDRD staff Sylvia Pope in photo.



Oak Springs



This live oak, No. 1801, is 58-inches in diameter. It is located on the bank of the natural channel where it can maximize interception of spring flow and channel flow.



Open Space Acquisition Oak Springs



Wetland area between spring 1 and spring 2.
Spring 2 is at the feet of Scott Hiers on the right side of the photo.
Hydromulch from 2004 unauthorized clearing is visible in the foreground.



Davis White Northeast District Park Improvements





Davis White Northeast District Park Improvements (before)







Davis White Northeast District Park Improvements (before)



