COUNTRY CLUB CREEK TRAIL



AGENDA

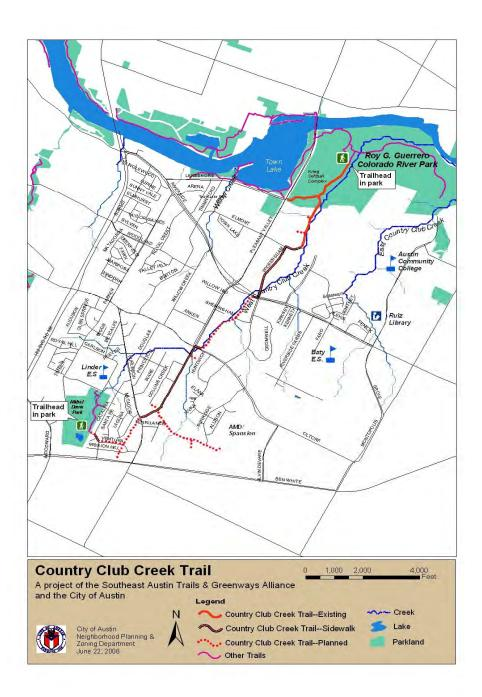
- SEATAG overview
- SEATAG Progress to date
- Grant proposal
 - Property location
 - Property importance
 - Property cost
- SEATAG proposed improvements
- Q&A

SEATAG HISTORY

- South East Austin Trails and Greenways Alliance
- Founded in 2004 during the East Riverside/Oltorf Combined (EROC) Neighborhood Plan process
- Members are neighborhood residents, area businesses, apartment owners, CoA Neighborhood Planning and Public Works employees, volunteers organizations
- Affiliate of Austin Parks Foundation
- Received Keep Austin Beautiful Community Involvement Award 2006
- Donations from area businesses total over \$36,000
- Cleared brush and trash from park, paved over 1 mile of trail, installed signs, built bridge
- Negotiated with land owners for easements

WHAT HAS SEATAG ACCOMPLISHED?

- Cleared brush, acquired easements, paved trail through Guerrero Park to Elmont Drive.
- Sponsored clean up days since 2005 to pick up trash in Park and Creek.
- Coordinated efforts of thousands of volunteer hours from UT, ACC, St. Edwards, Boy Scouts, KAB, APF volunteers
- Raised over \$36,000 from Spansion, APF, Tokyo Electron in money and donations
- Successfully petitioned Council for assistance with easements



KRIEG ENTRANCE NOV. 2005



KRIEG ENTRANCE OCT. 2007



ELMONT ENTRANCE BEFORE



ELMONT ENTRANCE DURING



ELMONT ENTRANCE AFTER



LAKESHORE ENTRANCE



CLEAN SWEEP 2007



NOVEMBER 17 2007

- Austin Parks Foundation Park of the Month
- 300 volunteers from ACC and neighborhoods
- 28 dump trucks of roadbase = 234 Tons
- Rented Bobcat, dump truck, roller, compactor
- 1/2 mile of trail paved, trash picked up, invasive plants removed

APPLYING THE ROADBASE



SPREADING THE ROADBASE



SMOOTHING THE ROADBASE



NOVEMBER 8 2008

- Austin Parks Foundation Park of the Month
- 300 volunteers from ACC and neighborhoods
- 60 dump trucks of roadbase = 500 Tons
- Rented Bobcat, dump truck, roller, compactor
- 1/2 mile of trail paved, two Dumpsters filled, invasive plants removed

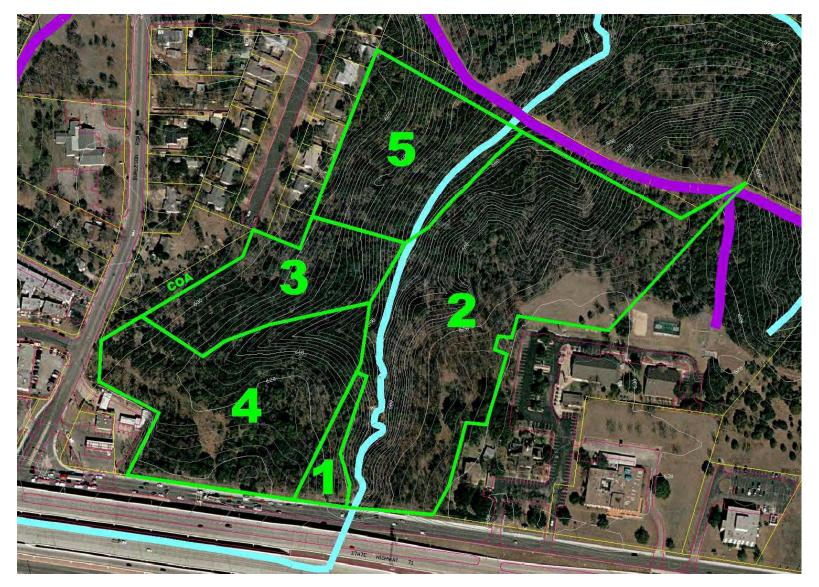
NOV. 8 2008 DUMPSTERS



NOV. 8 2008 VOLUNTEERS




Country Club Creek Springs Preserve




WHY THESE PROPERTIES ARE IMPORTANT

- They contain the environmentally sensitive headwaters springs of the creek
- They will create a pocket park for the surrounding neighborhoods and apartments
- They are part of the EROC Neighborhood Plan to create a trail and greenbelt, and protect the headwaters of the Country Club Creek
- The EROC area has the highest population density in the city, and the least green space

SPRINGS AND CREEK



CLOSEUP OF SPRINGS




TRASH ON PROPERTY



TRASH ON PROPERTY



TRANSIENT CAMP



TRANSIENT CAMP



2007 PROPERTY APPRAISALS

- <u>Parcel TCAD ID Appraisal Acres</u>
 Park #1 0314060104 \$140,675 0.72
- Park #2 0314060103 \$561,600 12.44
- Park #3 0311040611 \$ 79,420 3.61
- Park #4 0311040612 \$936,795 7.26
- Park #5 0312060109 \$ 26,460 3.78
- COA 0311040614 0.56
 TOTAL \$1,744,950 28.38

2008 PROPERTY APPRAISALS

- <u>Parcel TCAD ID Appraisal Acres</u>
 Park #1 0314060104 \$ 52,573 0.72
- Park #2 0314060103 \$561,600 12.44
- Park #3 0311040611 \$ 79,420 3.61
- Park #4 0311040612 \$556,966 7.26
- Park #5 0312060109 \$ 26,460 3.78
- COA 0311040614 0.56
 TOTAL \$1,277,019 28.38

WHAT SEATAG WILL DO

- Clear properties of brush and trash
- Create trail access, install signs
- Maintain park
- Sources of volunteers: EROC neighborhoods, APF, KAB, ACC, UT, St. Edwards, College Forward, Community Court, Trail Tamers

POTENTIAL FUNDING SOURCES

- 2006 Bond Election Open Space Fund
- Pocket Parks Fund
- Watershed Protection
- Neighborhood CIP Funds
 - Presentation Monday Feb 9, Planning Commission's CIP Subcommittee for implementation of top ten action items from the adopted EROC Neighborhood Plan.

WHY INVEST HERE?

- SEATAG and APF have a consistent history of creating alliances for building and maintaining park properties in this area
- This area needs more public open space
- The headwaters springs of Country Club Creek need to be protected
- These properties are part of the EROC master plan created by the neighborhoods
- This is the opportunity to buy properties during the real estate downturn

Questions and Answers

