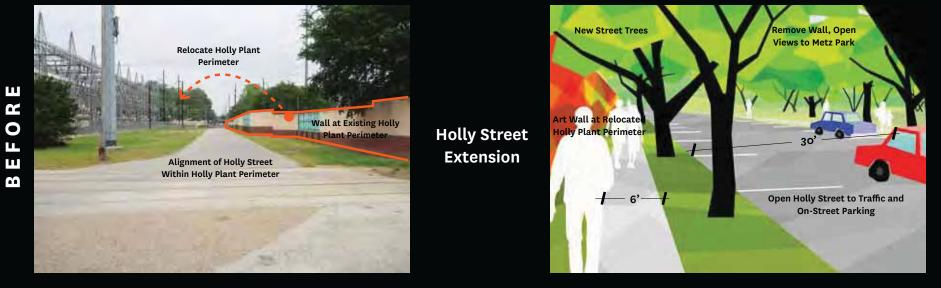
CONNECT STREETS & PARKLAND AROUND AUSTIN ENERGY SITE (Proposed)

(Proposed) Garden Street 14. 13. Holly Street Haskell Street Riverview Street Austin Energy Substation 1. 11. 12. 10. 7.

LEGEND

- 1. Existing Parking
- 2. Beach
- 3. Playground
- 4. Picnic Garden
- 5. Concessions
- 6. Viewpoint
- 7. One-Way Drive& Parking
- 8. Two-Way Drive & Parking
- 9. Holly Street Extension
- 10. Steps & Deck
- 11. Lakeside Performing Arts Center
- 12. Pier
- 13. Enhanced Existing Park Facilities
- 14. Ball Field







Viewpoint & Lawn at Ball Fields





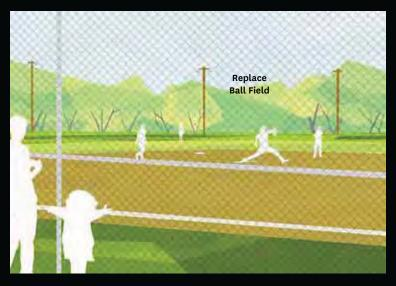








Metz Ball Field



IMPROVE LAGOON WATER QUALITY & RECREATIONAL PROGRAM (Existing)

sse F. Segovia Street

5.

1.

3.

LEGEND

1. Parking

Robert Martinez Jr 5

6.

Riverview Street

- 2. Boat Launch
- 3. Johnny Degollado Pavilion
- 4. Fiesta Gardens
- 5. Playground
- 6. Ball Field
- 7. Pedestrian and Cycle Trails

IMPROVE LAGOON WATER QUALITY & RECREATIONAL PROGRAM (Proposed)

Jesse E. Segovia Street

6.

7.

5.

4.

1.

2.

LEGEND

- 1. Existing Parking
- 2. New Lake Channels
- 3. Enhance Lake Edge Habitat
- 4. Boat Launch
- 5. Beach

Robert Martinez Jr.

AL.

10.

12.

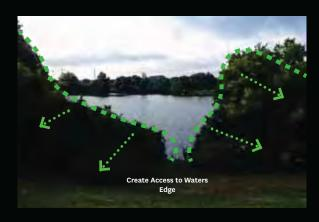
Riverview Street

5.

- 6. Relocated Johnny Degollado Pavilion
- 7. Sloped Event Lawn
- 8. Opened & Enhanced Fiesta Gardens
- 9. Playground
- 10 Picnic Garden
- 11. Concessions
- 12. One-Way Drive & Parking

EFORE

m







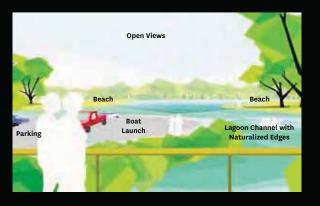
Fiesta Gardens Event Pavilion

Fiesta Beach

Fiesta Beach Boat Launch







П

EFOR

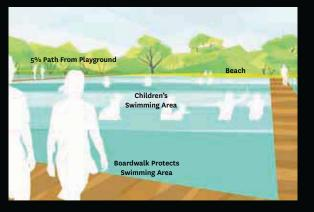
M





Children's Swimming Area

> Children's Play Area

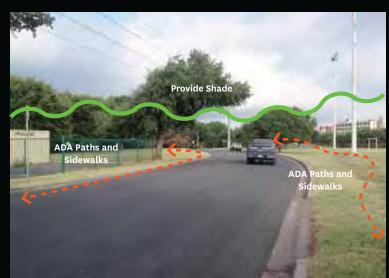




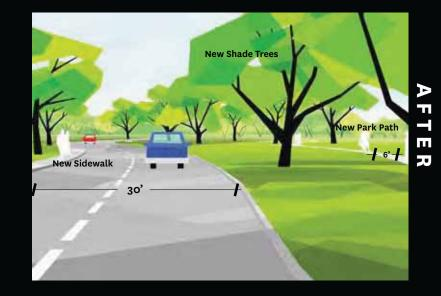
IMPROVE PARK ACCESS & CONNECTIONS TO NEIGHBORHOOD

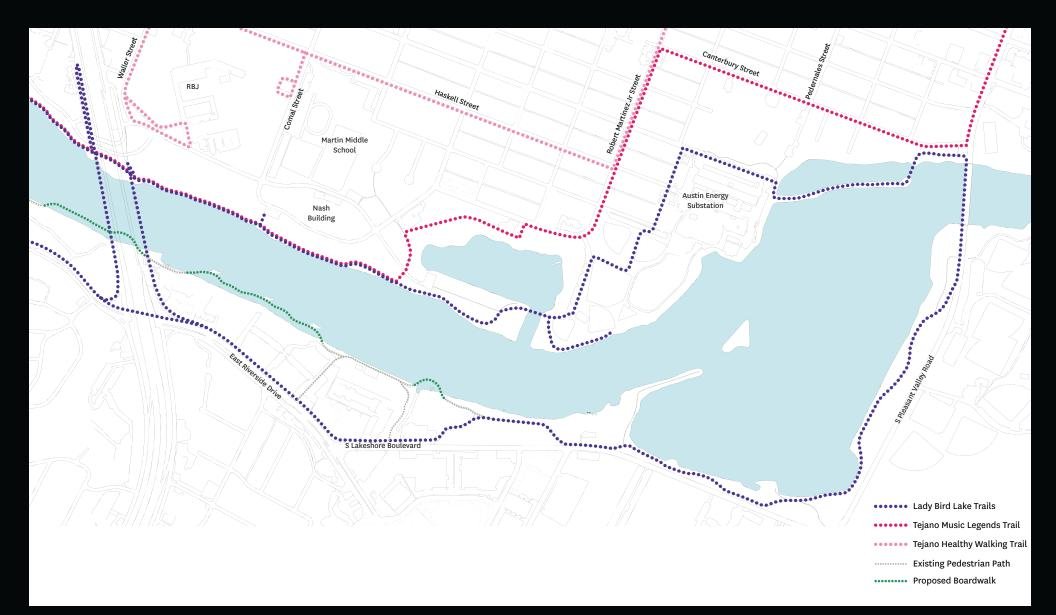


Lady Bird Lake Trail



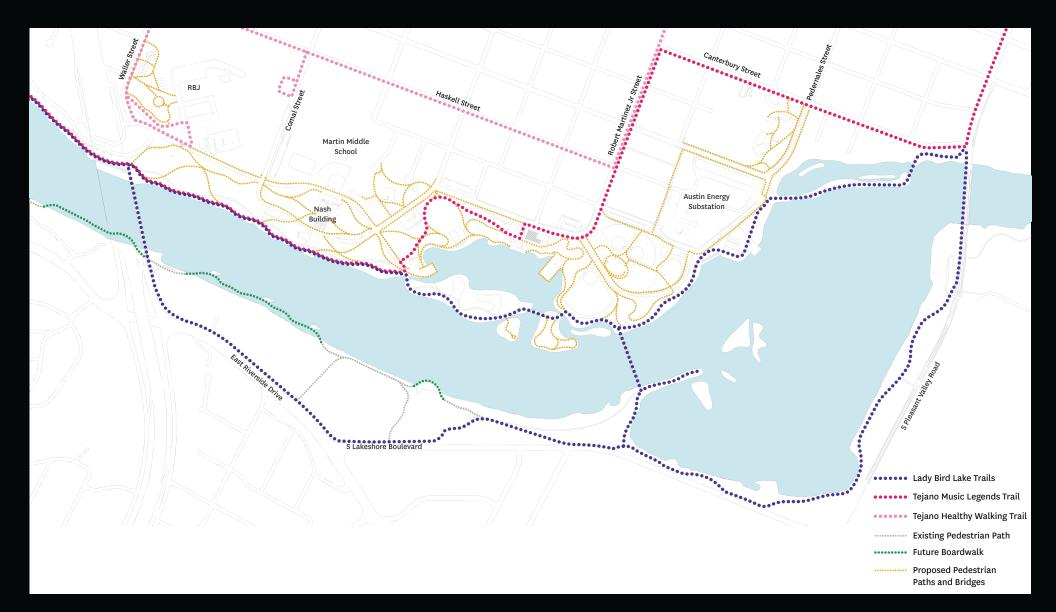
Accessible Paths & Sidewalks





EXISTING PATHS AND TRAILS WITHIN HOLLY SHORES

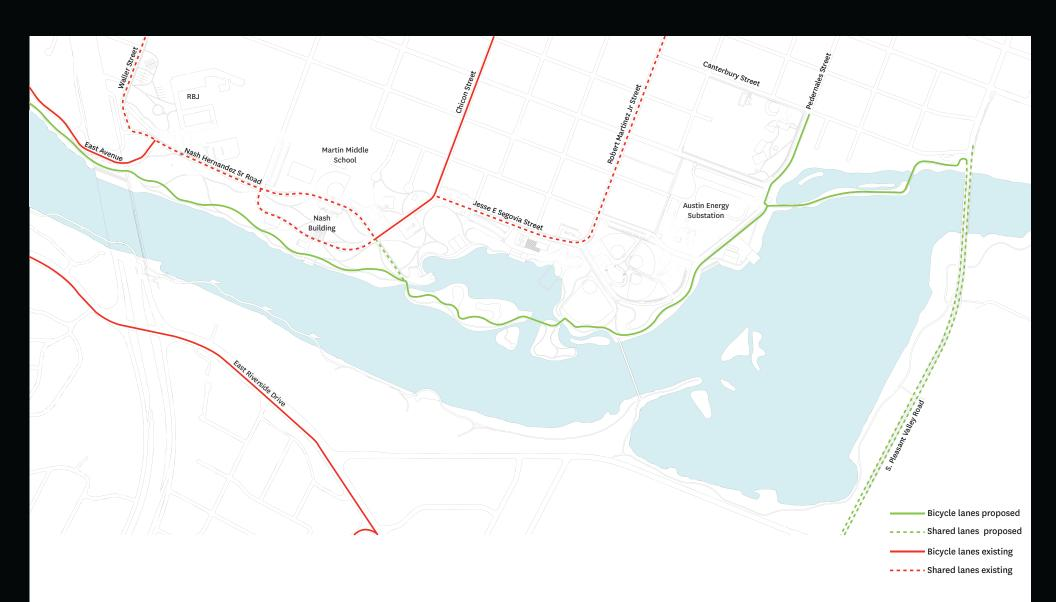
PROPOSED PATHS AND TRAILS WITHIN HOLLY SHORES





EXISTING BICYCLE ROUTES WITHIN HOLLY SHORES

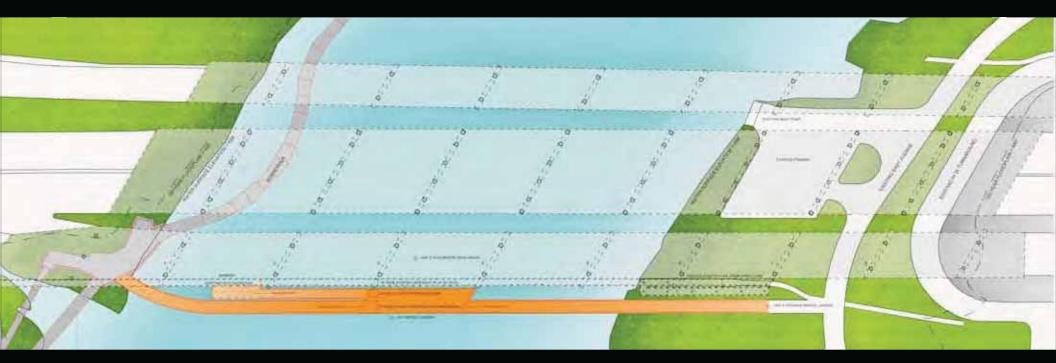
PROPOSED BICYCLE ROUTES WITHIN HOLLY SHORES



I-35 PEDESTRIAN/BICYCLE BRIDGE



Section

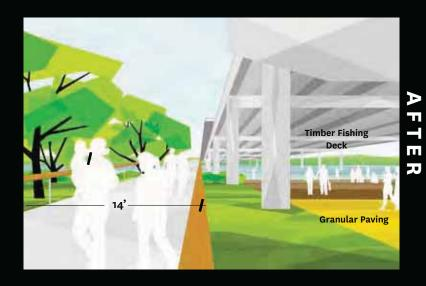


Plan

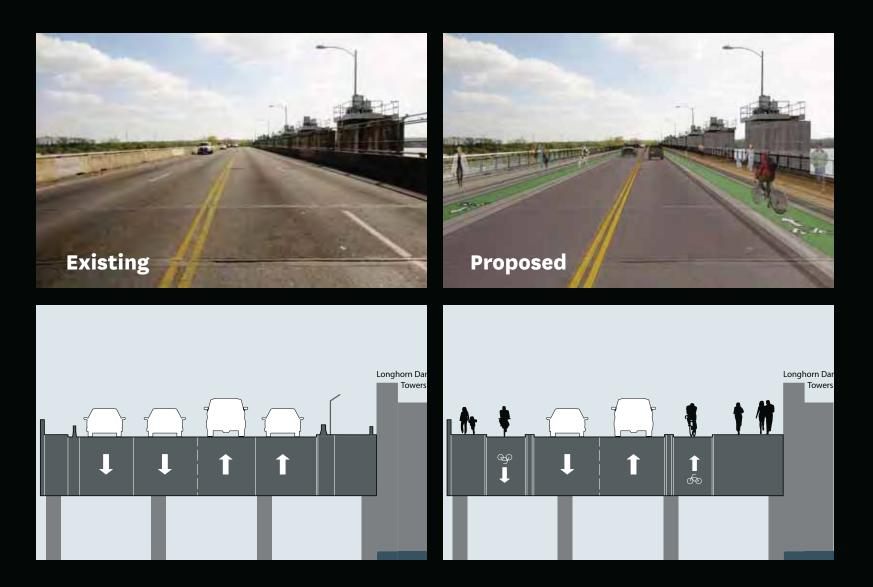




I-35 Footbridge



PLEASANT VALLEY PEDESTRIAN/BICYCLE-CONNECTION, INTERIM CONDITION



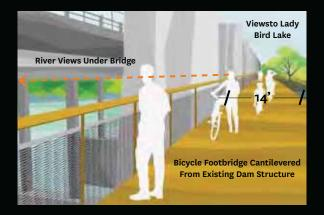
П

EFOR

m

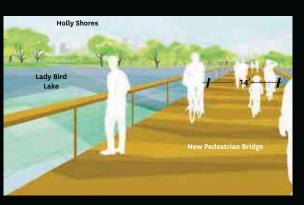


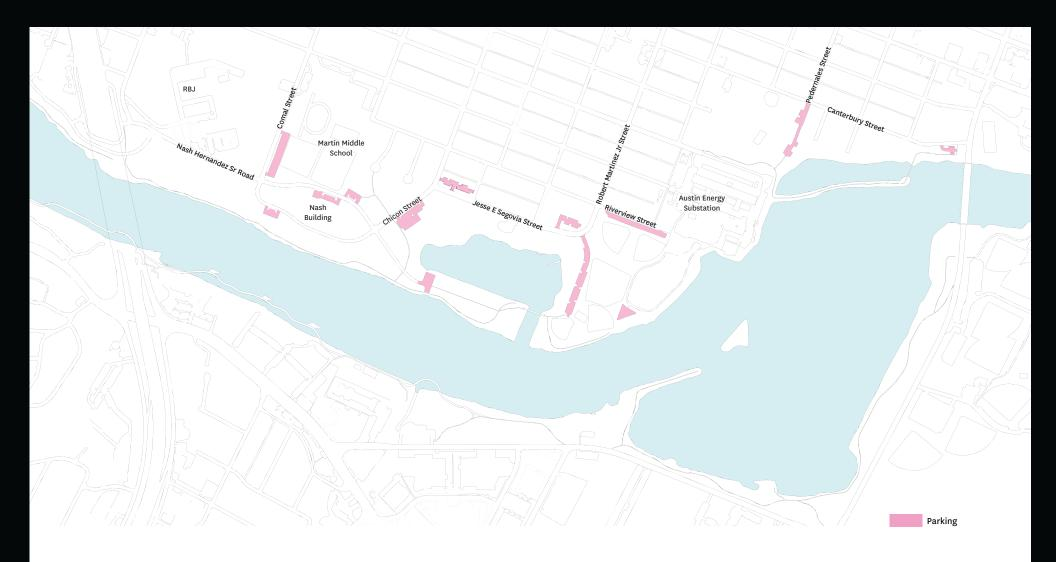
Pleasant Valley Bicycle Bridge Final Condition





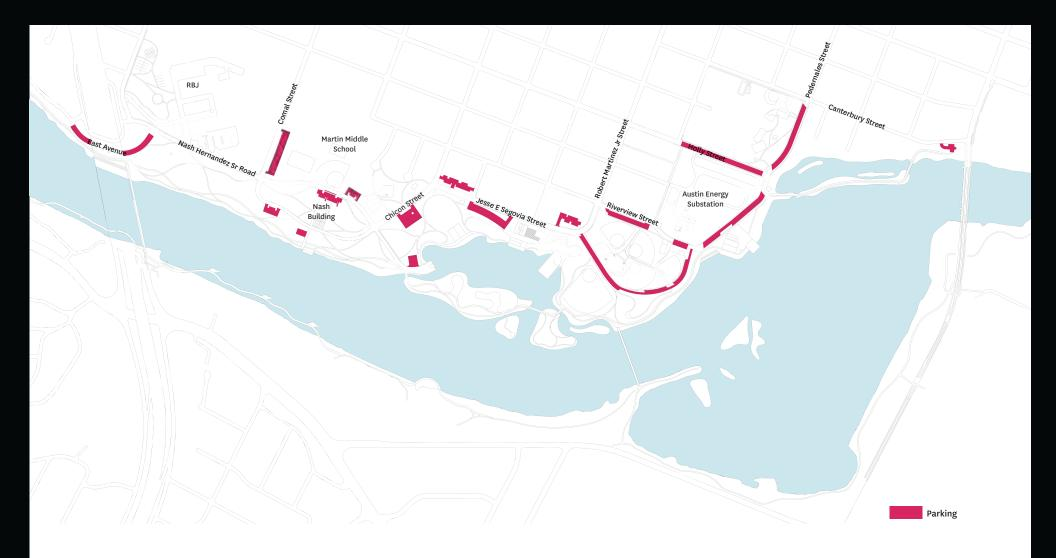
Lady Bird Lake Footbridge





 $390\,\text{Parking}$ Spaces Existing within Holly Shores

EXISTING PARKING WITHIN HOLLY SHORES



 $700\ {\rm Parking}\ {\rm Spaces}\ {\rm Proposed}\ {\rm within}\ {\rm Holly}\ {\rm Shores}$

PROPOSED PARKING WITHIN HOLLY SHORES