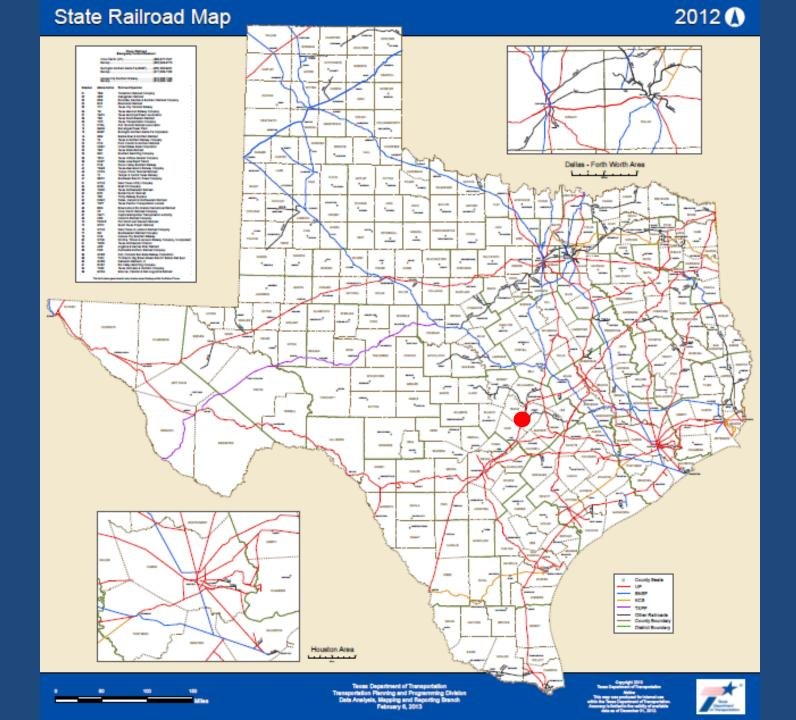
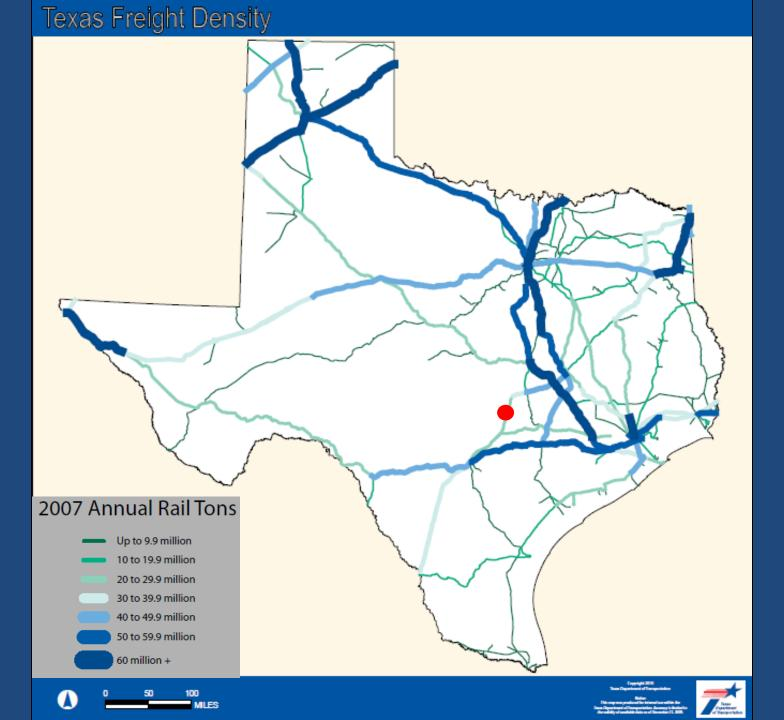
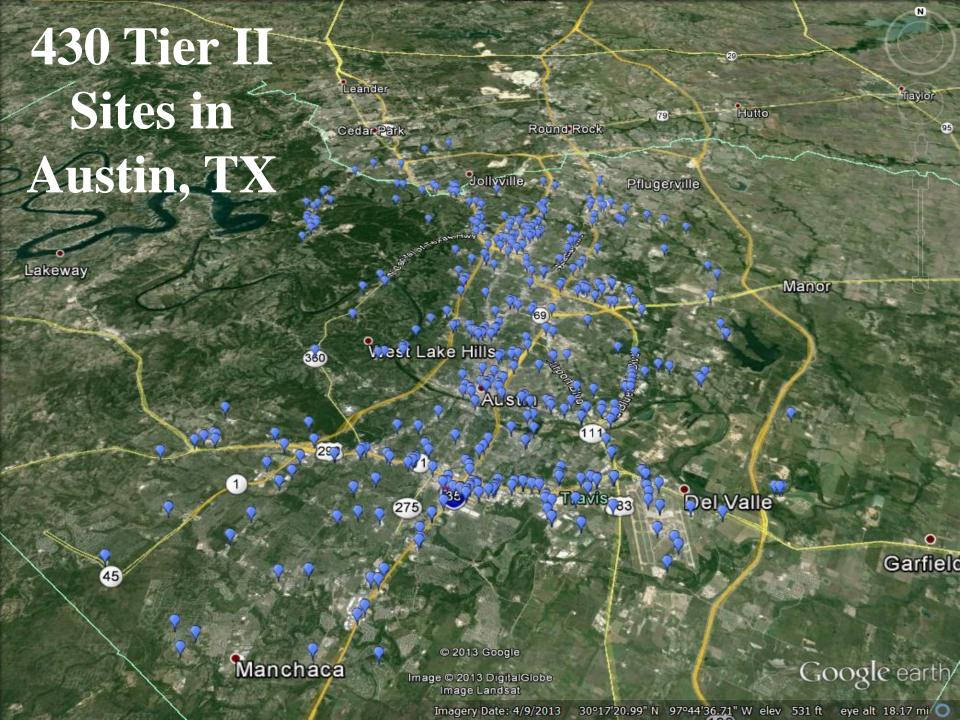
Community Risk Assessment

Transportation of Hazardous Materials
Via Rail and Roadway Through Austin TX







103 Haz Mat Task Force/Alarm incidents occurred in Travis County in 2010-2012

95 occurred inside the City of Austin

 6 were "true" Hazardous Materials During Transport incidents

• 5 of the 6 occurred inside the City of Austin

Locations Of Hazardous Materials During Transport Incidents Inside Austin CY 10-12

- 10200 South IH 35
- 9000 South IH 35
- 3500 North IH 35
- 3400 Red Bud Trail
- 12100 Samsung Blvd

My Personal Response Experience:

30 In Past 15 Years

4 on IH 35

5 on Hwy 290 East

3 on Hwy 183

All others on arterials

Commodities Flow Study

 Only way to capture current Transport of Hazardous Materials in a community status

 Last Commodities Flow Study conducted in Austin occurred in 2000

Austin Fire Department's Hazardous Materials Response Capability

- Past:
 - 3 Stations / 7 Apparatus / 13 Haz Mat Technicians
- Present:
 - 3 Stations / 7 Apparatus / 16 Haz Mat Technicians
- 1 October 2013:
 - 4 Stations / 8 Apparatus / 19 Haz Mat Technicians
- 1 January 2014:
 - 5 Stations / 10 Apparatus / 19 Haz Mat Technicians

QUESTIONS?