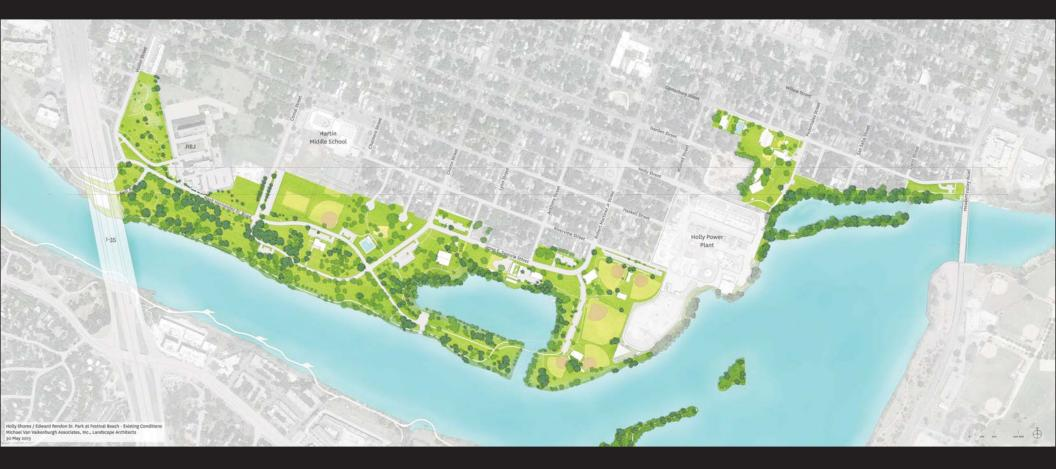
Holly Shores / Edward Rendon Sr. At Festival Beach Master Plan



Michael Van Valkenburgh Associates, Inc., Landscape Architects

EXISTING CONDITIONS PLAN



THE MASTER PLAN

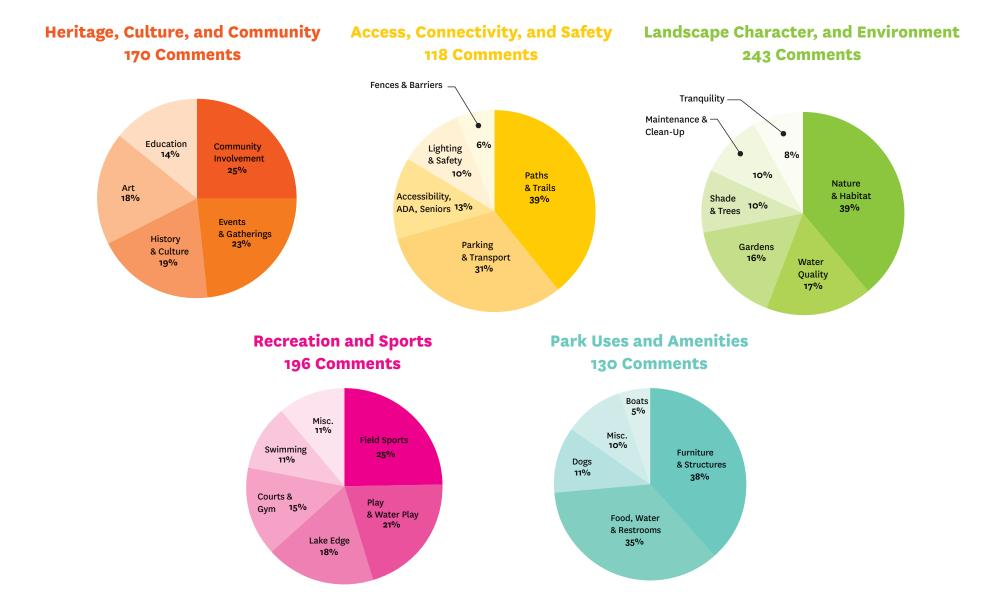


A COMMUNITY-BASED DESIGN PROCESS

hep

ed ed

COMMUNITY PRIORITIES

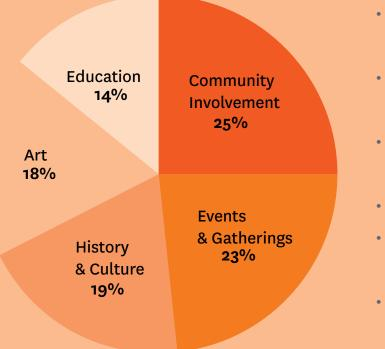


HERITAGE, CULTURE, & COMMUNITY

n

With the states and

HERITAGE, CULTURE, & COMMUNITY



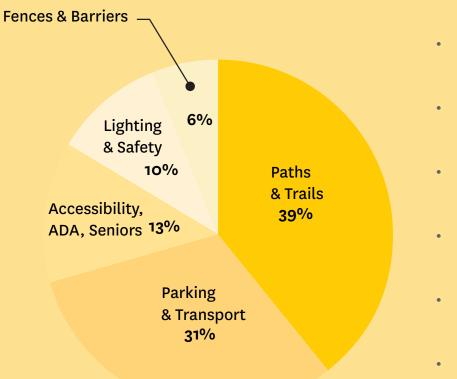
170 comments

- Maintain community involvement beyond the Master Plan
- Events and event spaces should fit the neighborhood park character in scale and type
- Celebrate the heritage, culture and diversity of the community
- Include the work of local artists
- Provide a range of opportunities for family and community gatherings
- Improve learning opportunities, connections to schools and community centers

ACCESS, CONNECTIVITY, & SAFETY

and the Key

ACCESS, CONNECTIVITY, & SAFETY

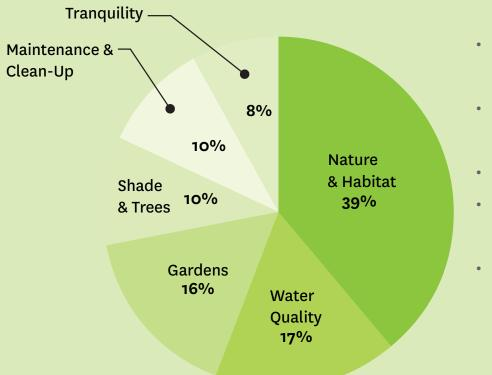


118 comments

- Improve accessibility for everyone, particularly seniors
- Extend trail and sidewalk networks into the neighborhood and around the lake
- Better pedestrian and bicycle connections across lake
- Ease neighborhood parking pressures without large parking lots
- Remove fences that separate park amenities from the neighborhood
- Improve lighting, install 911 phones for safety

LANDSCAPE CHARACTER & ENVIRONMENT

LANDSCAPE CHARACTER & ENVIRONMENT

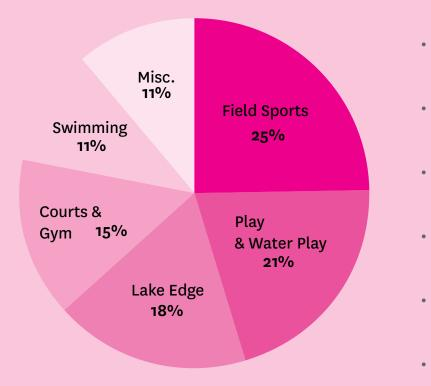


243 comments

- Increase natural habitat, particularly bird habitat around the lake
- Maintain simplicity and neighborhood character of the park
- Improve lagoon water quality
- Increase comfort with more shade, both trees and shade structures
- Clean up and improve maintenance throughout the park

RECREATION & SPORTS

RECREATION & SPORTS



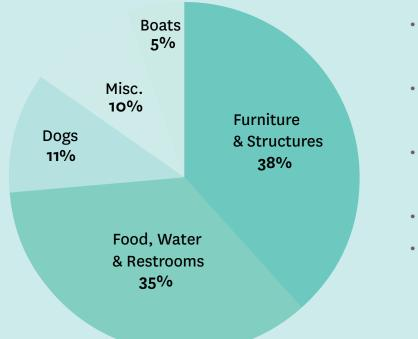
196 comments

- Improve quality and aesthetics of playgrounds and water play areas
- Provide safe water access points for a variety of uses
- Create a focus of recreational activities around the lagoon and Fiesta Gardens
- Improve the ball fields and integrate with the park landscape
- Improve existing swimming pools, provide shade and better restrooms
- Maintain areas of passive recreation, particularly in the western park area

PARK USES & AMENITIES

C. Hill

PARK USES & AMENITIES



130 comments

- Improve furniture, more places to sit, particularly in the shade
 - Provide plenty of drinking fountains, restrooms, and park facilities
- Only allow non-motorized boats in the lagoon and lake
- Provide community-based uses in park buildings
- Create a sustainable food area and activities, both indoor and outdoor

MASTER PLAN GOALS



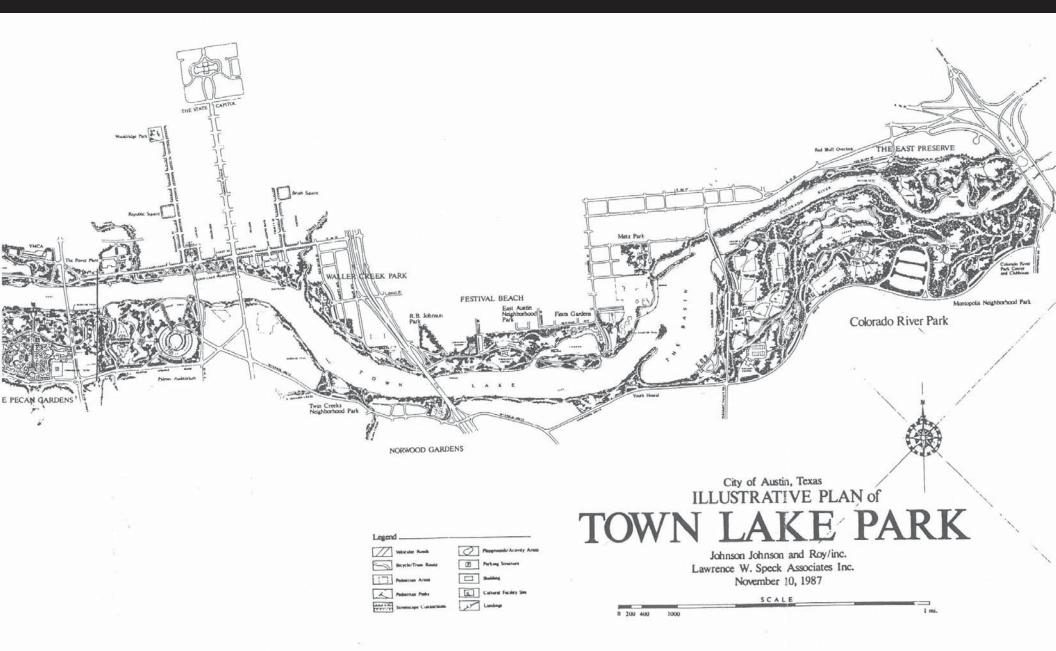
- 1. Align with the 1989 Town Lake Comprehensive Plan.
- 2. Connect streets and parkland around the Austin Energy site.
- 3. Improve lagoon water quality and recreational program.
- 4. Improve park access and connection to the neighborhoods.

- 5. Reuse existing buildings for communitybased programs.
- 6. Protect and improve the neighborhood park character and facilities.
- 7. Preserve, enhance, and increase wildlife habitat.
- 8. Celebrate local art and heritage.

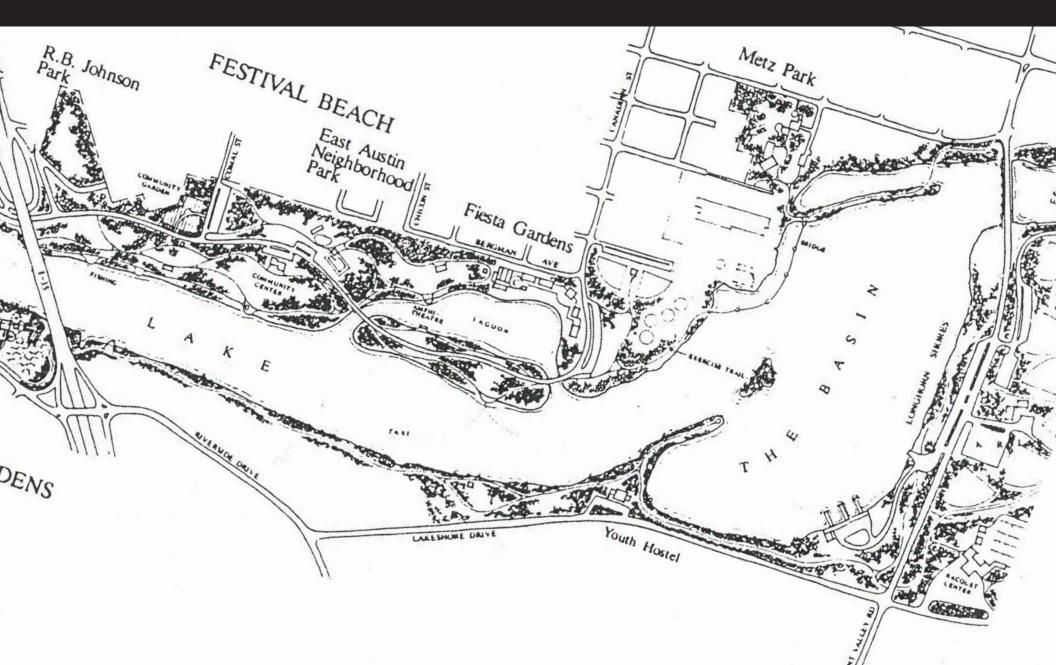
THE MASTER PLAN



ALIGN WITH THE 1989 TOWN LAKE COMPREHENSIVE PLAN



ALIGN WITH THE 1989 TOWN LAKE COMPREHENSIVE PLAN



CONNECT STREETS & PARKLAND AROUND AUSTIN ENERGY SITE edernales Street (Existing) Garden Street Mildred Street Holly Street Anthony Street Street Martinez Jr. Haskell Street Robert | Riverview Street Holly Power Plant ia Street

LEGEND

- 1. Parking
- 2. Playground
- 3. Pedestrian & Cycle Trails
- 4. Concessions

CONNECT STREETS & PARKLAND AROUND AUSTIN ENERGY SITE (Proposed)

Austin Energy Substation

10.

11.

Holly Street

Haskell Street

Street

7.

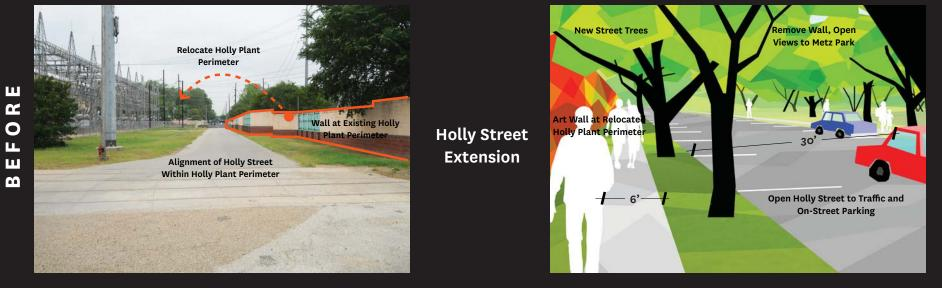
Anthony Street

Riverview Street

edernales Street Garden Street 14. 13

LEGEND

- **Existing Parking** 1.
- Beach 2.
- Playground 3.
- **Picnic Garden** 4.
- Concessions 5.
- Viewpoint 6.
- **One-Way Drive** 7. & Parking
- **Two-Way Drive** 8. & Parking
- **Holly Street** 9. Extension
- 10. Steps & Deck
- Lakeside Performing 11. **Arts Center**
- 12. Pier
- **Enhanced Existing** 13. **Park Facilities**
- 14. Ball Field



EFORE

m





Viewpoint & Lawn at Ball Fields



Ball Field BBQ & Picnic Area

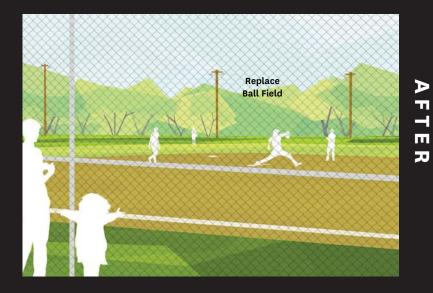








Metz Ball Field



IMPROVE LAGOON WATER QUALITY & RECREATIONAL PROGRAM (Existing)

1.

Jesse E. Segovia Street

LEGEND

1. Parking

Street

Robert Martinez Jr S

6.

Riverview Street

- 2. Boat Launch
- 3. Johnny Degollado Pavilion
- 4. Fiesta Gardens
- 5. Playground
- 6. Ball Field
- 7. Pedestrian and Cycle Trails

IMPROVE LAGOON WATER QUALITY & RECREATIONAL PROGRAM (Proposed)

Jesse E. Segovia Street

6.

7.

5.

4.

1.

2.

LEGEND

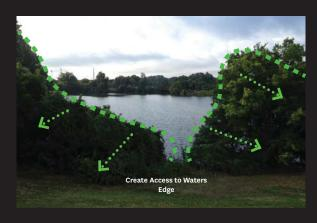
- 1. Existing Parking
- 2. New Lake Channels
- 3. Enhance Lake Edge Habitat
- 4. Boat Launch
- 5. Beach

Robert Martinez Jr 5

2

Riverview Street

- 6. Relocated Johnny Degollado Pavilion
- 7. Sloped Event Lawn
- 8. Opened & Enhanced Fiesta Gardens
- 9. Playground
- 10 Picnic Garden
- 11. Concessions
- 12. One-Way Drive & Parking





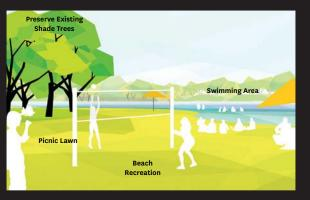


Fiesta Gardens Event Pavilion

Fiesta Beach

Fiesta Beach Boat Launch







ш

EFOR

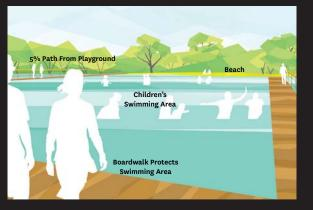
m





Children's Swimming Area

> Children's Play Area





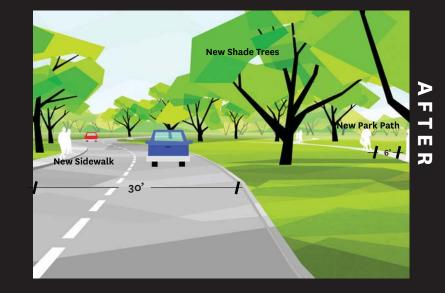
IMPROVE PARK ACCESS & CONNECTIONS TO NEIGHBORHOOD

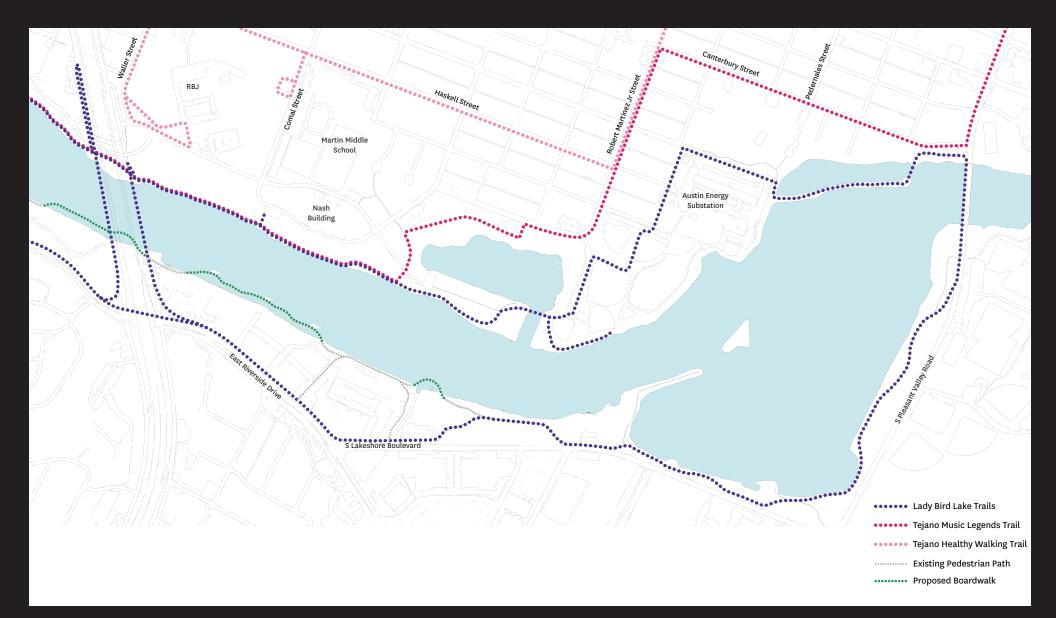


Lady Bird Lake Trail



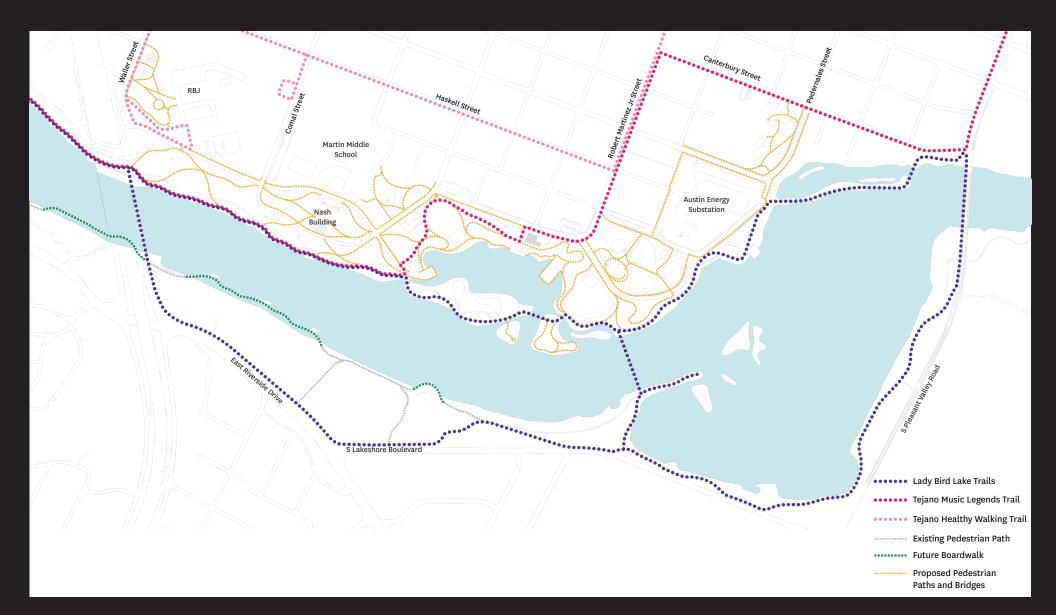
Accessible Paths & Sidewalks





EXISTING PATHS AND TRAILS WITHIN HOLLY SHORES

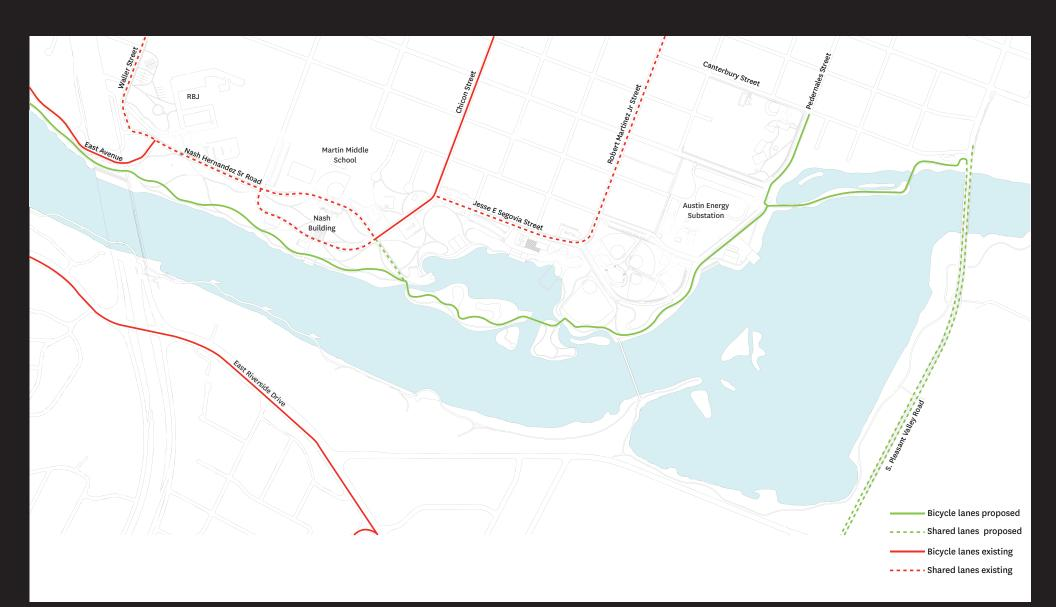
PROPOSED PATHS AND TRAILS WITHIN HOLLY SHORES



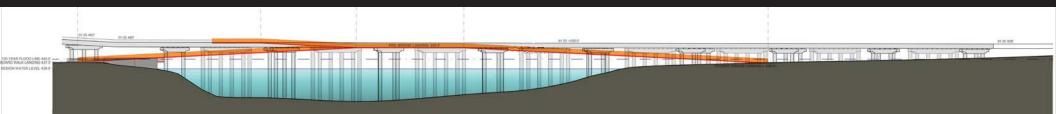


EXISTING BICYCLE ROUTES WITHIN HOLLY SHORES

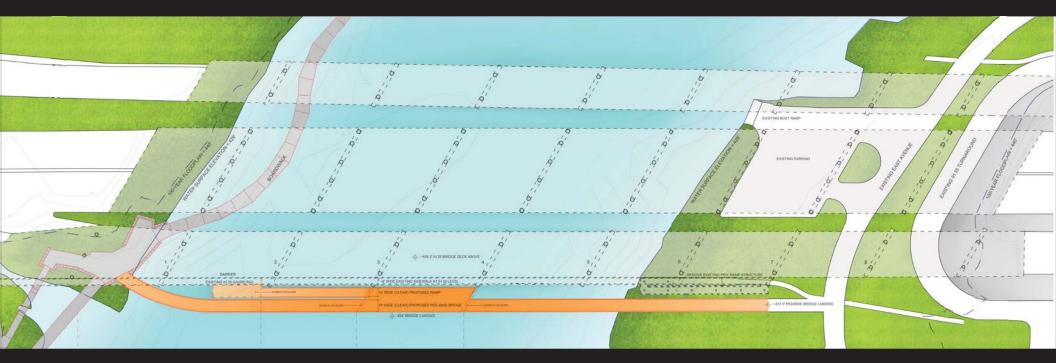
PROPOSED BICYCLE ROUTES WITHIN HOLLY SHORES



I-35 PEDESTRIAN/BICYCLE BRIDGE



Section



Plan





I-35 Footbridge



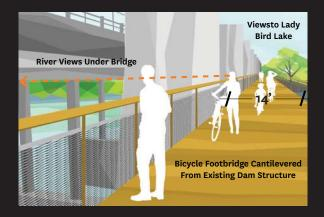
ш

EFOR

m

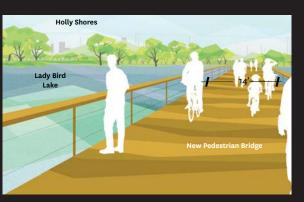


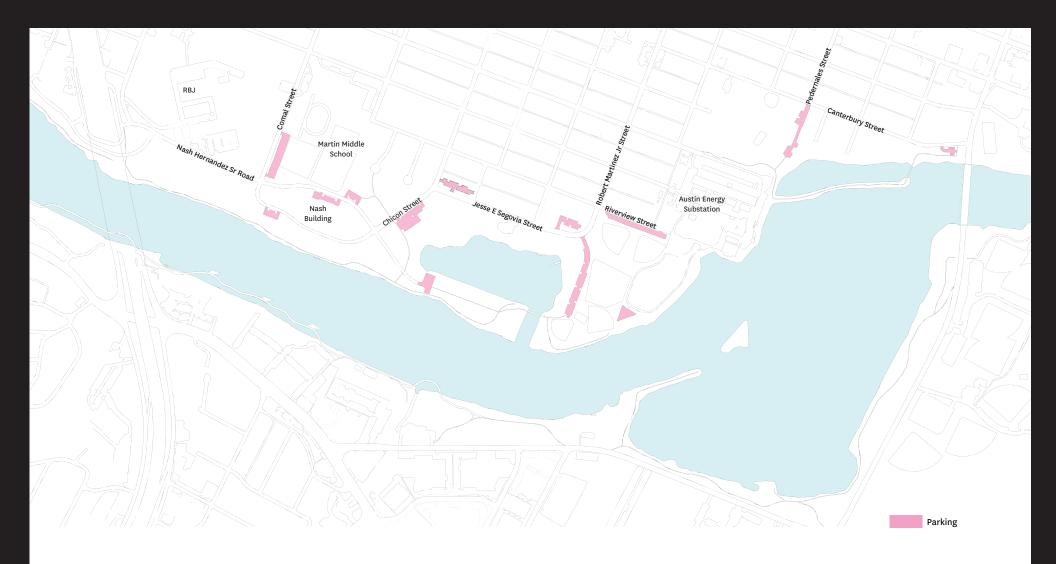
Pleasant Valley Bicycle Bridge Final Condition





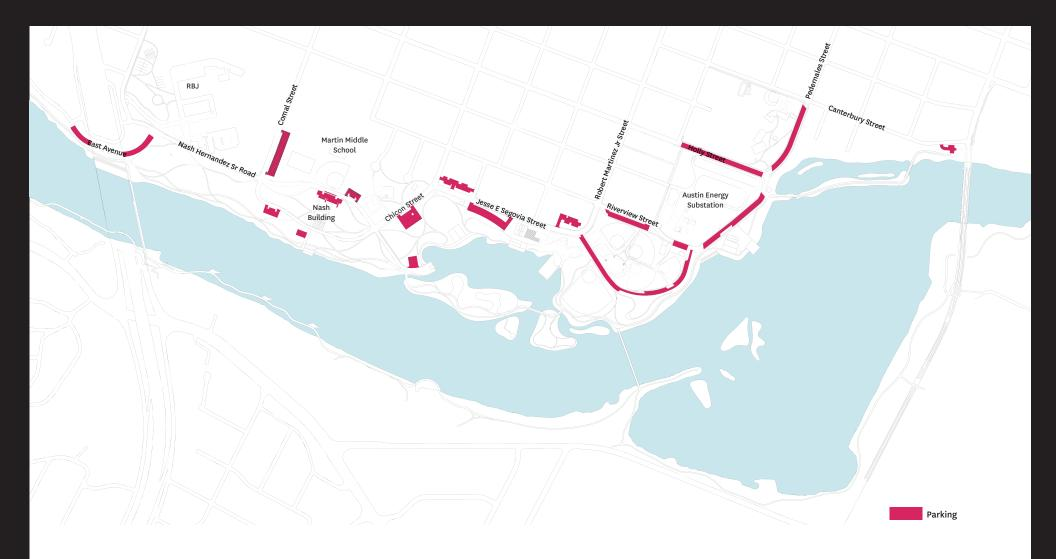
Lady Bird Lake Footbridge





 $390\,\text{Parking}$ Spaces Existing within Holly Shores

EXISTING PARKING WITHIN HOLLY SHORES



 $700\ {\rm Parking}\ {\rm Spaces}\ {\rm Proposed}\ {\rm within}\ {\rm Holly}\ {\rm Shores}$

PROPOSED PARKING WITHIN HOLLY SHORES

REUSE EXISTING BUILDINGS FOR COMMUNITY-BASED PROGRAMS

Austin Energy Substation

LEGEND

1. Nash Hernandez Building

Martin Middle School

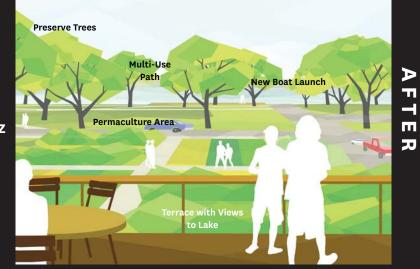
- 2. Fiesta Gardens
- 3. Shoreline Warehouses

NASH HERNANDEZ BUILDING





Nash Hernandez Permaculture Center



FIESTA GARDENS





SHORELINE WAREHOUSES





Lakeside Performance Center, Option A





Lakeside Performance Center, Option B





Lady Bird Lake View & Fishing Pier



PROTECT & IMPROVE NEIGHBORHOOD PARK CHARACTER & FACILITIES



LEGEND

- 1. Parking Below I-35
- 2. Shade Trees & Lawns
- 3. Nash Hernandez Building
- 4. Parking
- 5. Playground
- 6. Ball Field

PROTECT & IMPROVE NEIGHBORHOOD PARK CHARACTER & FACILITIES



LEGEND

- 1. Deck Under I-35 & Footbridge
- 2. ADA Accessible Paths
- 3. Retain Existing Shade Trees & Lawn
- 4. 8'W Pedestrian Trail
- 5. 11'W Bicycle Trail
- 6. Nash Hernandez Building
- 7. Permaculture Garden
- 8. Existing Parking
- 9. Enhance Lake Edge Habitat

PARK COMFORT & SAFETY







EXISTING









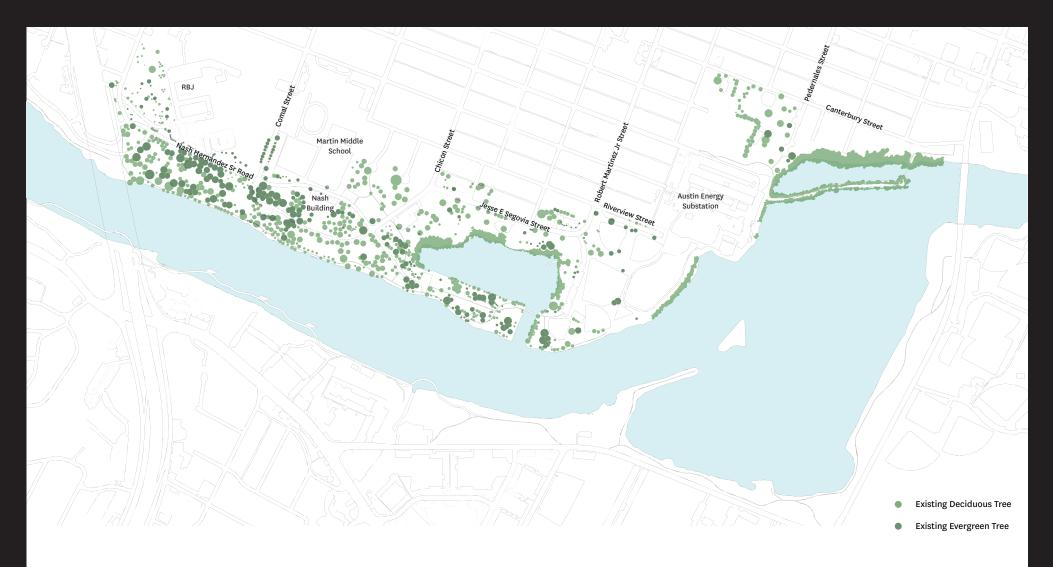






Martin Pool Shading





27 acres existing tree canopy

EXISTING TREE CANOPY WITHIN HOLLY SHORES

PROPOSED TREE CANOPY WITHIN HOLLY SHORES

41 acres tree canopy - combined proposed and existing trees



PRESERVE, ENHANCE & INCREASE WILDLIFE HABITAT



LEGEND

- 1. Riparian Edge / Wetland
- 2. Open Upland
- 3. Wooded Upland



- 4. Permaculture & Gardens
- 5. Fields, Buildings, & Paving

HABITAT ZONE 1 RIPARIAN EDGE / WETLAND

Trees/Shrubs Bald cypress Cedar elm Eastern swamp privet Green ash Hawthorn Water elm Possumhaw Sugar hackberry Sycamore Water hickory Water locust **Black willow** Sandbar willow Eastern cottonwood Pecan Little walnut Black walnut **Roughleaf dogwood** Flame-leaf sumac

Taxodium distichum Ulmus crassifolia Forestiera acuminata Fraxinus pennsylvanica Crataegus spp. **Planera aquatica** Ilex decidua Celtis laevigata Platanus occidentalis Carva aquatica **Gleditsia aquatica** Salix nigra Salix exigua **Populus deltoides** Carva illinoinensis Juglans microcarpa Juglans nigra Cornus drummondii **Rhus lanceolata**

* Naturalized lake edge habitat, engineered wetland features such as bioswales, ephemeral wetlands, rain gardens and artificial wetland micro-topography within the lake.



HABITAT ZONE 2 OPEN UPLAND

Native lawn- Habiturf Buffalograss Curly mesquite Blue gramma

Bouteloua dactyloides Hilaria belangeri Bouteloua gracilis

Tallgrass Savanna Community

Trees Live Oak Post Oak Cedar elm American elm Sugar hackberry Sycamore Texas ash Eastern cottonwood Bur oak Shumard oak

Grasses

big bluestem canada wildrye florida paspalum indiangrass little bluestem Quercus virginiana Quercus margarettiae Ulmus crassifolia Ulmus americana Celtis laevigata Plantanus occidentalis Ulmus americana Populus deltoides Quercus macrocarpa Ouercus shumardii

Andropogon gerardii Elymus canadensis Paspalum floridanum Sorghastrum nutans chizachyrium scoparium * Native lawn, meadows and areas with varying degrees of tree canopy. Different park uses will determine levels of access from active open areas to areas with pathways and herbaceous understory.



HABITAT ZONE 3 WOODED UPLAND

Trees


Live Oak	Que
Pecan	Car
Post Oak	Que
Cedar elm	Ulm
American elm	Ulm
Sugar hackberry	Celt
Sycamore	Plar
Texas ash	Ulm
Eastern cottonwood	Рор
Bur oak	Que
Shumard oak	Que

Quercus virginiana Carya illinoinensis Quercus margarettiae Ulmus crassifolia Ulmus americana Celtis laevigata Plantanus occidentalis Ulmus americana Populus deltoides Quercus macrocarpa Ouercus shumardii

Understory: grass/forbs

American beautyberry
Palmetto
Inland sea oats
Sedge species
Nimblewill
Foxtail grass
Texas bluegrass

Callicarpa americana Sabal minor Chasmanthium latifolium Carex spp. Muhlenbergia schreberi Setaria scheelei Poa arachnifera Dense native woodland with undercanopy, shrub and herbaceous layers to create a complex community. Access will be limited in these areas, particularly on steeper slopes.



HABITAT ZONE 4 PERMACULTURE AND GARDENS

Cultivated

Celeste Fig Tree Asian Persimmon Red & White Mulberry Loquat Wonderful Pomegranate Asian Pear

Native Fruit Trees

Mexican Plum Eastern Persimmon, Texas Persimmon Possum Haw (bushy) Pecan Escarpment Cherry Pinion Pine

Farmers Trees

Honey Mesquite Honey Locust Eve's Necklace Fragrant Mimosa Cat Claw Acacia White Thorn Acacia Guajillo Acacia. * Areas with food and aesthetic plants, can serve an educational role about sustainability and envrionmental awareness.



HABITAT ZONE 5 FIELDS BUILDINGS AND PAVING


Trees Live Oak Pecan Post Oak Cedar elm American elm Sugar hackberry Sycamore Texas ash Eastern cottonwood Bur oak Shumard oak

Shrubs

Cenizo Agarita Wax myrtle Grasses/forbs Lindheirmer's muhly Pine muhly Gulf muhly Inland sea oats Bushy bluestem Upland switchgrass Quercus virginiana Carya illinoinensis Quercus margarettiae Ulmus crassifolia Ulmus americana Celtis laevigata Plantanus occidentalis Ulmus americana Populus deltoides Quercus macrocarpa Ouercus shumardii

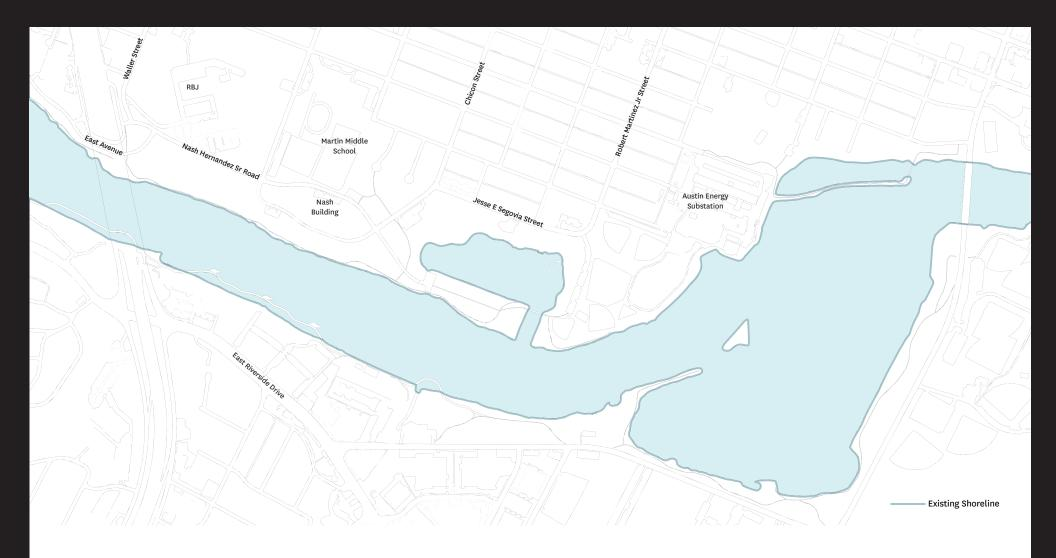
Leucophyllum frutescens Mahonia trifoliolata Morella cerifera

Muhlenbergia lindheimeri Muhlenbergia dubia Muhlenbergia capillaris Chasmanthium latifolium Andropogon glomeratus Panicum virgatum Areas with specific uses that include high foot traffic such as sports fields, gathering spaces and paved areas. Any non-native species used, including turf species, should not be invasive.



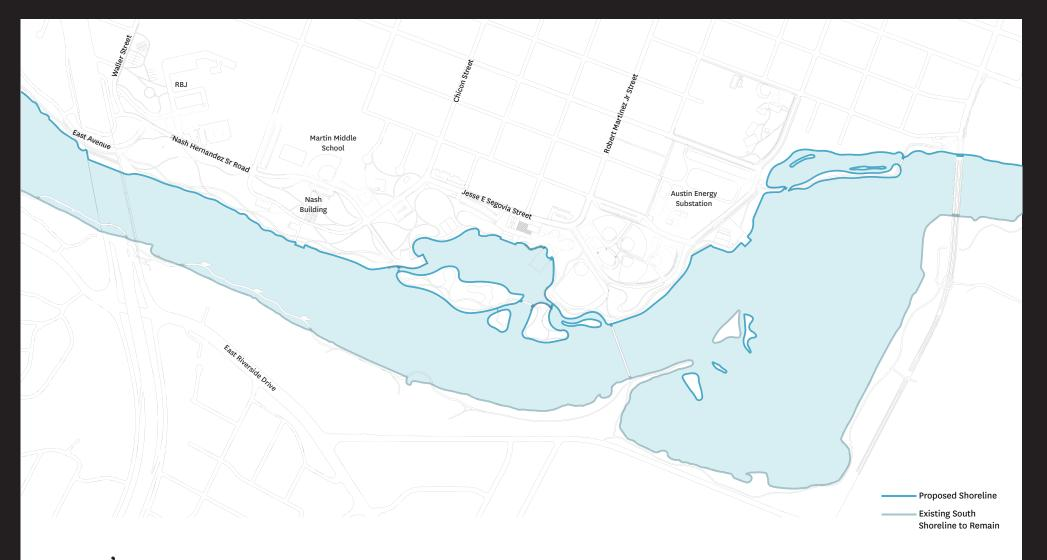
BEFORE





15,450' Existing Shoreline for Holly Shores

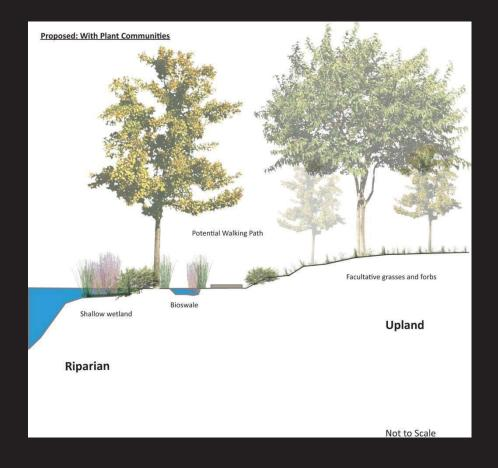
EXISTING SHORELINE WITHIN HOLLY SHORES



21,750' Reconfigured Shoreline for Holly Shores

PROPOSED SHORELINE WITHIN HOLLY SHORES

RIPARIAN SHORELINE SECTION



CELEBRATE LOCAL ART & HERITAGE

WOMEN

MEN

A A

PHASING PLAN



LEGEND

- A1. Austin Energy Connections & Fields C.
- A2. Park-Wide Improvements
- B. Festival Beach

- **Overall Park Improvements**
- D. Cooling Pond
- E. Metz Park

- F. Martin Park
- G. RBJ Center
- H. Bridge Connections

THE MASTER PLAN

