

City of Austin Historic Cemeteries Master Plan




Kim McKnight, MSHP
Presentation to the Open Space, Environment & Sustainability Committee of City Council
June 24, 2015





Process to Date

- Spring, 2012: Parks Board Working Group to identify issues and concerns
- Summer, 2013: 6 meetings to develop Scope of Work
- Fall, 2013: Request for Proposals issued
- March, 2014: Contract with AmaTerra Environmental executed
- 5 Community Meetings
 - April 30, 2014: Carver Branch Library
 - June 26, 2014: NW Recreation Center
 - August 23, 2014: Ruiz Branch Library
 - November 2, 2014: Zilker Botanical Garden
 - January 24, 2015: Carver Branch Library
- January 23-March 9, 2015: Draft Master Plan Posted to Website for Community Review
- Early April, 2015: Revised draft posted for Boards, Commissions & Council







Community Engagement

- 6 Scope of Work development meetings
- 5 public meetings
- Board and Commission process
- Media releases
- Monthly newsletters throughout entire process placed in libraries and recreation centers
- Email notices
- City website and project website
- Signage in Cemeteries
- Extensive outreach through more than 70 social media outlets
- Interviews with 25 Stakeholders
- Speak-up Austin Surveys: Programming and Burial Options
- Outreach targeted to Community Registry, Austin Neighborhoods Council, Save Austin's Cemeteries, Preservation Austin, African-American Cultural Heritage District







Historic Cemeteries Master Plan


Part I: Introduction

- 1. Introduction
- Natural, Historical, and Cultural Contexts

Part II: Cemetery Management Guidelines

- 3. General Management Guidelines
- 4. Oakwood Cemetery
- 5. Oakwood Cemetery Annex
- 6. Plummers Cemetery
- 7. Evergreen Cemetery
- 8. Austin Memorial Park Cemetery





Part III: Policy and Funding Recommendations

- 9. Regulations and Laws
- 10. Cemetery Oversight
- 11. Emergency Preparedness
- 12. Historic Designations
- 13. Grave Ornamentation
- 14. Funding and Revenue
- 15. Partnerships and Programs





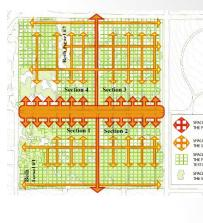
General & Individual Management Guidelines

- Rehabilitation—Preservation and protection
- Spatial Organization and Circulation
- Entrance and Access
- Vegetation, including trees
- Grave Markers, Plot Curbs, Plot Fencing
- Boundary fencing and screening
- Site Furnishings—Benches, Signs & Kiosks
- Drainage
- Buildings and Facilities
- Wayfinding and interpretation
- Visitor amenities
- Vulnerability
- Expansion



















Oakwood Cemetery (1839) and Oakwood Cemetery Annex (1914)




















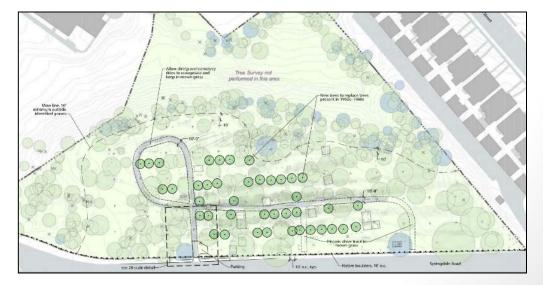
Plummers Cemetery (c. 1898)







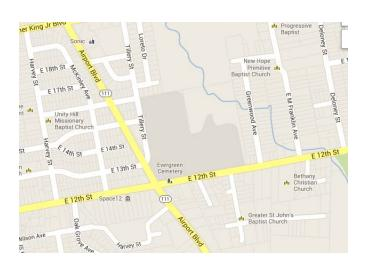








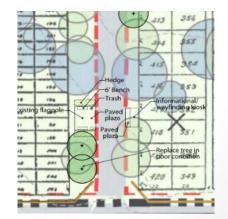
Evergreen Cemetery (1926)










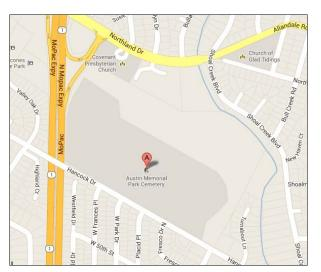







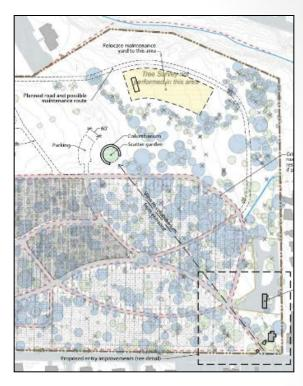


Austin Memorial Park Cemetery (1927)





















Historic Cemeteries Master Plan

Part III: Policy and Funding Recommendations

- 9. Regulations and Laws
- 10. Cemetery Oversight
- 11. Emergency Preparedness
- 12. Historic Designations
- 13. Grave Ornamentation
- 14. Funding and Revenue
- 15. Partnerships and Programs







Urban Forestry Board Additional Additional Recommendations

- Place the irrigation proposal for all cemeteries in Priority 1.
- Include in the General Maintenance Guidelines & each individual cemetery plan: Application of compost, mulch & supplemental watering of trees during periods of insufficient rainfall.
- No tree planting should be lower than Priority 2 in the plan.
- Change Page 402 of the Cemetery Master Plan, which speaks to care of "private trees" to care of "commemorative trees."

PARD concurs with the UFB recommendations and will incorporate the recommendations into the final revision of the Historic Cemeteries Master Plan.



Historic Landmark Commission Additional Recommendations

 Endorse the proposed Master Plan in accordance with the staff recommendation, which is to request that consideration be given towards the designation of Evergreen Cemetery, Plummers Cemetery, and Austin Memorial Park Cemetery as potential historic landmarks, and additionally, to consider including a map referenced in Citizen Communications.

PARD concurs with the staff recommendation and will document the recommendation and the map requested by a citizen in Appendix S: Board, Commission and City Council Actions.







Process Going Forward

Please note that the schedule is subject to change:

April: Briefings to Urban Forestry Board (UFB) & Historic

Landmark Commission (HLC)

May 11: RECOMMENDED by Land Facilities & Program Committee

May 18: RECOMMENDED by Historic Landmark Commission*

May 20: RECOMMENDED by Urban Forestry Board*

May 26: RECOMMENDED by Parks and Recreation Board

June 17: Presentation to Environmental Board

June 23: Presentation to Planning Commission

June 24: Open Space, Environment & Sustainability Committee

of the Austin City Council

Fall, 2015: Austin City Council



* Motion included supplemental recommendations that will be considered in final revision and implementation.



