

**New Ways To Get Moving** 

Justin Word, Director of Project Management Central Texas Regional Mobility Authority September 2, 2015



## 183 SOUTH PROJECT OVERVIEW

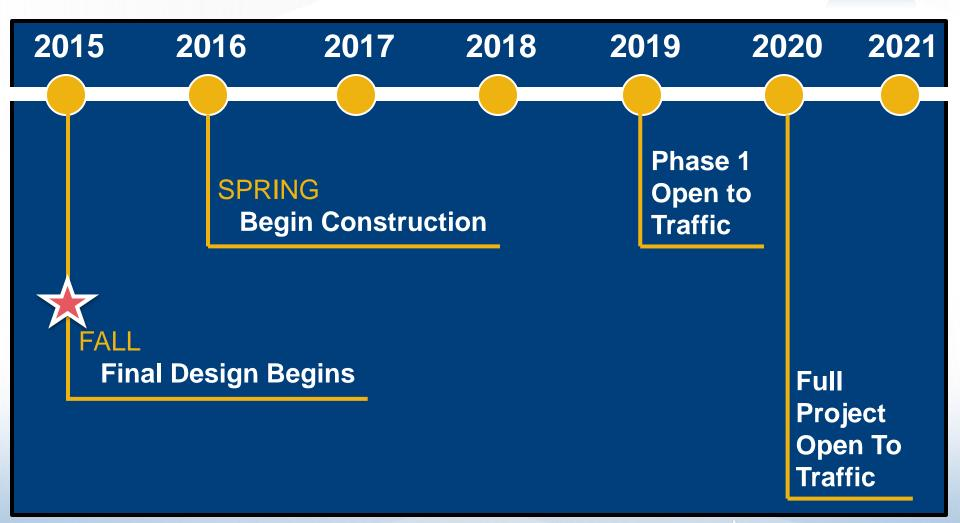


- Project Limits
  - US 290 to SH 71
- Project Length
  - 8 miles
- Developer Cost
  - \$582 million
- Construction Phasing
  - Phase 1 –
    US 290 to Bolm Road
  - Phase 2 –Bolm Road to SH 71



## ANTICIPATED PROJECT SCHEDULE





#### WHAT ARE WE BUILDING?



# A new tolled expressway with three lanes in each direction and three non-tolled general purpose lanes in each direction

## WHAT EXISTS TODAY





## WHAT WE ARE BUILDING







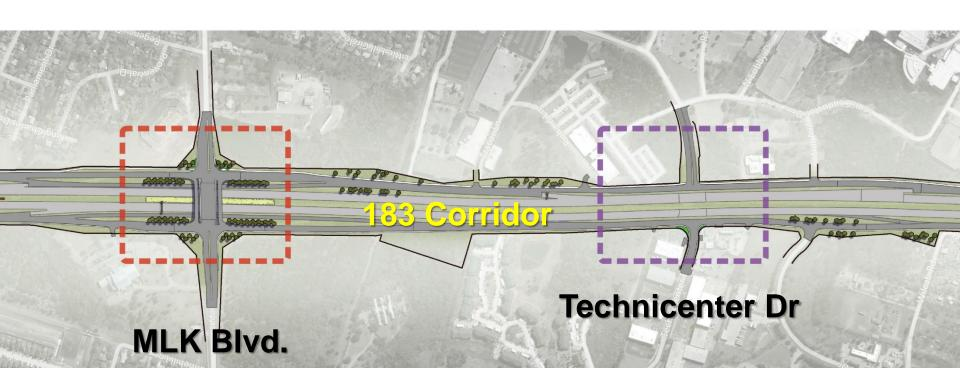




### CHANGE IS ON THE WAY



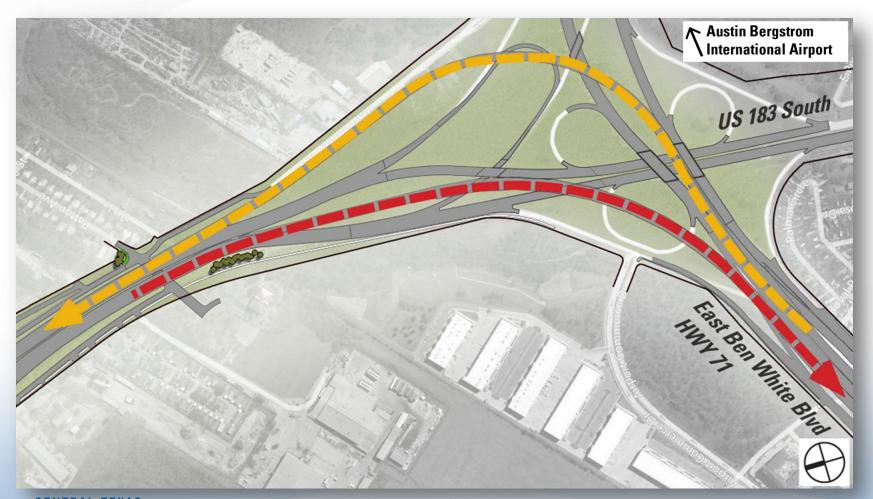
- Overpass Reconstruction: Springdale Road, MLK Boulevard, Airport Boulevard and Montopolis Drive
- Cross Street Removal: Technicenter Drive, Bolm Road,
  51st Street, and Vargas Street



## **IMPROVED ACCESS TO SH 71**



## Construction of flyovers ramps at SH 71



## BICYCLE AND PEDESTRIAN FACILITIES



- Mobility Authority's commitment to bicycle / pedestrian improvements
- Approx \$25 MM invested overall in 183 South



## RECREATIONAL IMPROVEMENTS



Trailhead at Colorado River

Approx \$1.5 MM invested in the Colorado River

**Trailhead** 



### VISUAL APPEARANCE



 Aesthetic enhancements are a major element of the project



- Bridges and concrete structures will have unique design
- Significant landscaping will be added to all major intersection



### KEEPING THE COMMUNITY INFORMED

 The Mobility Authority will use a number of tools to keep residents and drivers informed about project progress and travel impacts

- Twitter
- Website
- 24/7 Project Hotline
- Email/Text Alerts
- E-newsletter
- Dedicated
  Outreach Staff



### PROJECT PARTNERS













The Mobility Authority works with our local project partners to implement transportation solutions, especially the Texas Department of Transportation and the City of Austin

