183 South Project

New Ways To Get Moving

Justin Word, Director of Project Management Central Texas Regional Mobility Authority September 2, 2015

183 SOUTH PROJECT OVERVIEW

- Project Limits
 - US 290 to SH 71
- Project Length
 - 8 miles
- Developer Cost
 - \$582 million
- Construction Phasing
 - Phase 1 –

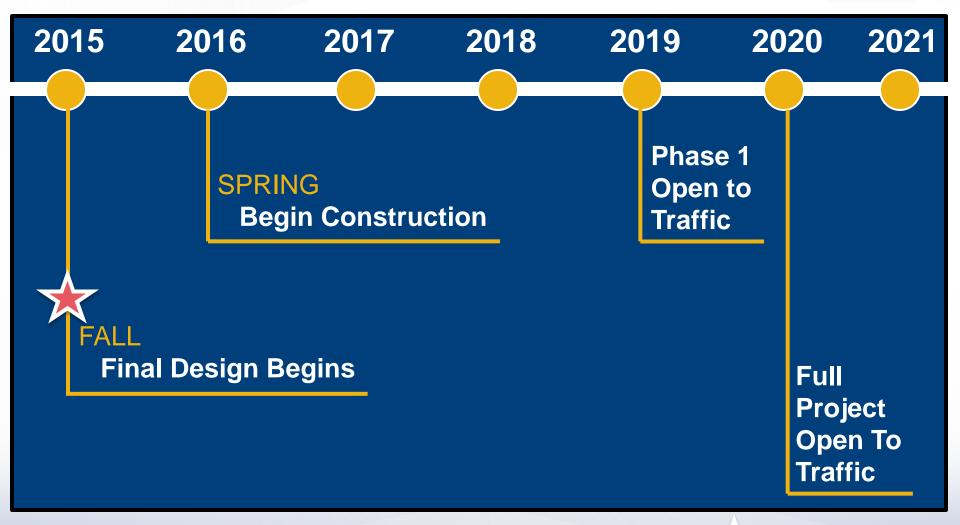
US 290 to Bolm Road

Phase 2 –

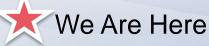
Bolm Road to SH 71



ANTICIPATED PROJECT SCHEDULE



CENTRAL TEXAS Regional Mobility Authority



2



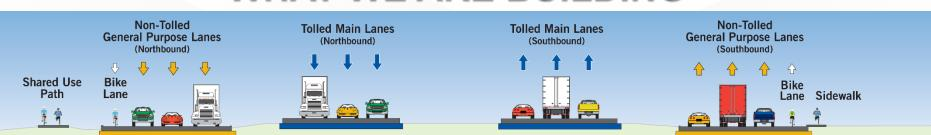
A new tolled expressway with three lanes in each direction and three non-tolled general purpose lanes in each direction

WHAT EXISTS TODAY





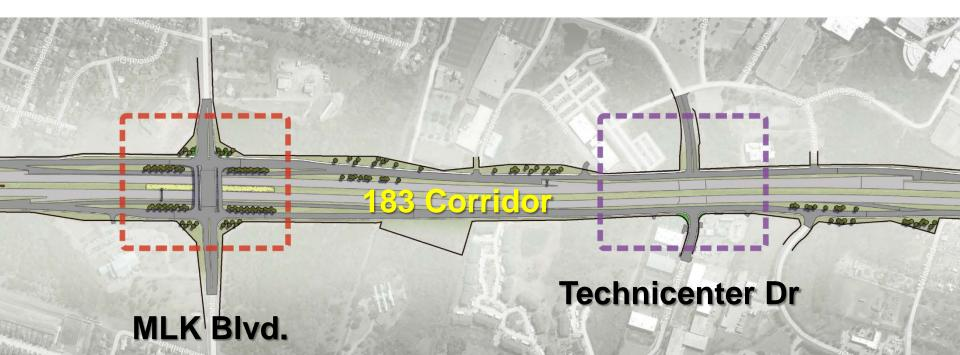
WHAT WE ARE BUILDING



CHANGE IS ON THE WAY



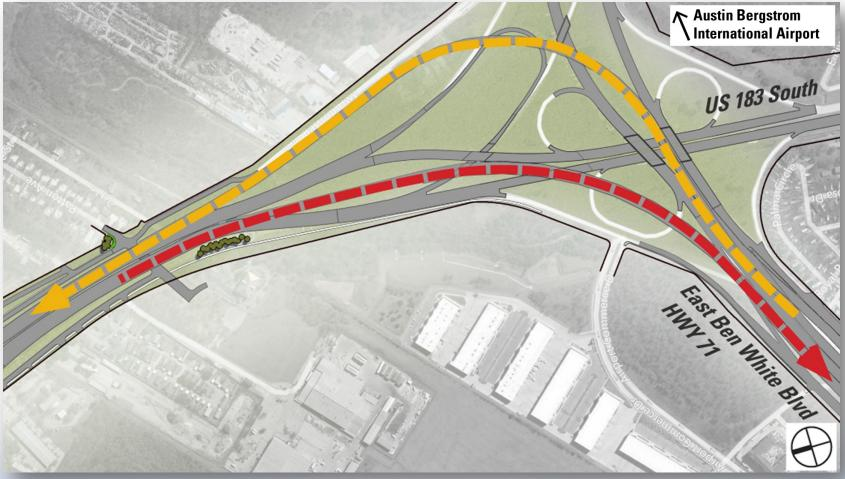
- Overpass Reconstruction: Springdale Road, MLK Boulevard, Airport Boulevard and Montopolis Drive
- Cross Street Removal: Technicenter Drive, Bolm Road, 51st Street, and Vargas Street



IMPROVED ACCESS TO SH 71



Construction of flyovers ramps at SH 71



BICYCLE AND PEDESTRIAN FACILITIES

 Mobility Authority's commitment to bicycle / pedestrian improvements
 Approx \$25 MM invested overall in 183 South



RECREATIONAL IMPROVEMENTS

Trailhead at Colorado River

Approx \$1.5 MM invested in the Colorado River Trailhead



VISUAL APPEARANCE

 Aesthetic enhancements are a major element of the project



- Bridges and concrete structures will have unique design
- Significant landscaping will be added to all major intersection



KEEPING THE COMMUNITY INFORMED

- The Mobility Authority will use a number of tools to keep residents and drivers informed about project progress and travel impacts
 - Twitter
 - Website
 - 24/7 Project Hotline
 - Email/Text Alerts
 - E-newsletter
- Dedicated
 Outreach Staff



VISIT US AT WWW.183SOUTH.COM

PROJECT PARTNERS



The Mobility Authority works with our local project partners to implement transportation solutions, especially the Texas Department of Transportation and the City of Austin



CENTRAL TEXAS Regional Mobility Authority

QUESTIONS?