Item C-05 1 of 8

ZONING CHANGE REVIEW SHEET

<u>CASE</u>: C14-2016-0102 – 3906 Pearce Road <u>Z.A.P. DATE</u>: October 18, 2016

ADDRESS: 3906 Pearce Road

DISTRICT AREA: 10

OWNER/APPLICANT: Luxor Custom Homes/Blair Drenner

AGENT: Luxor Custom Homes (Denise Ferry)

ZONING FROM: DR **TO:** SF-1 **AREA:** 3.096 acres (133,861sq. ft.)

SUMMARY STAFF RECOMMENDATION:

Staff recommends Single Family Residence Large Lot-Conditional Overlay (SF-1-CO) combined district zoning.

The Conditional Overlay will make a bed and breakfast use conditional.

ZONING AND PLATTING COMMISSION RECOMMENDATION:

October 18, 2016;

DEPARTMENT COMMENTS

The subject property is an unplatted lot located adjacent to the Greenshores Subdivision on the north side of Lake Austin in west Austin. The property is currently developed with a two-story single family structure. The property backs to Emma Long Metropolitan Park and is adjacent to 3900 Pearce Road (C14-2016-0102).

The property was annexed into the City of Austin on November 15, 1985 and given DR zoning. SF-1 allows lot sizes a minimum of 10,000 SF and would be further restricted because of watershed requirements. Greenshores is characterized by large residential single family homes on a mix of lots sizes that are approximately one-half acre to over one acre lots along the Lake Austin.

As the current pattern of zoning is primarily SF-1 with a few RR lots, the request for SF-1 district zoning is both consistent and compatible with adjacent properties, Staff supports the request for SF-1 district zoning with a condition to make bed and breakfast use conditional.

<u>ISSUES</u>: Neighbors have expressed concerns regarding past short term rental activities at the adjacent 3900 Pearce Road property and the possibility of a Bed and Breakfast use. The surrounding properties do not have a similar restriction, however, based on issues relayed by neighbors, staff feels going through the conditional use permit process will allow the use if it is warranted.

Item C-05 2 of 8

EXISTING ZONING AND LAND USES:

	ZONING	LAND USES
Site	RR	Residential
North	P & DR	Park & Residential
South	SF-1	Residential
East	SF-1	Residential
West	P	Park

NEIGHBORHOOD PLANNING AREA: N/A **TIA:** Not required.

WATERSHED: Lake Austin DESIRED DEVELOPMENT ZONE: No

CAPITOL VIEW CORRIDOR: No HILL COUNTRY ROADWAY: No

NEIGHBORHOOD ORGANIZATIONS:

Community Registry Name

Long Canyon Homeowners Association

Greenshores on Lake Austin Property Owners Assn

Save Our Springs Alliance

Preservation Austin

Austin Neighborhoods Council

The Real Estate Council of Austin, Inc.

Austin Heritage Tree Foundation

Friends of Austin Neighborhoods

Sierra Club, Austin Regional Group

SEL Texas

Bike Austin

Lake Austin Collective

Canyon Creek HOA

Glenlake Neighborhood Assn

Steiner Ranch Community Assn

2222 Coalition of Neighborhood Assns

Austin City Park Neighborhood Assn

Long Canyon Phase II & III HOA

Austin Independent School District

SCHOOLS: Highland Park Elementary, Lamar Middle School, McCallum High School

RELATED CASES:

NUMBER	REQUEST	COMMISSION	CITY COUNCIL
C14-2007-	DR to RR	11/20/2007 – Apvd RR	12/13/2007 – Apvd RR
0213 - 3900			
Pearce Road			

Item C-05 3 of 8

NUMBER	REQUEST	COMMISSION	CITY COUNCIL
C14-00-2168	DR to LA	09/12/00 Apvd LA	10/12/00 Apvd LA on 1st Reading
7100			11/02/00 Apvd LA on 2 nd &3 rd
Greenshores			
Dr.			
C14-99-0131	LA to SF-2	11/09/99 Apvd SF-2	12/09/99 Apvd SF-2
2103 Manana		_	_
C14-94-0031	LA to SF-2	03/22/94 – Apvd SF-2	4/21/94 – Apvd SF-2
2107 Manana		_	_
St.			

ABUTTING STREETS:

Name	ROW	Pavement	Classification	Sidewalks	Bike Route	Capital Metro (within ¼ mile)
Pearce Road	58 ft.	24 ft.	Local	No	No	No

CITY COUNCIL DATE: ACTION:

Scheduled for November 10, 2016;

ORDINANCE READINGS:

ORDINANCE NUMBER:

CASE MANAGER: Andrew Moore **PHONE:** 512-974-7604

EMAIL: andrew.moore@austintexas.gov

Item C-05 4 of 8

STAFF RECOMMENDATION

Staff recommends Single Family Residence Large Lot – Conditional Overlay (SF-1-CO) combined district zoning.

BASIS FOR RECOMMENDATION

- 1. The proposed zoning should be consistent with the purpose statement of the district sought.
- 2. Zoning changes should promote compatibility with adjacent and nearby uses.
- 3. Zoning should be consistent with approved and existing residential densities.
- 4. Granting of the request should result in an equal treatment of similarly situated properties.

The Single Family Residence Large Lot (SF-1) zoning district is appropriate for a low density single family residential use on a lot that is a minimum of 10,000 square feet. The subject property meets the lot size requirement. The proposed zoning change and use will mirror that of the surrounding properties and are therefore compatible. For these reasons, Staff is recommending SF-1-CO combined district zoning for this property. The conditional overlay will prohibit a bed and breakfast use.

Comprehensive Planning – Kathleen Fox, 512-974-7877 DR to SF-1 (Large Lot)

This zoning case is located on the west side of Pearce Road, and contains a large single family house situated on a 3.096 acre parcel. This property is not located within the boundaries of a neighborhood planning area. Surrounding land uses include single family houses to the north, south, and east, and the Emma Long Metropolitan Park to the west. There are no public sidewalks or public transit stops located in the area. The request is to obtain single family zoning for the existing use.

Imagine Austin

The comparative scale of the site relative to adjacent large lot residential uses in the area, as well as the site not being located along an Activity Corridor or within an Activity Center, falls below the scope of Imagine Austin, which is broad in scope, and consequently the plan is neutral on the proposed rezoning.

Environmental – Mike McDougal, 512-974-6380

- 1. The site is not located over the Edwards Aquifer Recharge Zone. The site is in the Hog Pen Creek Watershed and the Lake Austin Watershed of the Colorado River Basin, which are classified as Water Supply Rural Watersheds by Chapter 25-8 of the City's Land Development Code. It is in the Drinking Water Protection Zone.
- 2. Under the current watershed regulations, development or redevelopment on this site will be subject to the following impervious cover limits:

Development Classification	% of Net Site	% NSA with	Allowable Density
	Area	Transfers	
One or Two Family	n/a	n/a	1 unit/2 acres net site
Residential			area
Multifamily Residential	20%	25%	n/a
Commercial	20%	25%	n/a

Single family or duplex development within a Water Quality Transition Zone may not exceed a density of one unit per three acres, exclusive of land within a 100-year floodplain.

- 3. According to floodplain maps there is no floodplain within or adjacent to the project location.
- 4. Standard landscaping and tree protection will be required in accordance with LDC 25-2 and 25-8 for all development and/or redevelopment.
- 5. Numerous trees will likely be impacted with a proposed development associated with this rezoning case. Please be aware that an approved rezoning status does not eliminate a proposed development's requirements to meet the intent of the tree ordinances. If further explanation or specificity is needed, please contact the City Arborist at 974-1876. At this time, site specific information is unavailable regarding other vegetation, areas of steep slope, or other environmental features such as bluffs, springs, canyon rimrock, caves, sinkholes, and wetlands.
- 6. Under current watershed regulations, development or redevelopment requires water quality control with increased capture volume and control of the 2 year storm on site.
- 7. At this time, no information has been provided as to whether this property has any preexisting approvals that preempt current water quality or Code requirements.

Transportation, Leo Xu, 512-974-2881

- TR1. FYI, additional right-of-way maybe required at the time of subdivision and/or site plan.
- TR2. FYI, Chad Crager, Urban Trails, Public Works Department and Nathan Wilkes, Bicycle Program, Austin Transportation Department may provide additional comments regarding bicycle and pedestrian connectivity per the Council Resolution No. 20130620-056.
- TR3. FYI, a traffic impact analysis was not required for this case because the traffic generated by the proposed zoning does not exceed the threshold of 2,000 vehicle trips per day. [LDC, 25-6-113]
- TR4. Existing Street Characteristics:

Name	ROW	Pavement	Classification	Sidewalks	Bike Route	Capital Metro (within ¹ / ₄ mile)
Pearce Road	58'	24'	Local	No	No	No

Item C-05 6 of 8

Water and Wastewater

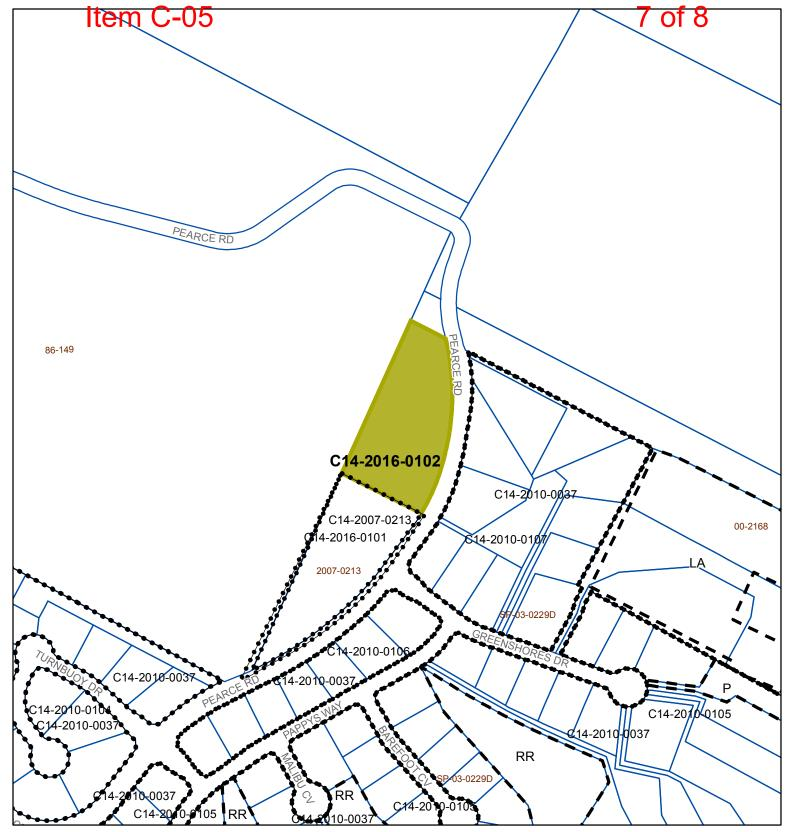
WW1. The landowner intends to serve the site with City of Austin water and wastewater utilities. The landowner, at own expense, will be responsible for providing any water and wastewater utility improvements, offsite main extensions, utility relocations and or abandonments required by the land use. The water and wastewater utility plan must be reviewed and approved by the Austin Water Utility for compliance with City criteria and suitability for operation and maintenance. Depending on the development plans submitted, water and or wastewater service extension requests may be required. All water and wastewater construction must be inspected by the City of Austin. The landowner must pay the City inspection fee with the utility construction. The landowner must pay the tap and impact fee once the landowner makes an application for a City of Austin water and wastewater utility tap permit.

Storm Water Detention

At the time a final subdivision plat, subdivision construction plans, or site plan is submitted, the developer must demonstrate that the proposed development will not result in additional identifiable flooding of other property. Any increase in storm water runoff will be mitigated through on-site storm water detention ponds, or participation in the City of Austin Regional Storm water Management Program if available.

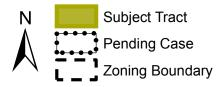
Site Plan and Compatibility Standards – Katie Wettick, 512-974-3529

SP 1. Site plans will be required for any new development other than single-family or duplex residential.





Case#: C14-2016-0102





1 " = 300 '

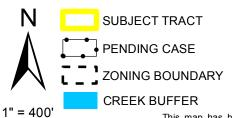
This product is for informational purposes and may not have been prepared for or be suitable for legal, engineering, or surveying purposes. It does not represent an on-the-ground survey and represents only the approximate relative location of property boundaries.



Created: 9/20/2016

This product has been produced by the Planning and Zoning Department for the sole purpose of geographic reference. No warranty is made by the City of Austin regarding specific accuracy or completeness.





ZONING

ZONING CASE#: C14-2016-0102 LOCATION: 3906 PEARCE RD. SUBJECT AREA: 3.096 ACRES

GRID: E29

MANAGER: ANDREW MOORE



This map has been produced by the Communications Technology Management Dept. on behalf of the Planning Development Review Dept. for the sole purpose of geographic reference. No warranty is made by the City of Austin regarding specific accuracy or completeness.