

Travis County Transportation and Natural Resources
March 6, 2017

#### Overview

# Travis County's 1<sup>st</sup> Local, Long Range Transportation Plan (under development)

- Identify today's transportation needs and solutions
- Incorporate future options and choices
- Multi-modal Plan (roads, transit, bike/ped)
  - ➤ Identify & prioritize projects in the <u>unincorporated area</u>
  - ➤ Provide comprehensive transportation overview for entire County (including plans within 21 cities in the county)
  - ➤ Guide the County's transportation investments
- Plan for 10-year increments: 2025, 2035 and 2045

#### Plan Development Schedule



# Phase 1 September – December 2016 Public Engagement

We Are All Ears! – We are engaging the public to share background information and gather input on current needs, priorities, and future options.

Phase 2
January - December 2017
Plan Development

We will blend technical data with public input to develop a Draft Plan. We will share the Plan and again engage the public to get feedback.

Phase 3
January – March 2018
Plan Revisions and Adoption

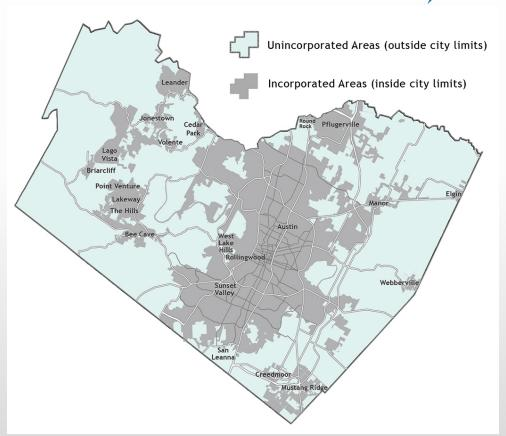
We will take what we heard from the public and other transportation partners to refine the Plan and present it to Commissioners Court for adoption.

# Phase I Public Engagement Goals

- Create public awareness
- Provide an open and transparent process
- Provide a variety of accessible opportunities and options for participants to get involved
- Focus on reaching the public where they already gather
- Gather input on transportation priorities, options, and preferences
- Obtain input from geographically and demographically diverse set of participants
- Provide engaging interactions that facilitate collecting the most valuable input

#### **Planning Considerations**

- Serve resident needs and priorities
- Plan for unincorporated areas
- Direct future development & growth
- Identify funding
- Protect natural resources
- Protect economic vitality
- Enhance Quality of Life



Current population estimates indicate 18% live outside of city limits and 82% live within city limits.

#### **Planning Considerations**

#### How many options do you have to get around? What options should be prioritized?



Options Available Today



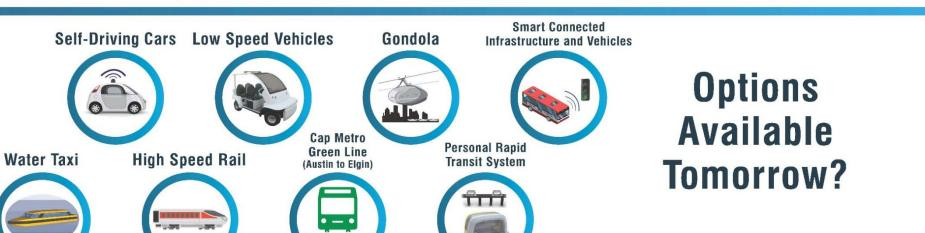




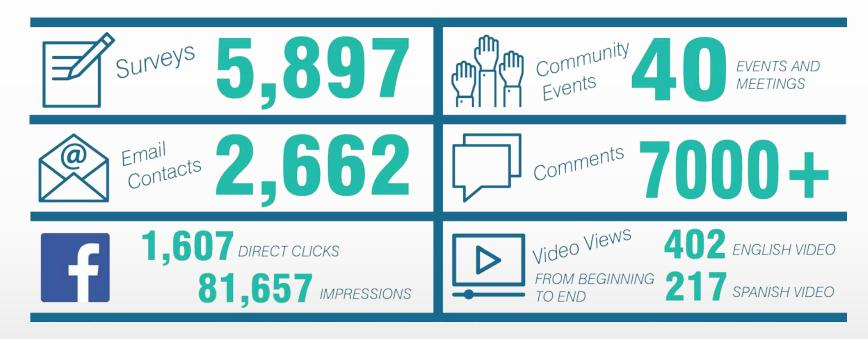




Trails / Geenways



## Public Engagement – Sept. to Dec. 2016





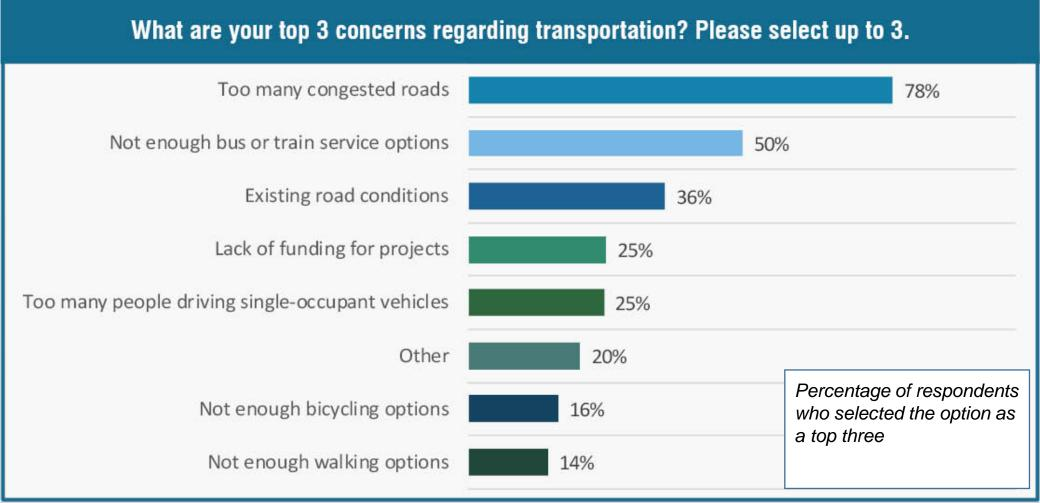




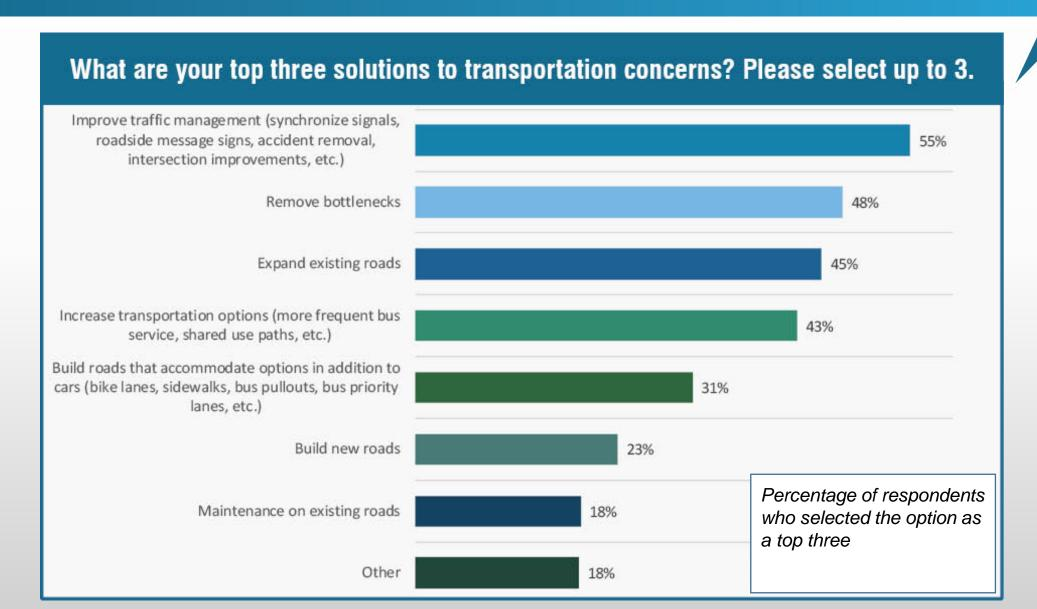








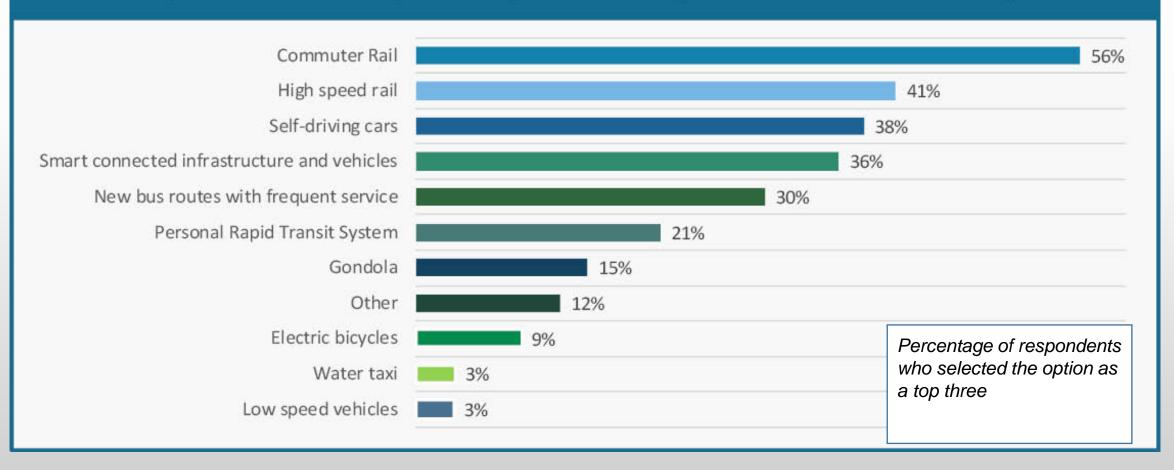
# Survey Results



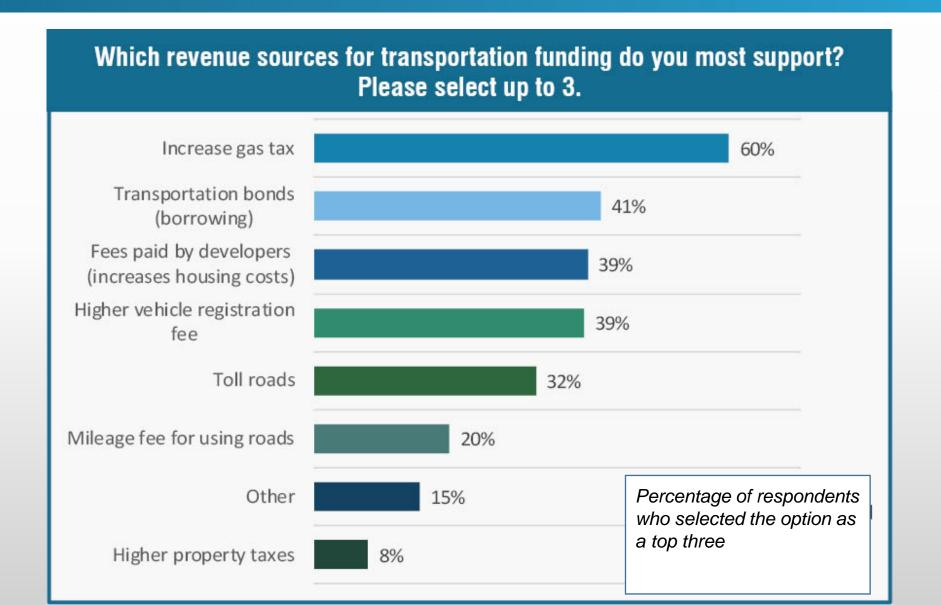
## **Survey Results**



#### What potential future transportation options interest you the most? Please select up to 3.

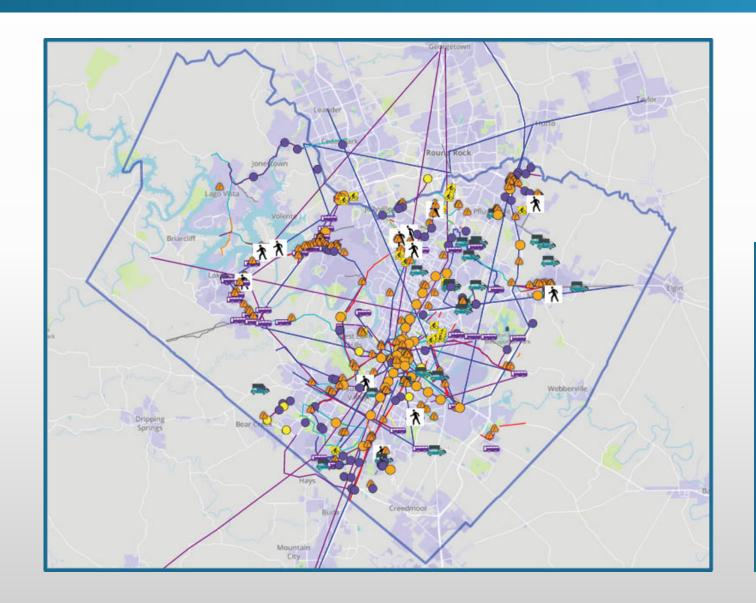


# Survey Results



# Wikimapping – 582 Comments







#### Focus Groups – Common Themes



- More and Better Rail Opportunities
- Need more Access and Improvements to Transportation (Bus and Transit Service)
- More Specialized Services Ride Share, Drive A Senior, Paratransit, Increased Bus Hours to Airport
- Cost of Transportation Influences Lifestyles, Health, Quality of Life and Creates Isolationism

## Next Steps



- Continue Evaluating Public Input and Comments
- Development of Draft Transportation Plan (Continue to Inform and Receive Comments from Public) - 2017
- Provide Draft Plan to the Public for Review, Comments and Feedback - Late 2017
- Refine and Finalize the Transportation Plan Early 2018
- Court Adoption Summer 2018

#### Get Involved!

We are always looking for input and welcome you to share input!

Website: <a href="https://www.traviscountytx.gov/transportationplan">www.traviscountytx.gov/transportationplan</a>

Spanish Website: <a href="https://www.traviscountytx.gov/tpespanol">www.traviscountytx.gov/tpespanol</a>

Email Address: <a href="mailto:tctranplan@traviscountytx.gov">tctranplan@traviscountytx.gov</a>

**Phone Number:** 512-854-7664