

Making Wise Choicesthings to consider

- Dam/Reservoir
- Aerial View
- Water Rights
- Downstream Impact
- Condition of River
- Public Sentiment
- Opposition from Public Jurisdictions
- Other Considerations

Dam/Reservoir

20' high in-channel

Nine-mile long reservoir covering 109 acres

Extends to existing weir owned by the Leonard Family

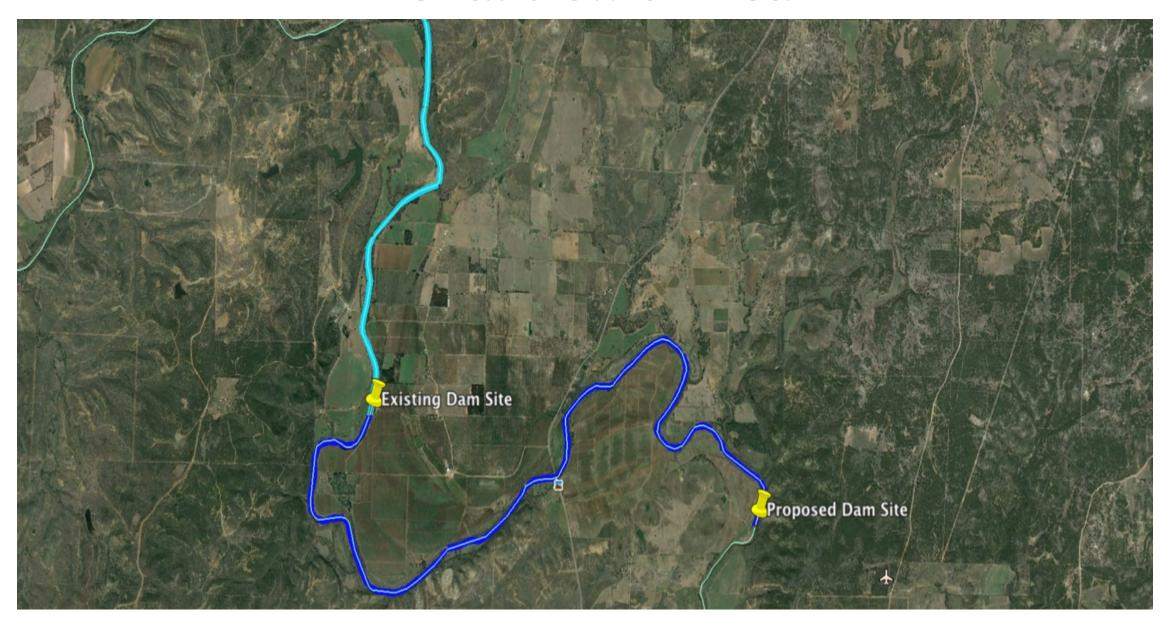
Combined length of existing and proposed reservoir 12-15 miles

Provides private lake

Creates 1000 acre-feet impoundment

More than 550 acre-feet evaporate annually

Aerial View of Area




Water Rights

- ► Leonards own 5,632 acre-feet of water rights in this area
- ► They own an in-channel weir with an authorization of 24 acre-feet
- ► They own seven off-channel reservoirs with total capacity of 298 acre-feet
- ► TCEQ report states Leonards took 2873 acre-feet in 2013—about half their water rights.
- If they had a dam, they could likely take much more.
- ► In addition, adjacent landowners and City of Goldthwaite could take about 4000 acre-feet


Downstream Impact

► All told, the Leonards, the 11 adjacent landowners and the City of Goldthwaite could take enough water to fill about 40% of Lake Austin!

Existing Reservoir



Downstream from Existing Weir



Public Sentiment

▶ 350+ people commented on the TCEQ's web site. Almost all opposed the dam.

▶ 1000+ people signed a petition opposing the dam.

► At the public meeting held by TCEQ in September 2015, about 150 spoke against the dam.

Opposition from Public Jurisdictions

- **▶**Burnet County
- **Lampasas County**
- Llano County
- ► San Saba County
- **▶**City of Lampasas
- **▶**City of Lometa
- ...and others oppose the dam!

Other Considerations

- Problems with the TCEQ Technical Memos
 - ► Location of the gauge measuring flows into the proposed reservoir 23 miles downstream AND below the confluence of the San Saba River.
 - Inadequate analysis of effect on water quality
 - ► Lack of information about the Leonard's conservation practices
- ► The Mussels
- Colorado Bend State Park
- Concerns expressed by
 - ► Texas Parks and Wildlife
 - Central Texas Water Coalition
 - ► LCRA
 - City of Austin