Item	#	82
P&Z	D	ept

		~	
ORI	INA	NCE	N()

AN ORDINANCE REZONING AND CHANGING THE ZONING MAP FOR THE PROPERTY LOCATED AT 3212 EAST CESAR CHAVEZ AND 111 TILLERY STREET IN THE GOVALLE NEIGHBORHOOD PLAN AREA FROM GENERAL **COMMERCIAL SERVICES-CONDITIONAL** OVERLAY-NEIGHBORHOOD PLAN (CS-CO-NP) COMBINING DISTRICT AND LIMITED INDUSTRIAL SERVICES-CONDITIONAL OVERLAY-NEIGHBORHOOD PLAN (LI-CO-NP) COMBINING DISTRICT TO MULTIFAMILY RESIDENCE HIGHEST DENSITY-CONDITIONAL **OVERLAY-NEIGHBORHOOD PLAN** (MF-6-CO-NP) COMBINING DISTRICT FOR TRACT A AND FROM LIMITED INDUSTRIAL SERVICES-CONDITIONAL OVERLAY-NEIGHBORHOOD PLAN (LI-CO-NP) COMBINING DISTRICT TO GENERAL COMMERCIAL SERVICES-MIXED USE-CONDITIONAL OVERLAY-NEIGHBORHOOD PLAN (CS-MU-CO-NP) COMBINING DISTRICT FOR TRACT B.

BE IT ORDAINED BY THE CITY COUNCIL OF THE CITY OF AUSTIN:

PART 1. The zoning map established by Section 25-2-191 of the City Code is amended to change the base district from general commercial services-conditional overlay-neighborhood plan (CS-CO-NP) combining district and limited industrial services-conditional overlay-neighborhood plan (LI-CO-NP) combining district to multifamily residence highest density-conditional overlay-neighborhood plan (MF-6-CO-NP) combining district for Tract A and from limited industrial services-conditional overlay-neighborhood plan (LI-CO-NP) combining district to general commercial services-mixed use-conditional overlay-neighborhood plan (CS-MU-CO-NP) combining district for Tract B on the property described in Zoning Case No. C14-2016-0079, on file at the Planning and Zoning Department, as follows:

Tract A:

3

5

6

8

9

10

11

12

13

14

15 16

1718

19

20

21

22

23

25

26

27

28 29 30

31

32

33

34

35

36

37

38

39

3.4806 acres (151,616 square feet), being a portion of Lots 9 and 10, Block 1 of the unrecorded plat of the E.H. Deets, et al. Estate, recorded in Volume 102, Page 277 of the Deed Records of Travis County, Texas, and being out of Outlots 15 and 16, Division "O" of the Government Outlots adjoining the Original City of Austin, and being all of a called 3.124 acre tract conveyed to Painter Enterprises, Inc., in Volume 11354, Page 923, of the Real Property Records of Travis County, Texas, and a portion of Lot 9 conveyed to Hector Barrios and Sandra Sandoval in Document No. 2000107171 of the Official Public Records of Travis County, Texas and being a portion of said Lot 9 conveyed to James A. Gomez in Volume 13279,

Page 813, of the Real Property Records of Travis County, Texas, said 3.4806 acres more particularly described by metes and bounds in **Exhibit "A"** incorporated into this ordinance, and;

Tract B:

0.1030 acre (4,487 square feet), being out of and a part of Lot 10, Block 1 of the unrecorded plat of the E.H. Deets, et al. Estate, recorded in Volume 102, Page 277, of the Deed Records of Travis County, Texas, and being out of Outlots 15 and 16, Division "O" of the Government Outlots adjoining the Original City of Austin, and out of and a part of a called 3.124 acre tract conveyed to Painter Enterprises, Inc., in Volume 11354, Page 923, of the Real Property Records of Travis County, Texas, said 0.1030 acre being more particularly described by metes and bounds in **Exhibit "B"** incorporated into this ordinance (cumulatively referred to as the "Property"),

locally known as 3212 East Cesar Chavez and 111 Tillery Street in the City of Austin, Travis County, Texas, generally identified in the map attached as **Exhibit "C**".

PART 2. The Property within the boundaries of the conditional overlay combining district established by this ordinance is subject to the following conditions:

- A. Height restrictions on the Property apply as follows.
 - 1. The maximum height of a building or structure on Tract A is limited to no more than 2 stories or 30 feet for the portion of the property located immediately adjacent to Tillery Street, extending along the entire frontage of Tillery Street and 40 feet eastward, measured from the westernmost property line.
 - 2. The maximum height of a building or structure on the remainder of the property is limited to no more than 75 feet.
- B. The following uses are prohibited uses for Tract B:

Adult-oriented businesses Kennels
Residential Treatment Campground
Pawn shop services Vehicle storage

EXHIBIT "____"

TRACTA

Legal Description

BEING A DESCRIPTION OF A TRACT OF LAND CONTAINING 3.4806 ACRES (151,616 SQUARE FEET), BEING A PORTION OF LOTS 9 AND 10, BLOCK 1 OF THE UNRECORDED PLAT OF THE E.H. DEETS ET AL. ESTATE RECORDED IN VOLUME 102, PAGE 277 OF THE DEED RECORDS OF TRAVIS COUNTY, TEXAS (D.R.T.C.T.), AND BEING OUT OF OUTLOTS 15 AND 16, DIVISION "O" OF THE GOVERNMENT OUTLOTS ADJOINING THE ORIGINAL CITY OF AUSTIN, AND BEING ALL OF A CALLED 3.124 ACRE TRACT CONVEYED TO PAINTER ENTERPRISES, INC., IN VOLUME 11354, PAGE 923 OF THE REAL PROPERTY RECORDS OF TRAVIS COUNTY, TEXAS (R.P.R.T.C.T.), AND A PORTION OF LOT 9 CONVEYED TO HECTOR BARRIOS AND SANDRA SANDOVAL IN DOCUMENT NO. 2000107171 OF THE OFFICIAL PUBLIC RECORDS OF TRAVIS COUNTY, TEXAS (O.P.R.T.C.T.), AND BEING A PORTION OF SAID LOT 9 CONVEYED TO JAMES A. GOMEZ IN VOLUME 13279, PAGE 813 OF THE (R.P.R.T.C.T.), SAID 3.4806 ACRES BEING MORE PARTICULARLY DESCRIBED BY METES AND BOUNDS AS FOLLOWS:



PO Box 90876 Austin, TX 78709 512.554.3371 jward@4wardls.com

BEGINNING, at a 1/2-inch iron rod with "RPLS 4324" cap found in the north right-of-way line of East Cesar Chavez Street (100' right-of-way), and being at the southwest corner of a called 0.929 acre tract (described as Tract One, more particularly described by metes and bounds in Volume 9444, Page 382 (R.P.R.T.C.T.)) conveyed to the Kurtz/Zirkelbach Lifetime Trust in Document #200700940 of the Official Public Records of Travis County, Texas (O.P.R.T.C.T.), and being the southeast corner of said Painter tract, for the southeast corner and POINT OF BEGINNING hereof, from which a 1/2-inch iron pipe found in the north right-of-way line of said East Cesar Chavez Street, and being at the southwest corner of a called 2.50 acre tract (described as Tract Two, more particularly described by metes and bounds in Volume 1317, Page 11 (D.R.T.C.T.)) also conveyed to the Kurtz/Zirkelbach Lifetime Trust in said Document #200700940 (O.P.R.T.C.T.), and being the southeast corner of said Kurtz/Zirkelbach Tract One bears, N83°34'06"E, a distance of 95.39 feet;

THENCE, with the north right-of-way line of said East Cesar Chavez Street and the south line of said Painter tract, the following two (2) courses distances:

- 1) S83°37'20"W, a distance of 112.54 feet to a mag nail with "Ward-5811" washer set for an angle point hereof, and
- 2) S86°04'20"W, a distance of 15.77 feet to a mag nail with "Ward-5811" washer set for an angle point hereof, said point being at the intersection of the north right-of-way line of said East Cesar Chavez Street with the north right-of-way line of East 2nd Street (60' right-of-way), and being the east corner of a called 0.16 acre tract (described as a save and except tract to the City of Austin in Volume 3826, Page 1500 (D.R.T.C.T.), and being an angle point in the south line of said Painter tract;

THENCE, with the north right-of-way line of said East 2nd Street and the south line of said Painter tract, and in part with the north line of said 0.16 acre right-of-way tract, along the arc of a curve to the right, having a radius of 470.13 feet, passing at an arc length of 65.67 feet, a 1/2-inch iron rod found at the northwest corner of said 0.16 acre right-of-way tract, and continuing for a total arc length of 73.43 feet, and whose chord bears N74°59'12"W, a distance of 73.35 feet to a 1/2-inch iron rod found for the southwest corner hereof, said point being at the southeast corner of a called 0.255 acre tract conveyed to Tillery 105, LLC, in Document #2016004129 (O.P.R.T.C.T.), and being the southwest corner of said Painter tract, from which a 1/2-inch iron rod with aluminum cap stamped "Holt-Carson" found bears, N58°50'04"W, a distance of 0.71 feet, and also from which, a 1/2-inch iron rod with aluminum cap stamped "Holt-Carson" found at the intersection of the east right-of-way line of Tillery Street (60' right-of-way) with the north right-of-way line of said East 2nd Street, and being the southwest corner of said Tillery 105 tract bears, 128.40 feet along the arc of a curve to the right, having a radius of 470.13 feet, and whose chord bears N62°55'36"W, a distance of 128.01 feet;

EXHIBIT A

THENCE, leaving the north right-of-way line of said East 2nd Street, with the common line of said Tillery 105 tract and said Painter tract, N20°04'18"E, a distance of 91.21 feet to a 1/2-inch iron rod with "Ward-5811" cap set for an exterior ell-corner hereof, said point being in the south line of a called 0.16 acre tract conveyed to James A. Gomez in Volume 13279, Page 813 (R.P.R.T.C.T.), and being the northeast corner of said Tillery 105 tract, and being an exterior ell-corner of said Painter tract;

THENCE, with the common line of said Gomez tract and said Painter tract, N69°09'56"W, a distance of 131.77 to a calculated point in the west right-of-way line of Tillery Street (60 feet wide right-of-way), being the northwest corner of said called Tillery 105 tract and the southwest corner of said Gomez tract;

THENCE, with the west right-of-way line of said Tillery Street and the east line of said Gomez tract, N20°31'11"E, a distance of 49.80 feet to an iron rod with cap marked "Tritech" found for the northwest corner of said Gomez tract and the southwest corner of a tract of land conveyed to Christopher John Hejl in Document #2012025739 (O.P.R.T.C.T.);

THENCE, leaving the west right-of-way line of said Tillery Street and with the south line of said Hejl tract and the north line of said Gomez tract, S69°29'47"E, a distance of 139.59 feet to a 1/2-inch iron pipe found in the west line of said Painter tract and being the northeast corner of said Gomez tract and being the southeast corner of said Hejl tract;

THENCE, with the east line of said Painter tract and the west line of said Hejl tract, N20°30'37"E, a distance of 59.56 feet to the northwest corner of said Hejl tract and the southwest corner of a tract conveyed to Hector Barrios and Sandra Sandoval in Document #2000107171 (O.P.R.T.C.T.);

THENCE, leaving the west line of said Painter tract and with the north line of said Hejl tract and the south line of said Barrios/Sandoval tract, N69°48'43"W, a distance of 139.59 feet to a Mag Nail found in the west right-of-way line of said Tillery Street and being the northwest corner of said Hejl tract and being the southwest corner fo said Barrios/Sandoval tract;

THENCE, with the east right-of-way line of said Tillery Street and in part the west line of said Hejl tract, N20°31'11"E, passing at 61.22 feet, a 1/2-inch iron pipe found at the northwest corner of said Barrios/Sandoval tract, and being an exterior ell corner of said Painter tract, and continuing for a distance of 343.32 feet to a calculated point (could not be set due to obstruction) for the northwest corner hereof, said point being the southwest corner of a called 2.594 acre tract conveyed to Pecan Radio Partners, Ltd., in Document #2005232253 (O.P.R.T.C.T.), and being the northwest corner of said Painter tract, from which a 1" iron rod found in the south line of a tract described as the West 150 feet of Lot 1, Block 1 of said E.H. Deets Estate, conveyed to DCW Properties, Ltd., in Volume 12343, Page 631 (R.P.R.T.C.T.), and being in the north line of said Pecan radio tract bears, N20°31'11"E, a distance of 345.01 feet, and S69°42'18"E, a distance of 2.13 feet:

THENCE, leaving the east right-of-way line of said Tillery Street, with the common line of said Pecan Radio tract and said Painter tract, \$72°10'39"E, a distance of 319.20 feet to a calculated point (could not be set due to obstruction), for the northeast corner hereof, said point being at the common north corner of said Kurtz/Zirkelbach Tract One and said Painter tract, from which a 1/4-inch iron rod found in the north line of said Kurtz/Zirkelbach Tract One, and being at the southwest corner of Lot 6, Block B of Joseph Brothers Subdivision, recorded in Volume 5, Page 183 of the Plat Records of Travis County, Texas (P.R.T.C.T.), and being the southeast corner of said Pecan Radio tract, bears \$72°10'39"E, a distance of 16.35 feet;

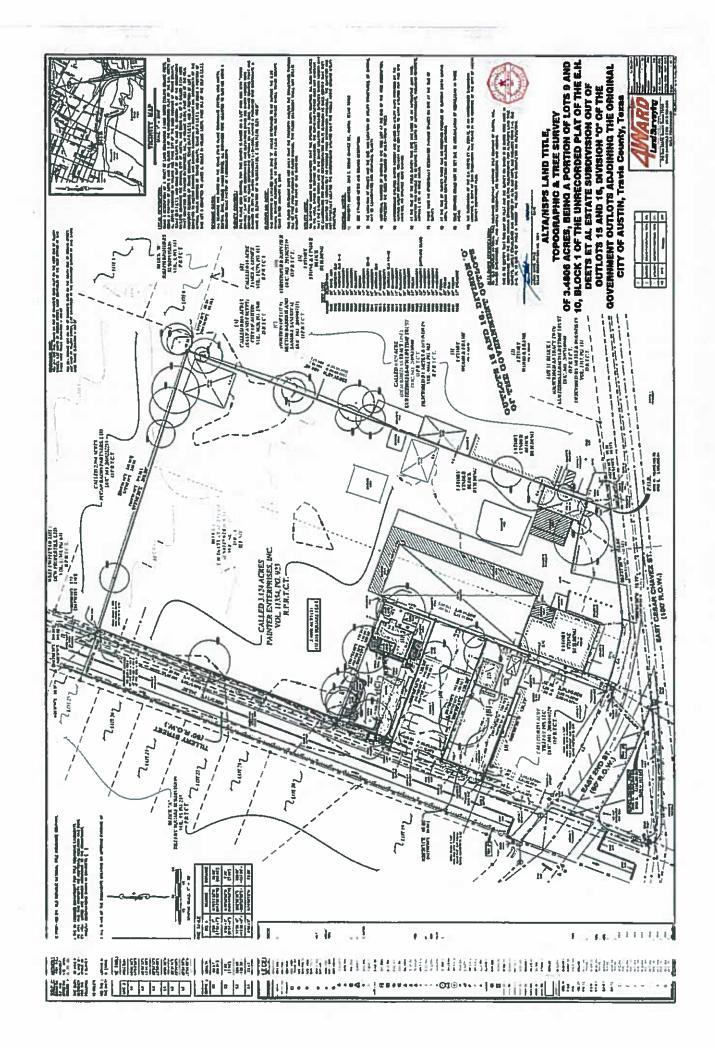
THENCE, with the common line of said Kurtz/Zirkelbach Tract One and said Painter tract, S20°21'43"W, a distance of 494.40 feet to the POINT OF BEGINNING and containing 3.4806 Acres (151,616 Square Feet) more or less.

Notes:

All bearings are based on the Texas State Plane Coordinate System, Grid North, Central Zone (4203); all distances were adjusted to surface using a combined scale factor of 1,000055230079. See attached sketch (reference drawing: 00497_rev-2.dwg.)

9/28/2017

Jason Ward, RPLS #5811 4Ward Land Surveying, LLC



F	#		

EXHIBIT "_____"

TRACT B

(Retail Zoning Area)
Outlot 15 and 16, Division "O"

Legal Description

BEING A DESCRIPTION OF A TRACT OF LAND CONTAINING 0.1030 ACRE (4,487 SQUARE FEET), BEING OUT OF AND A PART OF LOT 10, BLOCK 1 OF THE UNRECORDED PLAT OF THE E.H. DEETS ET AL. ESTATE RECORDED IN VOLUME 102, PAGE 277 OF THE DEED RECORDS OF TRAVIS COUNTY, TEXAS (D.R.T.C.T.), AND BEING OUT OF OUTLOTS 15 AND 16, DIVISION "O" OF THE GOVERNMENT OUTLOTS ADJOINING THE ORIGINAL CITY OF AUSTIN, AND OUT OF AND A PART OF A CALLED 3.124 ACRE TRACT CONVEYED TO PAINTER ENTERPRISES, INC., IN VOLUME 11354, PAGE 923 OF THE REAL PROPERTY RECORDS OF TRAVIS COUNTY, TEXAS (R.P.R.T.C.T.), SAID 0.1030 ACRE BEING MORE PARTICULARLY DESCRIBED BY METES AND BOUNDS AS FOLLOWS:



FO Box 90876 Austin, TX 78709 512.554,3371 jward@4wardls.com www.4wardls.com

COMMENCING, at a 1/2-inch iron rod with "RPLS 4324" cap found in the north right-of-way line of East Cesar Chavez Street (100' right-of-way), and being at the southwest corner of a called 0.929 acre tract (described as Tract One, more particularly described by metes and bounds in Volume 9444, Page 382 (R.P.R.T.C.T.)) conveyed to the Kurtz/Zirkelbach Lifetime Trust in Document #200700940 of the Official Public Records of Travis County, Texas (O.P.R.T.C.T.), and being the southeast corner of said Painter tract, from which a 1/2-inch iron pipe found in the north right-of-way line of said East Cesar Chavez Street, and being at the southwest corner of a called 2.50 acre tract (described as Tract Two, more particularly described by metes and bounds in Volume 1317, Page 11 (D.R.T.C.T.)) also conveyed to the Kurtz/Zirkelbach Lifetime Trust in said Document #200700940 (O.P.R.T.C.T.), and being the southeast corner of said Kurtz/Zirkelbach Tract One bears, N83°34'06"E, a distance of 95.39 feet;

THENCE, leaving the north right-of-way line of said East Cesar Chavez Street, over and across said Painter tract, N11°44'47"W, a distance of 58.66 feet to a calculated point for an exterior ell corner and the POINT OF BEGINNING hereof;

THENCE, continuing over and across said Painter tract, the following six courses and distances:

- 1) N69°41'55"W, a distance of 43.65 feet to a calculated point for an interior ell corner hereof,
- S20°17°54"W, a distance of 71.16 feet to a calculated point for the southeast corner hereof,
- 3) N88°26'14"W, a distance of 31.58 feet to a calculated point for the southwest corner hereof, from which a 1/2-inch iron rod found in the north right-of-way line of East 2nd Street (60' Right-of-way), and being the northwest corner of a called 0.16 acre tract (described as a save and except tract to the City of Austin in Volume 3826, Page 1500 of the Deed Records of Travis County, Texas (D.R.T.C.T.), and being in the south line of said Painter tract bears, \$87°16'06"W, a distance of 82.08 feet,
- 4) N20°18'05"E, a distance of 111.31 feet to a calculated point for the northwest corner hereof, from which a 1/2-inch iron pipe found in the west line of said Painter tract, and being the northeast corner of a called 0.16 acre tract, conveyed to James A. Gomez, recorded in Volume 13279, Page 813 (R.P.R.T.C.T.), and being the southeast corner of a tract conveyed to Christopher John Hejl, recorded in Document #2012025739 (O.P.R.T.C.T.) bears, N71°00'32"W, a distance of 75.66 feet,

EXHIBIT B

F#_	
-----	--

- 5) S69°41'55"E, a distance of 73.58 feet to a calculated point for the northeast corner hereof, and
- 6) S20°21'43"W, a distance of 30.00 feet to the POINT OF BEGINNING and containing 0.1030 Acre (4,487 Square Feet) more or less.

BEARING BASIS NOTE

The bearings described hereon are Texas State Plane Grid bearings (Texas Central Zone, NAD83), Combined Scale Factor 1.000055230079). Project Reference Control Point is a 1/2-inch iron rod with "4Ward" control cap set southwest of the southwest corner of the subject tract, near the south right-of-way line of East 2nd Street, said point was established from the Texas Cooperative Network.

Witness my hand this (To the City of Austin):

I, Jason Ward, licensed to practice Land Surveying in the State of Texas, hereby certify that the foregoing metes and bounds legal description and sketch were based on an on the ground survey.

Witness my hand and seal this March 10, 2017.

3/28/2017

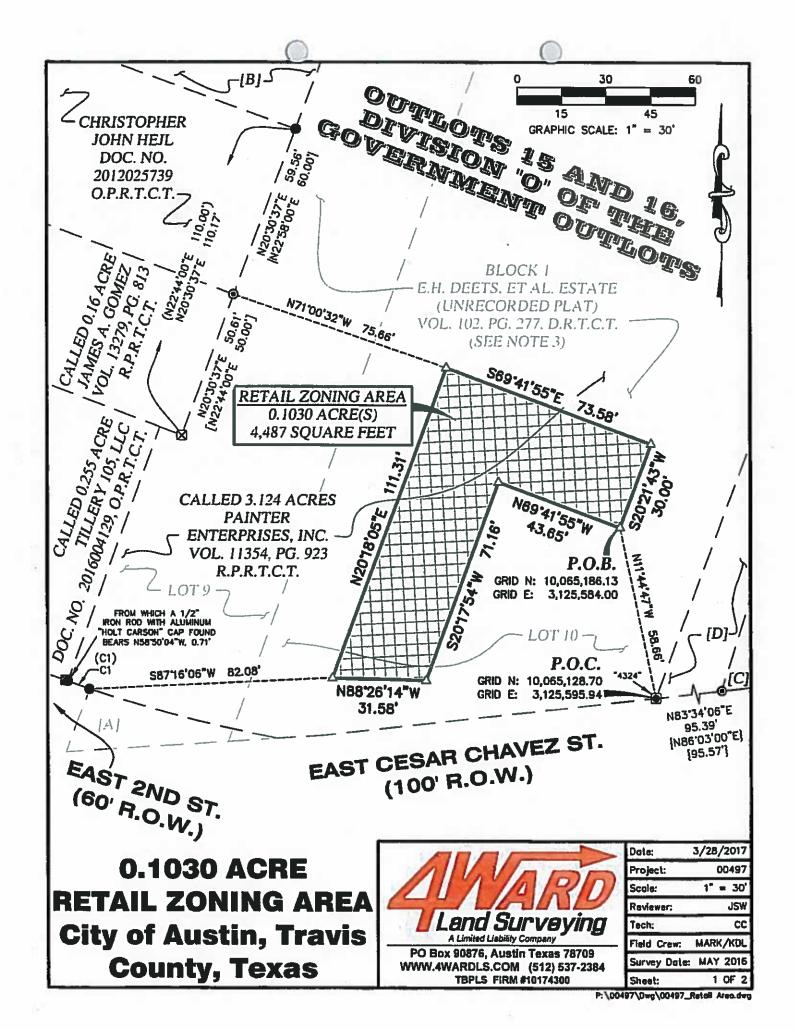
Jason Ward, RPLS #5811 4Ward Land Surveying, LLC JASON WARD

SBI1

SURVEY

SURV

REERENCES: TCAD #0200130333 COA Grid #L21



CURVE TABLE					
CURVE #	LENGTH	RADIUS	DELTA	BEARING	DISTANCE
C1	7.76'	470.13	0'56'43"	N70'59'06"W	7.76'

		RECORD	CURVE TA	BLE	
CURVE #	LENGTH	RADIUS	DELTA	BEARING	DISTANCE
(C1)	(7.90')	(470.13')	(0'57'46")	(N68'40'00"W)	(7.90')

[A]
CALLED 0.016 ACRES
(SAVE AND EXCEPT)
CITY OF AUSTIN
VOL. 3826, PG. 1500, D.R.T.C.T.

[B]
(PORTION OF LOT 9)
HECTOR BARRIOS AND
SANDRA SANDOVAL
DOC. NO. 2000107171
O.P.R.T.C.T.

LEGEND				
PROPOSED ZONING LINE EXISTING PROPERTY LINES				
•	1/2" IRON ROD FOUND (UNLESS NOTED)			
•	1/2" IRON PIPE FOUND (UNLESS NOTED)			
•	IRON ROD WITH "HOLT CARSON" CAP FOUND (UNLESS NOTED)			
⊠	RAILROAD SPIKE FOUND			
Δ	CALCULATED POINT			
DOC. NO.	DOCUMENT NUMBER			
P.O.B.	POINT OF BEGINNING			
P.O.C.	POINT OF COMMENCEMENT			
VOL./PG.	VOLUME, PAGE			
P.R.T.C.T.	PLAT RECORDS, TRAVIS COUNTY, TEXAS			
R.O.W.	RIGHT-OF-WAY			
R.P.R.T.C.T.	REAL PROPERTY RECORDS, TRAVIS COUNTY, TEXAS			
O.P.R.T.C.T.	OFFICIAL PUBLIC RECORDS, TRAVIS COUNTY, TEXAS			
D.R.T.C.T.	DEED RECORDS, TRAVIS COUNTY, TEXAS			
()	RECORD INFORMATION PER VOL. 11354, PG. 923			
{}	RECORD INFORMATION PER VOL. 9444, PG. 382			
[]	RECORD INFORMATION PER PLAT VOL. 13279, PG. B13			
[]	RECORD INFORMATION PER DOC. NO. 2012025739			

four thank

3/28/2017

[C]
LOT 11, BLOCK 1
(DESCRIBED AS TRACT TWO)
KURTZ/ZIRKELBACH
LIFETIME TRUST
DOC. NO. 2007000940, O.P.R.T.C.T.
DESCRIBED BY METES & BOUNDS
IN 317, PG. 111, D.R.T.C.T.



[D]
CALLED 0.929 ACRE
(DESCRIBED AS
TRACT ONE)
KURTZ/ZIRKELBACH
LIFETIME TRUST
DOC. NO. 2007000940
O.P.R.T.C.T.
DESCRIBED BY
METES & BOUNDS IN
VOL. 9444, PG. 382
R.P.R.T.C.T.

NOTES:

1) ALL BEARINGS ARE BASED ON THE TEXAS STATE PLANE COORDINATE SYSTEM, GRID NORTH, CENTRAL ZONE, (4203), NAD83 (CORS), ALL DISTANCES WERE ADJUSTED TO SURFACE USING A COMBINED SCALE FACTOR OF 1.000055230079.

- 2) SEE ATTACHED METES AND BOUNDS DESCRIPTION.
- 3) THE SUBDIVISION OF THE E.H. DEETS ET AL. ESTATE, IS AN UNRECORDED SUBDIVISION. HOWEVER, A COPY OF SAID SUBDIVISION WAS FOUND IN THE RECORDS OF THE CITY OF AUSTIN SURVEY DEPARTMENT FILES.

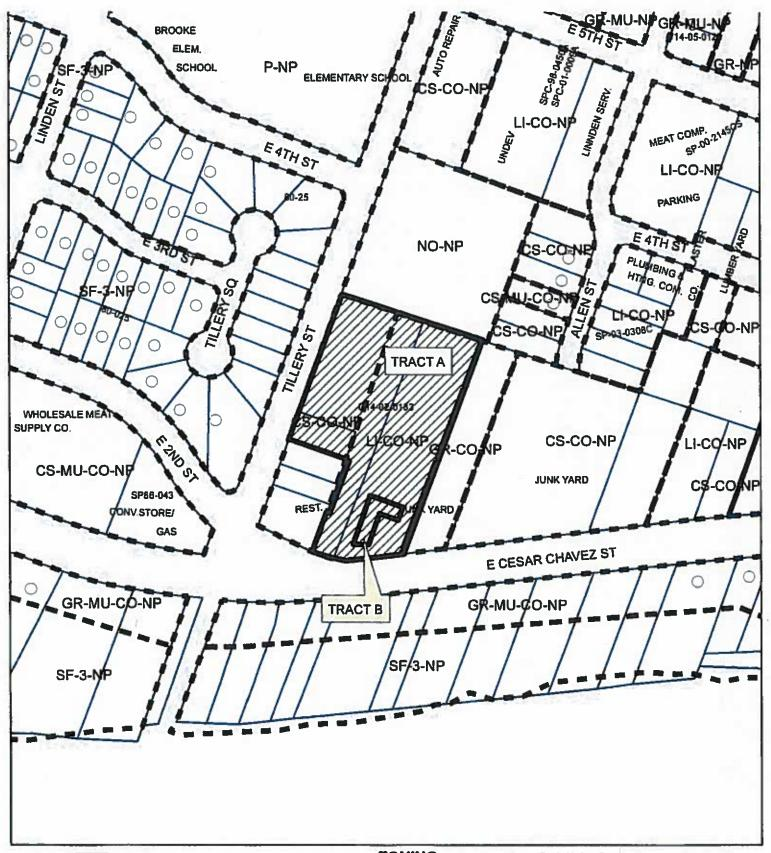
TCAD #0200130333 COA GRID #L21

0.1030 ACRE
RETAIL ZONING AREA
City of Austin, Travis
County, Texas



PO Box 90876, Austin Texas 78709 WWW.4WARDLS.COM (512) 537-2384 TBPLS FIRM #10174300

Dote:	3/28/2017
Project:	00497
Scale:	1" = 30"
Reviewer:	JSW
Tech:	CC
Field Crew:	MARK/KDL
Survey Date:	MAY 2016
Sheet:	2 OF 2



N

ZONING

Exhibit C

ZONING CASE#: C14-2016-0079

ZONING BOUNDARY

SUBJECT TRACT

PENDING CASE

This product is for informational purposes and may not have been prepared for or be suitable for legal, engineering, or surveying purposes. It does not represent an on-the-ground survey and represents only the approximate relative location of property boundaries



This product has been produced by CTM for the sole purpose of geographic reference. No warranty is made by the City of Austin regarding specific accuracy or completeness.

