

## MEMORANDUM

**TO:** Mayor and City Council

FROM: Gregory I. Guernsey, AICP, Director

**Planning and Zoning Department** 

**DATE:** January 31, 2019

RE: 3232 & 3306 E. Cesar Chavez Street Rezoning and Govalle/Johnston Terrace

**FLUM Amendment** 

NPA-2017-0016.03 and C14-2017-0138

District 3

**Request for Postponement by Staff** 

\*

Staff requests a postponement of the abovementioned rezoning and neighborhood plan amendment (NPA) cases from February 21, 2019 to the <u>March 28, 2019</u> City Council hearing date. The property is under contract with a possible new owner who would like additional time to review the rezoning and plan amendment applications.

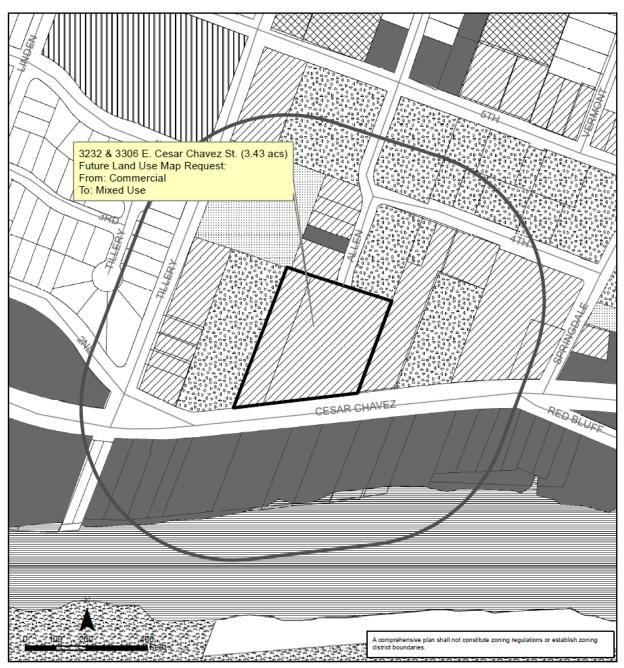
If you have any questions about this item, please contact Assistant Director Jerry Rusthoven at (512) 974-3207 or at jerry.rusthoven@austintexas.gov.

**Gregory I. Guernsey, Director Planning and Zoning Department** 

x: Spencer Cronk, City Manager

J. Rodney Gonzales, Assistant City Manager

Attachments: Zoning and NPA Maps of property



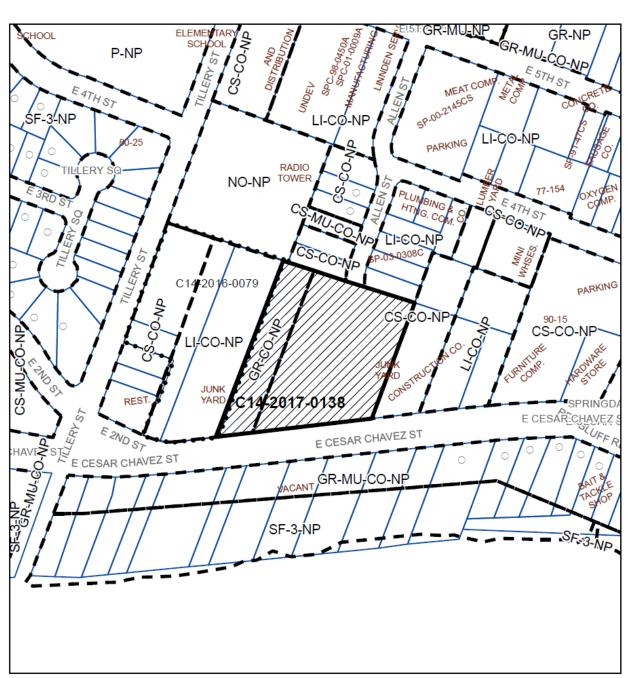
## Govalle/Johnston Terrace Combined Neighborhood Planning Area NPA-2017-0016.03

This product is for informational purposes and may not have been prepared for or be suitable for legal, engineering, or surveying purposes. It does not represent an on-the-ground survey and represents only the approximate relative location of property boundaries.

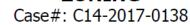
This product has been produced by the Planning and Development Review for the sole purpose of geographic reference. No warranty is made by the City of Austin regarding specific accuracy or completeness.

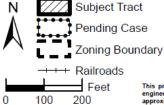
City of Austin Planning and Zoning Department Created on 8/2/2017, by: meredithm

Future Land Use			
	500 ft. Notif. Boundary	:::::::	Office
	Subject Property		Mixed Use/Office
	Single-Family	200	Industry
$\langle \wedge \wedge \wedge \rangle$	Higher-Density Single-Family		Civic
$\times\!\!\times\!\!\times$	Multi-Family	1.	Recreation & Open Space
	Commercial		Water
	Mixed Use		



## **ZONING**





1" = 200'

This product is for informational purposes and may not have been prepared for or be suitable for legal, engineering, or surveying purposes. It does not represent an on-the-ground survey and represents only the approximate relative location of property boundaries.

TO NEED LIVE

Created: 11/14/2017

This product has been produced by the Planning and Zoning Department for the sole purpose of geographic reference. No warranty is made by the City of Austin regarding specific accuracy or completeness.