ltem # 56 PAZ

ORDINANCE NO.

AN ORDINANCE REZONING AND CHANGING THE ZONING MAP FOR THE PROPERTY LOCATED AT 5107 EAST RIVERSIDE DRIVE IN THE EAST RIVERSIDE/OLTORF COMBINED NEIGHBORHOOD PLAN AREA FROM SINGLE-FAMILY RESIDENCE STANDARD LOT-NEIGHBORHOOD PLAN (SF-2-NP) COMBINING DISTRICT TO LIMITED OFFICE-MIXED USE-CONDITIONAL OVERLAY-NEIGHBORHOOD PLAN (LO-MU-CO-NP) COMBINING DISTRICT.

BE IT ORDAINED BY THE CITY COUNCIL OF THE CITY OF AUSTIN:

PART 1. The zoning map established by Section 25-2-191 of the City Code is amended to change the base district from single-family residence standard lot (SF-2-NP) district to limited office-mixed use-conditional overlay-neighborhood plan (LO-MU-CO-NP) combining district on the property described in Zoning Case No. C14-2018-0088, on file at the Planning and Zoning Department, as follows:

A tract of land containing 2.145 acres, out of Lot 4, Riverside Farms Subdivision, recorded in Volume 713, Page 93 of the Plat Records of Travis County, Texas, same being out of a 2.6286 acre tract of land conveyed to Francisco Colop and Elizabeth R. Colop, in a Warranty Deed recorded in Document No. 2000167766, of the Official Public Records of Travis County, said 2.145acres of land being more particularly described by metes and bounds in **Exhibit "A"** incorporated into this ordinance (the "Property"),

locally known as 5107 East Riverside Drive in the City of Austin, Travis County, Texas, generally identified in the map attached as **Exhibit "B"**.

PART 2. The Property within the boundaries of the conditional overlay combining district established by this ordinance is subject to the following conditions:

- A. A site plan or building permit for the Property may not be approved, released, or issued, if the completed development or uses of the Property, considered cumulatively with all existing or previously authorized development and uses, generate traffic that exceeds 2,000 trips per day.
- B. Vehicular access from the Property to Riverside Farms Road is limited to two driveway cuts.

Draft 3/15/2019

COA Law Department

C. A 25-foot wide building setback shall be established and maintained along the southern property line.

PART 3. Except as specifically restricted under this ordinance, the Property may be developed and used in accordance with the regulations established for the limited office (LO) district, mixed use (MU) combining district and other applicable requirements of the City Code.

PART 4. The Property is subject to Ordinance No. 20061116-058 that established zoning for the Pleasant Valley Neighborhood Plan.

PART 5. This ordinance takes effect on _	, 2019.	
PASSED AND APPROVED		
, 2019	§ §Steve Adler Mayor	
APPROVED: Anne L. Morgan	ATTEST: Jannette S. Goodal	
City Attorney	City Clerk	
Draft 3/15/2019	Page 2 of 2 COA La	w Department

EXHIBIT "A"

Page 1 of 1

2.145-ACRE TRACT, OUT OF LOT 4, RIVERSIDE FARMS SUBDIVISION, PLAT NO. 713/93 TRAVIS COUNTY, TEXAS

FIELD NOTES

FIELD NOTES FOR A TRACT OF LAND, CONTAINING 2.145 ACRES OF LAND, OUT OF LOT 4, RIVERSIDE FARMS SUBDIVISION, RECORDED IN VOLUME 713, PAGE 93, OF THE PLAT RECORDS OF TRAVIS COUNTY, TEXAS. SAME BEING OUT OF 2.6286 ACRE TRACT OF LAND CONVEYED TO FRANCISCO COLOP AND ELIZABETH R. COLOP, PER WARRANTY DEED, DOCUMENT NUMBER 2000167766, OF THE OFFICIAL RECORDS OF TRAVIS COUNTY, TEXAS. SAID TRACT OF LAND CONTAINING 2.145 ACRES OF LAND, BEING MORE PARTICULARLY DESCRIBED BY METES AND BOUNDS AS FOLLOWS, AND AS SHOWN ON THE ATTACHED SKETCH:

COMMENCING POINT being a 2 1/2 inch iron pipe found in concrete on the south right of way line of East Riverside Drive, for the north corner of said 2.6286 acre tract of land, a part of said Lot 4, conveyed to Francisco Colop and Elizabeth R. Colop, per Warranty Deed, Document Number 200167766, of the Official Records of Travis County, Texas, thence S 30°12'40" E, 150.00 feet, along the common property line of Lots 4 and 5, Riverside Farms Subdivision, to a calculated point for the POINT OF BEGINNING:


1) THENCE S 62°22'44" E, 140.32 feet, traversing Lot 4, to a calculated point on the west right of way line of Riverside Farms Road, same being the east property line of said 2.6286-acre tract of land;

2) THENCE S 30°14'00" W, 670.25 feet, along the west right of way line of Riverside Farms Road, same being the east property line of said 2.6286-acre tract of land, to a 1/2' iron rod set for the south corner of said 2.6286-acre tract of land, same being the south corner of the herein described tract;

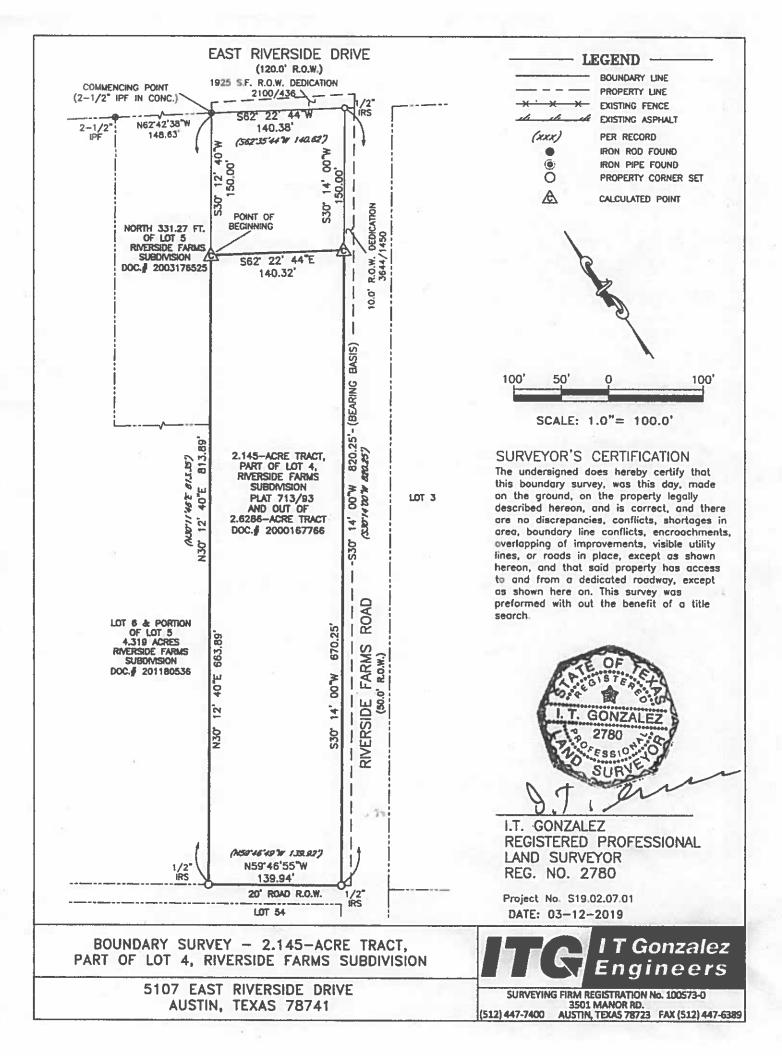
3) THENCE N 59°46'55" W, 139.94 feet, along the south property line of said 2.6286-acre tract of land, to a 1/2' iron rod set for the west corner of said 2.6286-acre tract of land, same being the west corner of the herein described tract;

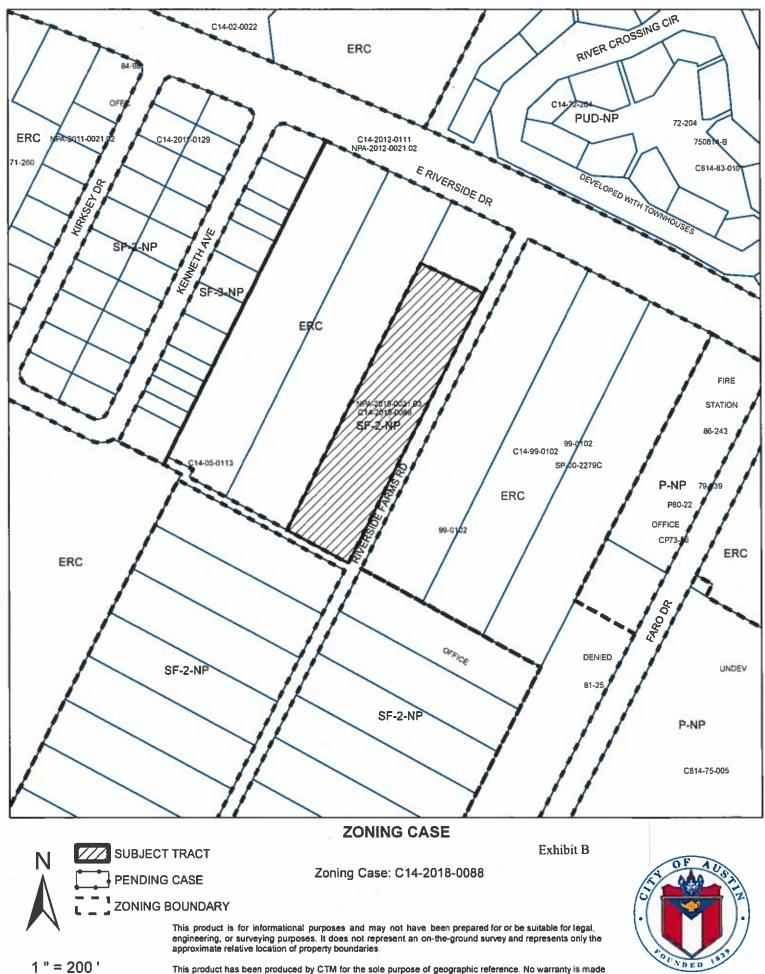
4) THENCE N 30°12'40" E, 663.89 feet, along the common property line of Lots 4 and 5, to the POINT OF BEGINNING and CONTAINING 2.145 acres of land.

Date Prepared: March 12, 2019



I T Gonzalez, R.P.L.S. No. 278 I T Gonzalez Engineers 3501 Manor Rd Austin, Tx 78723 512-447-7400





This product has been produced by CTM for the sole purpose of geographic reference. No warr by the City of Austin regarding specific accuracy or completeness.