
# Comprehensive Plan Joint Committee Long-Range CIP Strategic Plan



Planning and Zoning April 11, 2019

# THE LRCSP CONNECTS IMAGINE AUSTIN TO THE CIP

- Imagine Austin
- Coordination
- Data-driven Investments
- Charter Requirement
- Needs Assessment
- Transparency

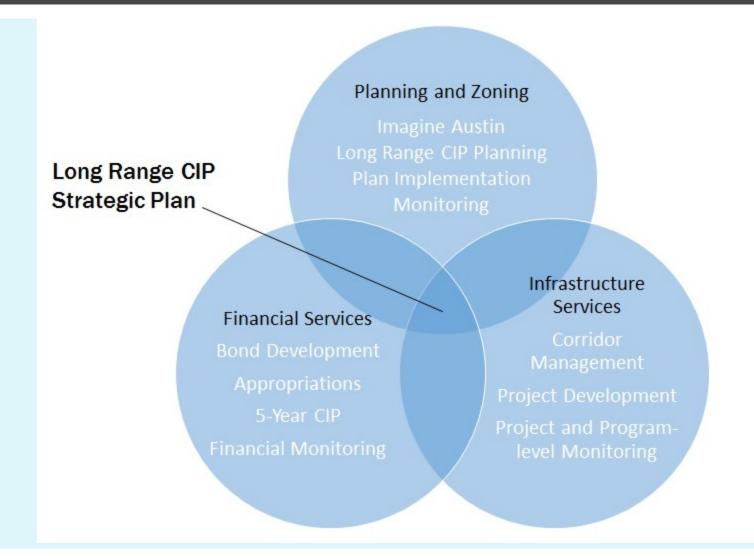




# LRCSP FITS WITHIN A COMPLEX POLICY FRAMEWORK



## LRCSP ROLES



# THE LRCSP ALLOWS PC TO MEET CHARTER REQUIREMENTS

AUSTIN CITY CHARTER, ARTICLE X
§ 4. THE PLANNING COMMISSION — POWERS AND DUTIES

The planning commission shall:

- (1) Review and make recommendations to the council regarding the adoption and implementation of a comprehensive plan (as defined by Section 5 of this article) or element or portion thereof prepared under authorization of the city council and under the direction of the city manager and responsible city planning staff;
- (4) Submit annually to the city manager, not less than ninety (90) days prior to the beginning of the budget year, a list of recommended capital improvements, which in the opinion of the commission are necessary or desirable to implement the adopted comprehensive plan or element or portion thereof during the forthcoming five-year period;

# KEY DRIVERS FOR CAPITAL INVESTMENTS

- Urgent Needs
   (safety, legal, service imperative)
- Capital Renewal (condition-based)
- Service Demands (people-based)
- Policy Priorities
   (Council-approved priorities)
- Planning Priorities
   (Imagine Austin and small area plans, regional plans)





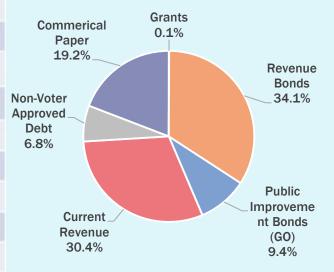
# THE CIP PLANNING CYCLE

**Annual of Approval of** Needs & Long-Range **Implement** 5-Year CIP **Project Funding** Projects & **CIP Strategic Project** Operating Prioritization Identification **Planning Programs** Identification Planning and Capital Budget

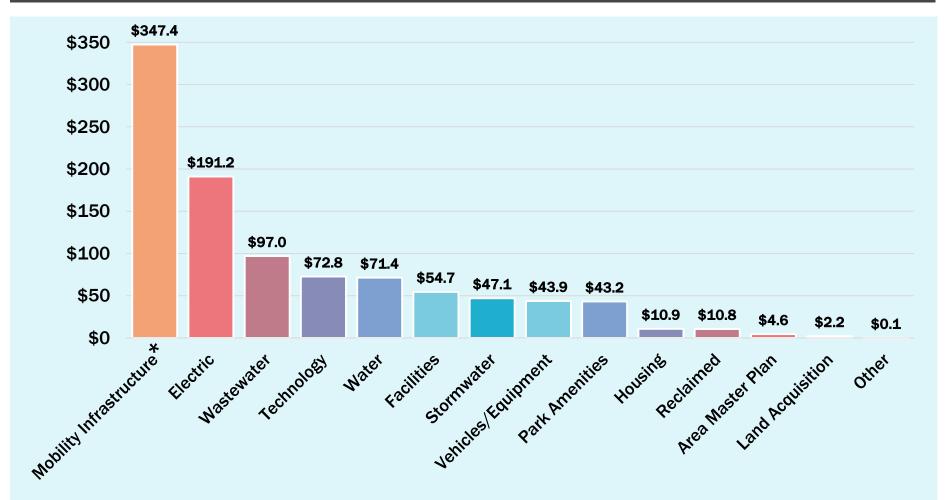
# FLAVORS OF MONEY

	Voter- Approved GO Bonds	Revenue Bonds	Other Debt*	Cash/ Operating Transfers	Grants
Area Plans				•	•
Aviation		•	•	•	•
Electric		•	•	•	
Facilities – General	•				
Facilities – Enterprise		•	•		
Housing	•				•
Land Acquisition	•		•		•
Mobility Infrastructure	•		•	•	•
Park Amenities	•		•	•	•
Public Art	•				•
Stormwater	•	•	•	•	•
Technology			•		•
Vehicles/Equipment			•	•	•
Water Infrastructure		•	•	•	

#### 2018-2019 CIP Revenue by Source



# FY 2018-19 CAPITAL SPENDING BY INFRASTRUCTURE CATEGORY (IN MILLIONS): \$1.0 BILLION



# PRIORITIZING NEEDS DURING BOND DEVELOPMENT

#### **Rolling Needs Assessment**

\$5-10 Billion (Unfunded Needs)

2018 Bond Needs Assessment

\$3 Billion

2018 Bond \$925 M

# THE LRCSP INCLUDES THREE COMPONENTS









Fiscal Years 2019-2021

Long-Range

Capital Improvement Program

Strategic Plan

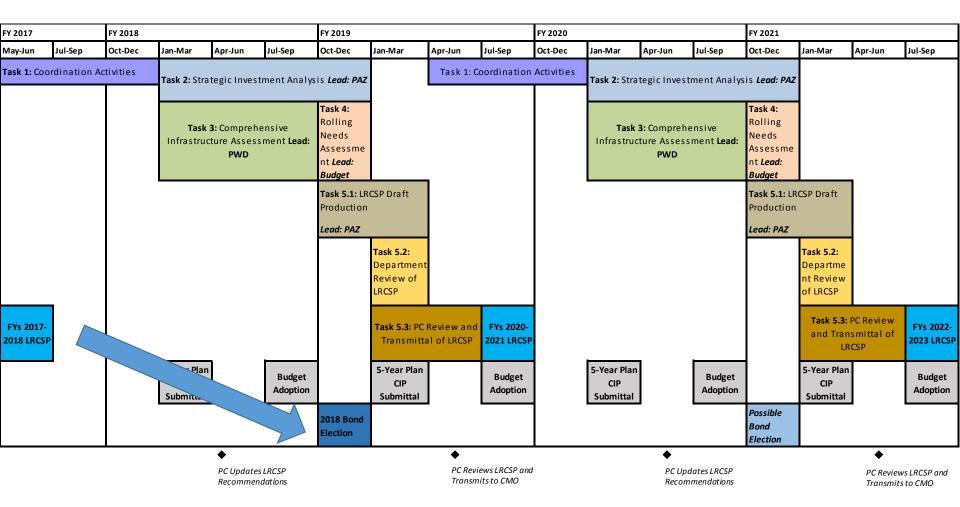
MEEDMAL DEVIEW DDAES

February 1, 2019

- Comprehensive Infrastructure Assessment
- Strategic Investment Analysis
- Rolling Needs
   Assessment

austintexas.gov/cipstrategicplan

## LRCSP PROCESS



#### Strategic Investment Analysis

Lead: Planning and Zoning

PAZ Identifies Department Initiatives

Draft Initiative Layers Comp Plan Joint Committee of PC and ZAP

Draft Strategic Areas Heat Map IA Priority Program Teams Review Refined Strategic Areas Heat Map

Comprehensive Infrastructure Assessment

Lead: Public Works Department

Department Submittals to PWD Draft Comprehensive Infrastructure Assessment

Department Review Comp Plan Joint Committee of PC and ZAP

Department Review/ STEAM Review Comprehensive Infrastructure Assessment

Rolling Needs Assessment

Lead: Budget Office

Department Submittals to Budget via eCAPRIS

Department Mapping

Reporting from eCAPRIS Public Facing RNA/ Highlights Strategic Investment Map (Overlay of RNA and Strategic Areas)

LRCSP Development and Transmittal

Lead: Planning and Zoning Department

Draft LRCSP

Department Review Adjustments to RNA, Mapping Narrative Comp Plan Joint Committee of PC and ZAP Planning Commission (w/concurrent ZAP Briefing)

City Manager

# COMPREHENSIVE INFRASTRUCTURE ASSESSMENT

# OVERVIEW OF CONDITION BY INFRASTRUCTURE TYPE

#### Infrastructure Types

		AVIATION	VEHICULAR TRANSPORTATION	ACTIVE TRANSPORTATION	WATER	WASTEWATER	STORMWATER
n Grades		Terminal 78% Landside 79% Airside 100%	Streets 73% Major Bridges 100%	Urban Trails 85% Sidewalks* 43%	Water Treatment Facilities 79% Water Pump Stations 94% Water Reservoirs 95% Water Pipes 94%	Wastewater Treatment Facilities 79% Wastewater Pipes 84% Wastewater Lift Stations 93%	Stormwater Control Measures 96% Storm Drain Pipes** 4% Drainage Channels***
Condition	UNSATISFACTORY Includes Grades D and F	Terminal 22% Landside 21%	Streets 27%	Urban Trails 15% Sidewalks* 57%	Water Treatment Facilities 21% Water Pump Stations 6% Water Reservoirs 5% Water Pipes 6%	Wastewater Treatment Facilities 21% Wastewater Pipes 16% Wastewater Lift Stations 7%	Stormwater Control Measures 4% Storm Drain Pipes** 2% Drainage Channels***

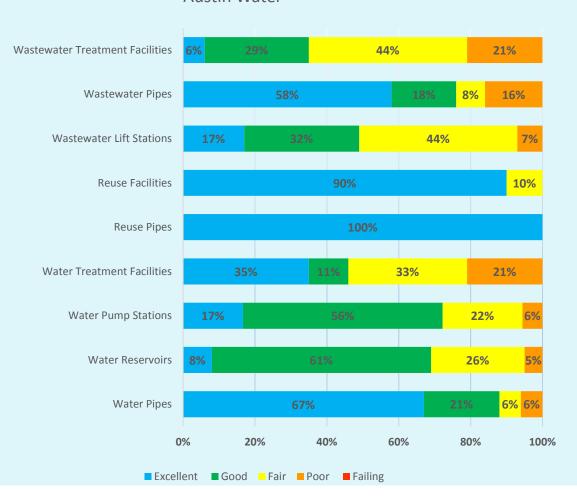
<sup>\*</sup>Sidewalk percentages are based on an extrapolation of a sample size

<sup>\*\*</sup>Condition for storm drain pipes has only been assessed for approximately 6% of inventory

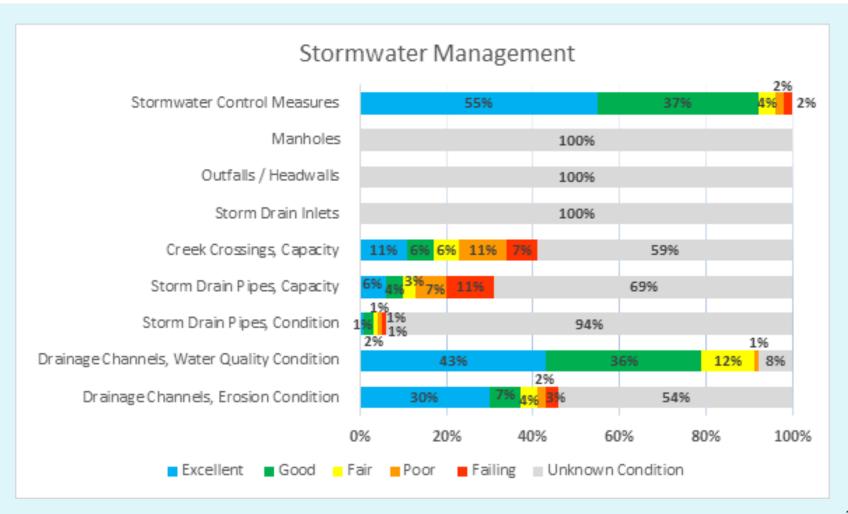
<sup>\*\*\*</sup>Condition for drainage channels has only been assessed for approximately 46% of inventory

# CONDITION ASSESSMENT: WATER, WASTEWATER, RECLAIMED WATER

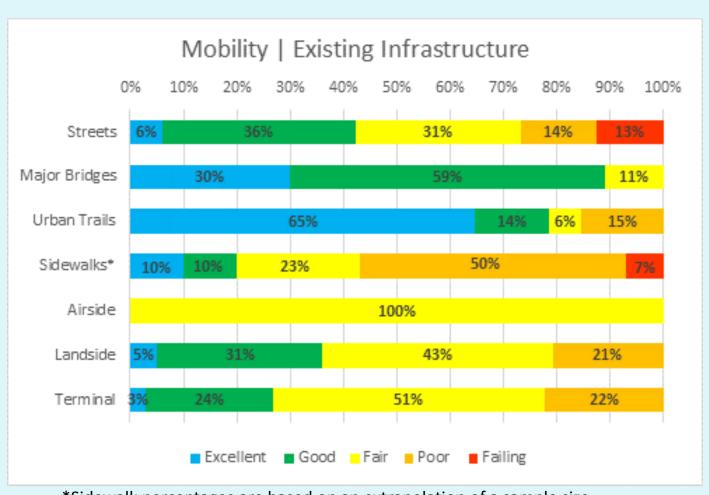
#### **Austin Water**



### CONDITION ASSESSMENT: STORMWATER



### **CONDITION ASSESSMENT: MOBILITY**



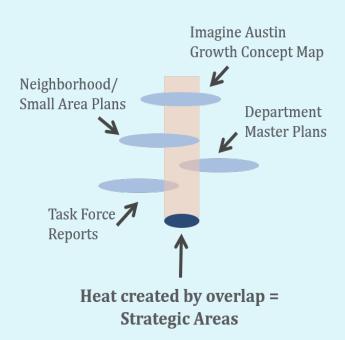
<sup>\*</sup>Sidewalk percentages are based on an extrapolation of a sample size

# STRATEGIC INVESTMENT ANALYSIS

### STRATEGIC AREAS MAP

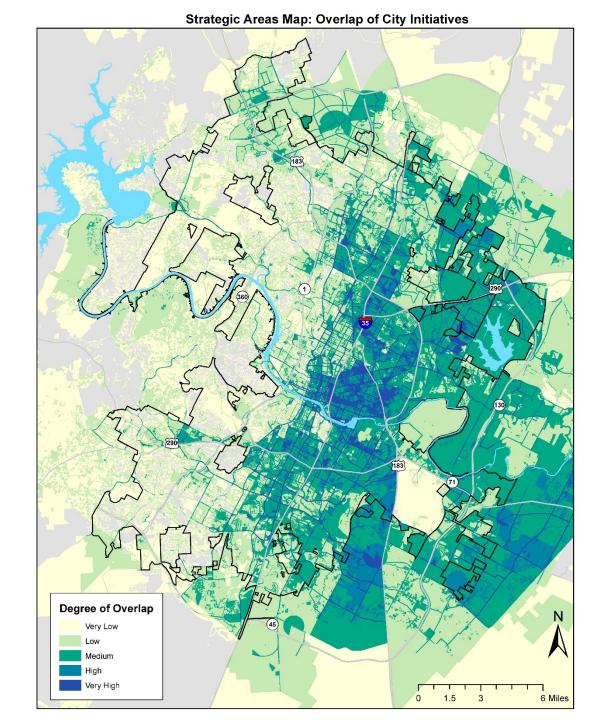
- Purpose: Identify geographic areas where investments can have the most impact
- Heat map layers city initiatives
- Darker areas = larger number of initiatives
- Previous initiatives identified and vetted through an extensive process
- 2020 SIA Map:
  - Data update and audit
  - Categorize Layers by Strategic Outcomes

#### Overlapping City initiatives



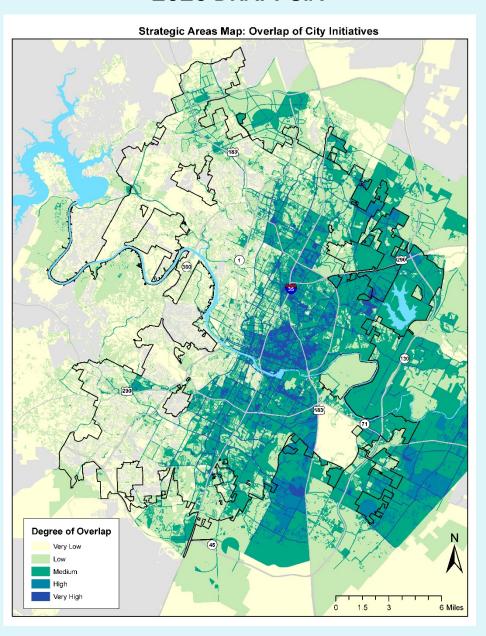
# STRATEGIC AREAS INITIATIVES

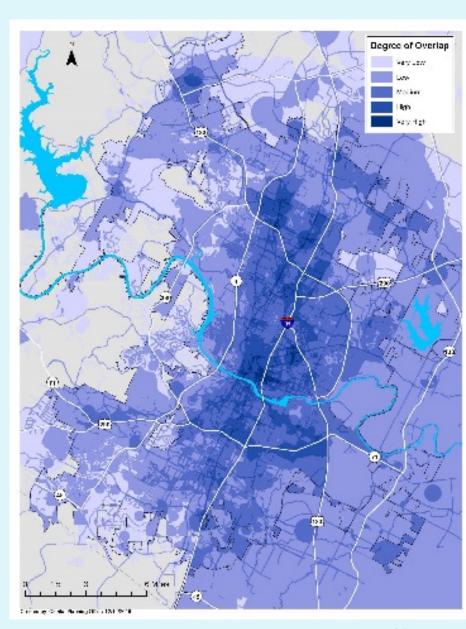
Economic Opportunity and Affordability	
Imagine Austin Centers and Corridors	Small Area Plan Recommendations (Refined in 2019)
Economic Development Initiatives (Refined in 2019)	City owned property identified for redevelopment (New in
	2019)
Emerging Projects (New in 2019)	Areas at Risk of Gentrification (New in 2019)
Mobility	
Urban Trails Master Plan	Public Transit (Refined in 2019)
Sidewalk Master Plan	Bicycle Master Plan
Austin Strategic Mobility Plan Roadways (New in 2019)	Corridor Mobility Program (New in 2019)
Health and Environment	
Colorado River Corridor Plan (Travis County)	PARD Long Range Plan (Refined in 2019)
Watershed Protection Master Plan (Refined in 2019)	Community Health Assessment (Refined in 2019)
Urban Forest Plan	Healthy Food Priority Areas (New in 2019)
PARD Parks Master Plans	PARD Aquatics Master Plan (New in 2019)
Culture and Lifelong Learning	
Cultural Districts	Entertainment Districts
Safety	
Watershed Protection Master Plan (Refined in 2019)	Vision Zero (Refined in 2019)
Wildfire Protection Plan (New in 2019)	
Government that Works For All	
Population Growth By 2040 (Refined in 2019)	Environmental Justice Areas (New in 2019)
City Owned Parcels (Refined in 2019)	



#### 2020 DRAFT SIA

#### 2018 SIA





# ROLLING NEEDS ASSESSMENT

# ROLLING NEEDS ASSESSMENT HIGHLIGHTS

#### **Area Master Plans**

Small Area Plan Implementation

#### Electric

- Future Downtown Substation
- District Cooling Plant

#### **Facilities**

- Joint Use Fire/EMS Stations
- Public Health Neighborhood Centers in Colony Park/Dove Springs/North Central
- Resource Libraries
- Police substations and HQ replacement
- Renewal

### Housing

Community Land Trust

#### Mobility

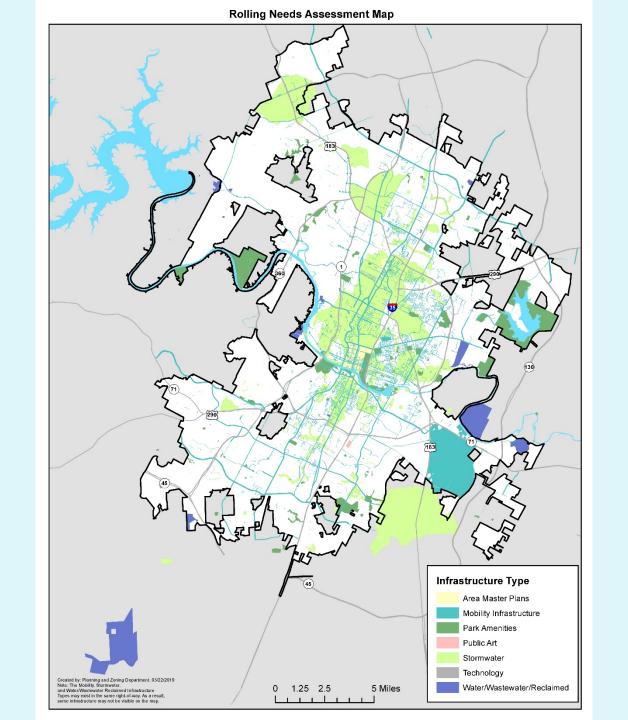
- Corridor Mobility Program
- Regional Partnership Projects
- High Capacity Transit related improvements
- Bike/Ped
- Renewal
- Great Streets

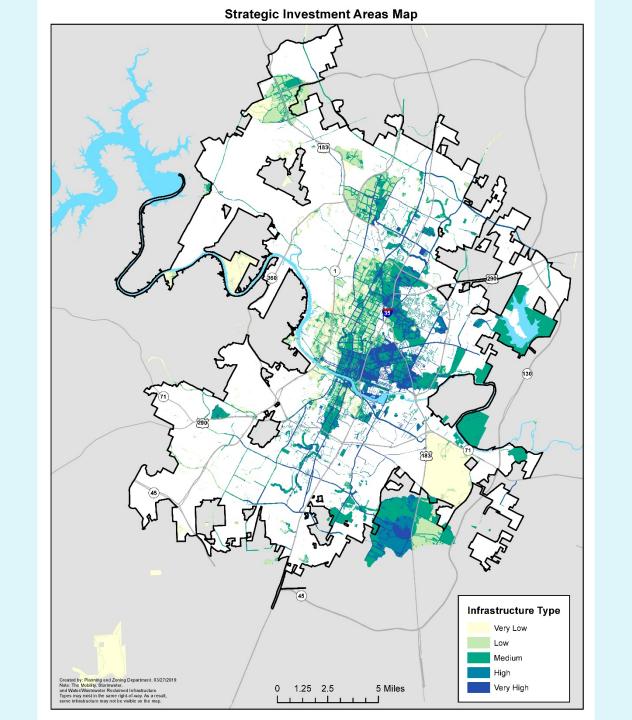
#### Park Amenities

- Waller Creek
- ADA/Safety

#### Stormwater

- Flood Risk Reduction (Creeks and Localized)
- Open Space Acquisition
- Water Quality/Stormwater Treatment
- Green Infrastructure
- Low water crossing/storm drain improvements
- Floodplain Mapping and Data





# **CONCLUSIONS AND PRIORITIES**

#### **Capital Renewal:**

Conclusion #1: While much of the City's infrastructure is in fair or better condition, regular funding is needed to maintain acceptable levels of service. In addition, some asset categories have higher amounts of infrastructure that are in poor or worse condition that will require substantial capital investment over the long-term.

#### **Service Demands:**

- Conclusion #2: Significant, incremental redevelopment is occurring in areas of Austin with older infrastructure systems, which presents challenges for seamless infrastructure system integration. Rapid growth and changing development patterns have produced significant impacts in several parts of the city, and infrastructure solutions are needed to remediate those impacts.
- Conclusion #3: Significant population growth is anticipated on the edges
  of Austin, particularly in the eastern portions of the city, primarily
  through new greenfield development. This anticipated growth will require
  a long-term infrastructure planning effort across all infrastructure types
  to ensure the combination of planned CIP investment and private
  development regulations for infrastructure are adequate to respond to
  increased service demands in these areas.

#### **Planning and Policy Priorities**

- **Conclusion #4:** Maintaining and improving affordability and mobility have been identified as two critical near term policy goals for the city. Recent direction from the Austin Strategic Housing Blueprint, Austin Strategic Mobility Plan, and the Contract With Voters established by City Council for the 2016 Mobility Bond support the notion of investing in transitsupportive mobility infrastructure and affordable housing in tandem with land use changes along *Imagine Austin* corridors.
- **Conclusion #5:** Opportunities exist to develop additional strategic projects that leverage basic capital improvements to achieve City policy and planning outcomes; this will require additional planning in areas without current small area plans and project development efforts where plans are in place.
- **Conclusion #6:** As the city has grown and evolved over time, different areas of the city have certain development characteristics, projected growth patterns, and levels of past CIP planning and project development 31 that warrant different types of capital investment strategies.

#### **Funding and Partnerships**

 Conclusion #7: Need for innovative approaches to funding, regulation, planning, and partnerships to further realize the potential opportunities of strategic capital investment as well as minimize cost impact of addressing basic drivers of capital improvement needs.

### **PRIORITIES**

Economic Opportunity and Affordability		
1	Strategic Housing Blueprint	
2	Leveraging private investments	
3	Equity	
4	IA Centers and Corridors and value capture tools	
5	Investing in tandem with annexation	

# Mobility 6 Transit and Austin Strategic Mobility Plan 7 Vision Zero

# Safety 8 Addressing hazards and threats from flooding, wildfire, terror attacks

# **PRIORITIES**

Health and Environment		
9	Access to healthy and affordable foods and healthcare	
10	Parks, open space, recreation, and urban trails	
11	Green infrastructure	
12	Emphasizing conservation and environmental goals	
Cultu	re and Lifelong Learning	
13	Strengthen portfolio of programs and build trust	
14	Use publically owned assets for creative space	
Gove	rnment that Works for All	
15	Financial policies	
16	Transparency	
17	Capital renewal	
18	Areas of initiative overlap	

# **NEXT STEPS**

### **NEXT STEPS**

- April-May: CIP Working Group reviews draft LRCSP and develops transmittal memo
- Late May/Early June: Special Meeting of CPJC to Recommend Transmittal
- June:
  - ZAP and PC Briefings
  - PC action to transmit LRCSP to CMO by June 30

# **THANK YOU!**

### LRCSP Coordination/Strategic Investment Analysis

- Stevie Greathouse, Program Manager IV Planning and Zoning Department Stevie.Greathouse@austintexas.gov
- Derica Peters, Senior Planner
   Planning and Zoning Department
   Derica.Peters@austintexas.gov

#### Rolling Needs Assessment/Funding Analysis

Tina Van Wie, Corporate Budget Manager Budget Office <u>Tina.VanWie@austintexas.gov</u>

#### **Comprehensive Infrastructure Assessment**

Annie Van Zant, Capital Program Manager
 Public Works Department
 Annie.VanZant@austintexas.gov