





Watershed Protection Mission

"Protect the lives, property, and environment of our community by reducing the impact of flooding, erosion, and water pollution."

Flooding Erosion Water Pollution

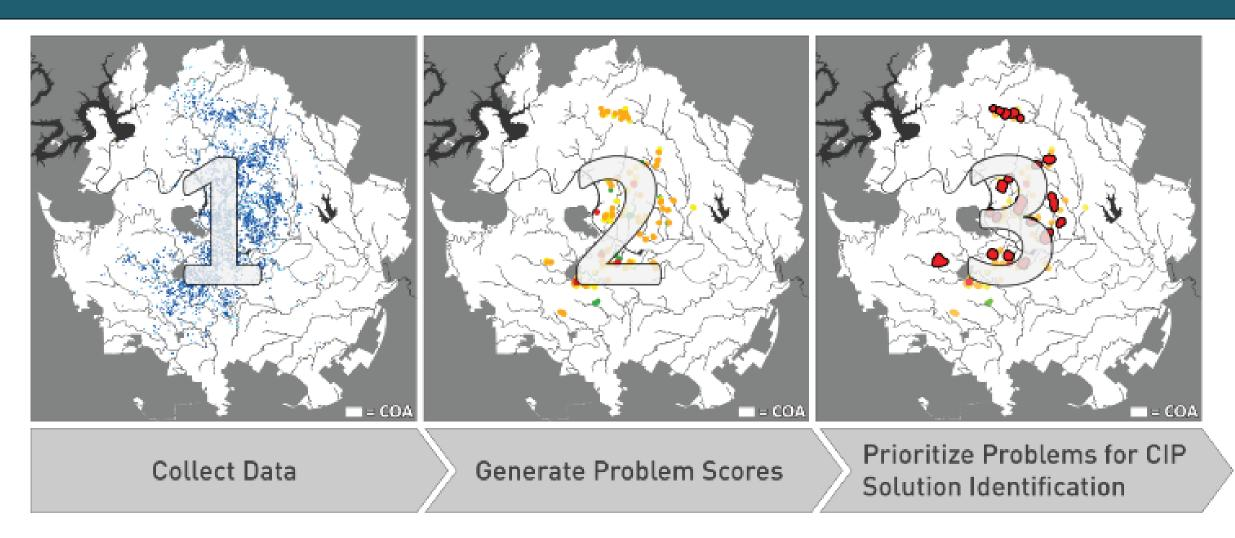


Public Safety

Property Protection

Environmental Protection

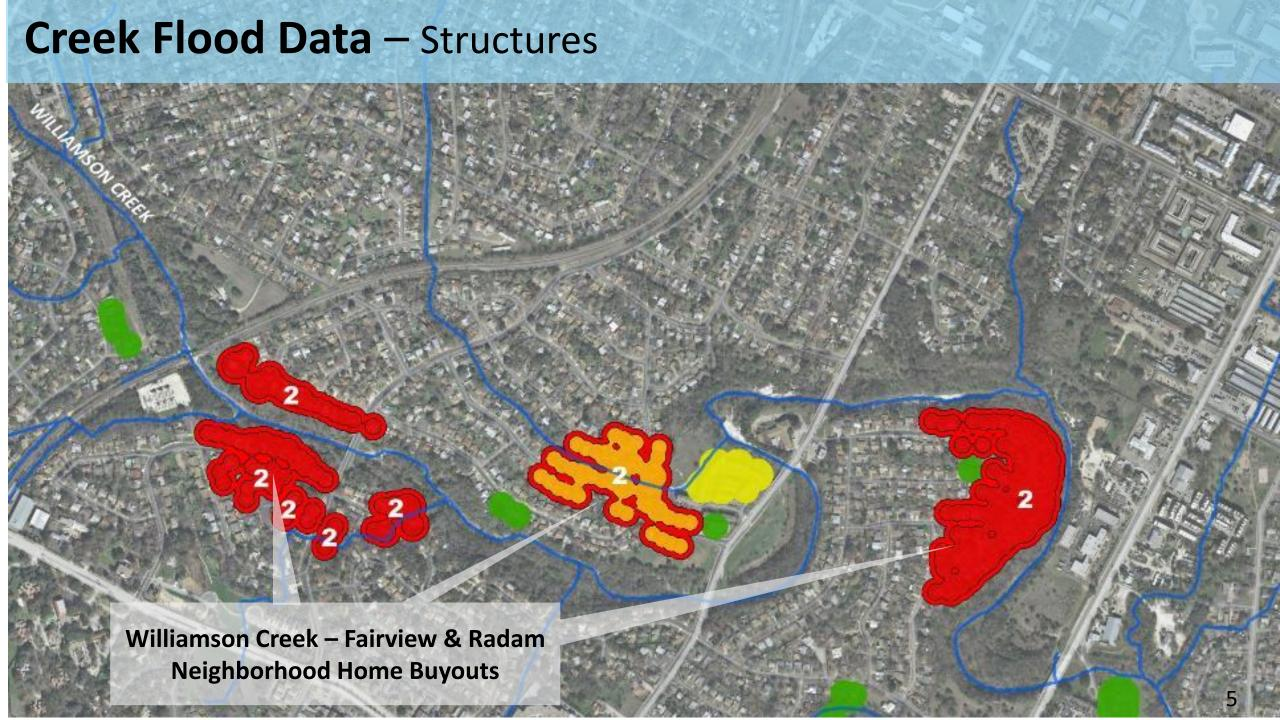
Problem Assessment



➤ Address Worst Problems First

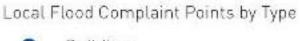


Creek Flood – Structures & Roadway Crossings





Local Flood Data – Community Reports The head was him **Cherrywood Road Storm Drain Improvement** Cherrywood Rd




Building

Yard

Street







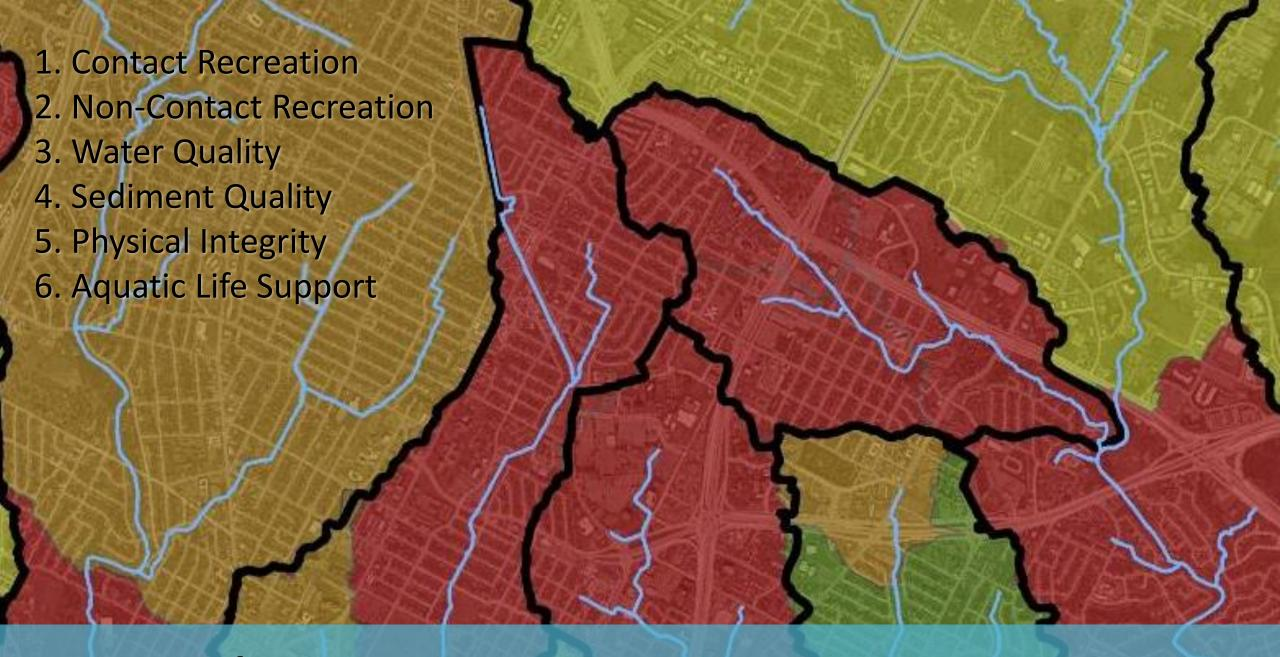


This product has been produced by the Watershed Protection Department for the sole purpose of geographic reference. No warranty is made by the City of Austin regarding specific accuracy or completeness.

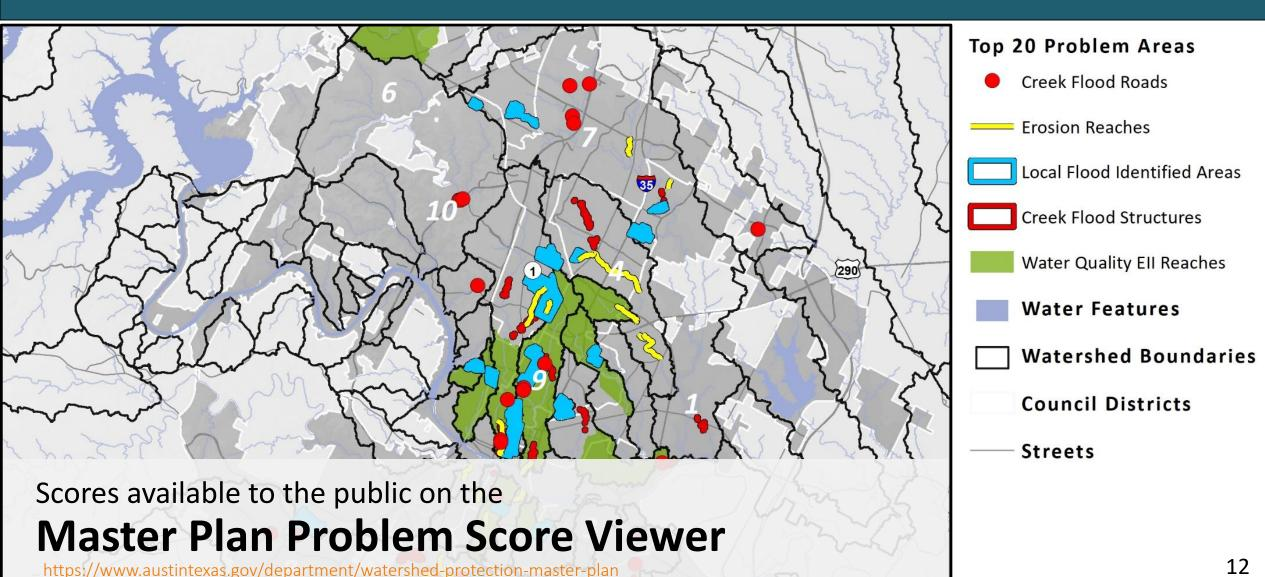








Top 20 Priority Problem Areas All Watershed Missions



How We Use Our Problem Scores

- Prioritize and Inform our Annual Budget, Bonds
 - Program level-of-service needs
 - Project identification
- Input to Long-Range CIP Strategic Plan
 - Identify opportunities with other departments
 - Identify unfunded needs for bond planning

Data-Driven Solutions

- What causes the problem?
- Which missions (flood, erosion, water quality) are impacted?
- Do partnership opportunities exist?
- What is the most effective and feasible solution?



55 Capital solution types included in inventory

38 Programmatic solutions types included in inventory

58 Regulatory solutions types included in inventory

Project Solutions



Storm Drain Improvements



Stream Restoration / Stabilization Projects



Low-Water Crossing Upgrades

Program Solutions



Historia * Cinemantes * Inviter * Centact * Lence * Open Data * Alerta Are Len a Placetane?*

| Property | Pro



Spills Response

Flood Early Warning

Erosion Repair Crews

Regulatory Solutions



17

Proposal for 2021 Update

2001: Council adopted original plan

- Established goals and objectives, technical data, prioritized problem areas, preferred solution protocols, and recommendations
- Public input through a Citizen's Advisory Group, telephone survey, and meetings
- 18 core watersheds only

2015: Major plan update

- Accounted for revised prioritization methodologies, updated data, and implemented recommendations
- All watersheds in City of Austin jurisdiction
- Reviewed and approved by the Environmental Commission

2021: Proposed Comprehensive Update

- Phase 1: Minor Revisions (2019)
- Phase 2: Public Engagement (2020)
- Phase 3: Comprehensive Update (2021)

Master Plan 2021 Update Phase 2: Public Engagement

- Items for community discussion likely include:
 - Overall community vision for watershed protection
 - Revisiting goals and objectives
 - Updating findings and recommendations
 - Revising problem score methodology & integrating equity
 - Incorporating climate change considerations
- Review and consideration for approval by the Environmental Commission

Questions?

Matt Hollon

Watershed Protection Department City of Austin (512) 974-2212

matt.hollon@austintexas.gov