

Congress Avenue Urban Design Initiative

Pedestrian Advisory Council May 6th 2019



The proposed Amenity Area in the Congress Avenue Urban Design Initiative opens up many possibilities on Congress





Congress is already evolving... Pocket Patios are appearing



...the 2018 PARK(ing) Day event received many applications on Congress









We could use existing parking spaces on Congress as non-car "flexi-spaces" for: commerce...









...and more creative/uncommon uses such as entertainment, art, relaxation spaces, and bathrooms




These kiosks are used at the Winter Village event in Bryant Park, midtown Manhattan



These kiosks can house uses such as small businesses, and they define space well



Such kiosks could be used for many purposes on Congress's flexi-spaces - eg. tourist info, restaurants, meeting rooms, etc.



Fully developing the Amenity Area could eventually produce an inviting pedestrian realm as pictured above

SF's Market Street plan would ban private cars, add bike lanes

By Michael Cabanatuan Updated 6:27 am PDT, Wednesday, August 2, 2017



Better Market Street proposes new paving, a reinvigorated tree canopy and widened sidewalks that incorporate a sidewalk level bicycle facility; site furnishings, plantings and activated sidewalk space will serve as a buffer between the pedestrian throughway and the bicycle zone designed for users aged 8 to 80.





Pedestrian Zone Parking Travel Lane Travel Lane Travel Travel Travel Travel Lane Parking Pedestrian Zone

...So we can certainly be more progressive than just removing one vehicle lane on Congress



Pedestrian Zone Travel Lane Travel/Turn Lane Travel Lane Travel Lane Pedestrian Zone

For instance, a 4-lane street creates significant amounts of new space for pedestrians, flexi-spaces, and bike lanes



Congress is clearly a great place for street events. We should encourage more of these on Congress

Downtown Detroit winter markets open with food and drinks, gifts, home decor and more

ANISA JIBRELL 💆 in 🖂

- · Markets open Thursday and run through Jan. 13
- 75 percent of the small businesses in the markets this year are run by women
- Approximately 34 small businesses have pop-ups at the market this year





This "Festival Street" in Portland OR is designed to make closing the street to traffic easy



Pedestrians and bikes can mix when the street is properly designed

Pocket Patios

+

PARK(ing) Day

+


Street events











Many world-class cities turned auto-streets into pedestrian-only public spaces. For example, New York City in the past...





Charlottesville, Virginia in the past...




Charlottesville, Virginia today...



Boulder, Colorado in the past



Boulder, Colorado today...



And perhaps one day, Congress Avenue could become...



A car-free public space. More information on these ideas: Pedestrian Advisory Council's May 2019 recommendation

Pedestrian Advisory Council (PAC) Recommendation:

Congress Avenue Urban Design Initiative

WHEREAS, the purpose of the Pedestrian Advisory Council (PAC) is to advise the City of Austin on pedestrian planning, policy, design, funding, education, and enforcement efforts regarding the creation, maintenance, and operation of pedestrian facilities;

WHEREAS, Congress Avenue is the iconic main street of Texas which should be a thriving social, civic, and commercial center but which is currently underperforming in these regards;

WHEREAS, much of Congress is a poor commercial environment characterized by long blank walls, large single-use buildings with few entrances, and street-facing parking lots;

WHEREAS, Congress should be a people-first street but most space is currently allocated to automobiles, even though it is not an important cross-town route and other arterial streets are located close by, which induces driving and encourages high traffic speeds while endangering pedestrians and other road-users and much or all of this road space would be better utilized for more socially and economically productive purposes;

WHEREAS, many world-class cities feature centrally-located car-free public spaces in their downtown areas to facilitate basic human needs such as people-watching, making and meeting with friends, enjoying activities and culture, engaging in political activities, and shopping;

WHEREAS, no matter what their age, physical ability, income level, and cultural background, all people should be equally able to safely and conveniently visit and linger on Congress Avenue and partake in a rich variety of experiences;

WHEREAS, infrastructural and regulatory changes would allow a diverse array of community members to have a "right to the city" to test and integrate new ideas and perspectives on Congress on an ongoing basis, allowing the street to evolve constantly and gradually over time, such changes including reallocating travel lanes to other uses and sidewalk-area experimentations;

WHEREAS, most effectively improving Congress Avenue also requires changes to the surrounding area, as well as on Congress itself;

WHEREAS, a comprehensive parking strategy would utilize parking more productively near Congress and the car parking spaces on Congress would be better used for other purposes;

WHEREAS, converting downtown streets from one-way to two-way can improve pedestrian safety, slow traffic speeds, reduce vehicle miles traveled, and improve business;

WHEREAS, certain areas of Congress are dangerous, especially for pedestrians and bicyclists, and warrant near-term safety fixes;

WHEREAS, the Congress Avenue Design Initiative has made substantial progress in identifying a compelling vision for Congress and is an important project whose outcome will be crucial for Austin's future;

NOW, THEREFORE, BE IT RESOLVED, the Pedestrian Advisory Council recommends the following elements be included in the Congress Avenue Urban Design Initiative:

- The amenity area proposed in the Design Initiative feature "flexi-spaces", of at least the same number as current parking spaces, that contain small kiosks and other temporary structures and which can be used for a curated balance of revolving commercial and non-commercial purposes such as art galleries; performance spaces; children's activities; public gathering spaces and bookable meeting rooms; visitor information; police services; and cafes, restaurants, and other types of businesses
- Prior to the installation of flexi-spaces, fund a PARK(ing) Day program that includes temporary conversion of all parking spaces on Congress to other uses
- To maintain continuity with the proposed number of vehicle lanes on the Ann W. Richards
 Congress Avenue Bridge, the number of vehicular lanes on the rest of Congress to the north be
 reduced or reconfigured such that space is reallocated to wider sidewalks, a wider amenity area,
 protected bicycle lanes, and other elements
- Encourage regular street events and fund a City-organized Open Streets program that test the
 degree to which a portion of Congress could function as a permanent or semi-permanent car-free
 space by converting the blocks between 7th and 11th Streets to a "festival streets" design and by
 creating regulations that reduce the burdens of organizing street events and encourage such
 events to occur more often, for a broader range of time periods, and with wider programmatic
 variety
- On Congress between 10th and 11th Streets, work with the State of Texas to replace the rows of
 parking spaces closest to the sidewalk with small street-facing sidewalk-accessible building
 structures to be used for a variety of purposes or in some other way activate the street to a more
 optimal use than a surface parking lot
- Discourage vacant properties and storefronts on Congress
- The City of Austin execute a comprehensive downtown parking strategy that integrates the PAC's parking recommendations made in February 2019
- All streets identified in the City of Austin Downtown Austin Master Plan for one-way to two-way conversion undergo such a conversion
- Install public restrooms every couple of blocks

 Funding for upgrading Congress be obtained and allocated in portions that reflect certain priorities, such as near-term safety improvements being made as soon as possible on Congress at any location that is unsafe and/or where death or serious injuries have occurred, conversion of all parking spaces into car-free flexi-spaces, and regulatory changes to encourage street events.

Date of Approval: May 6, 2019

Vote: 7 - 0 with Mulcahy absent

Attest:

Jay Blazek Crossley, Pedestrian Advisory Council Chair