B-03 1 of 23

#### ZONING CHANGE REVIEW SHEET

<u>CASE:</u> C14-2019-0137 -- Delwau RV Park <u>Z.A.P. DATE:</u> January 7, 2020

ADDRESS: 7715 Delwau Lane AREA: 11.9 acres

**DISTRICT AREA:** 1

OWNER: Delwau LLC (Noah Zimmerman)

APPLICANT: South Llano Strategies (Glen Coleman)

ZONING FROM: SF-2 TO: CS-MU-CO

As part of the proposed rezoning, the Applicant proposes the following conditional overlay:

The following land uses shall be prohibited on the subject property: Funeral services, Exterminating services, Pawn shop services, Bail bond services, Building maintenance services, Automotive rentals, Automotive repair services, Automotive sales, Automotive washing (of any type), Commercial blood plasma center, Commercial off-street parking, Construction sales and services, Drop-off recycling collection facility, Electronic prototype assembly, Equipment repair services, General retail sales (General), Kennels, Laundry services, Medical offices—exceeding 5,000 sq/ft of gross floor space, Offsite accessory parking, Service station, Vehicle storage, Limited warehousing and distribution, College and university facilities, Hospital services (General), Hospital services (Limited), Maintenance and service facilities, Residential treatment, Safety services, Transitional housing, Group home- Class II, Multifamily residential, and Transportation terminal. Alternative financial services, Electronic testing, and Monument retail sales.

#### SUMMARY STAFF RECOMMENDATION:

The Staff's recommendation is to grant the rezoning as requested with the condition that the site be subject to the conditions outlined in the Neighborhood Traffic Analysis (NTA) memorandum. (*Please see Exhibit D- NTA Memorandum*).

## **ZONING & PLATTING COMMISSION RECOMMENDATION:**

January 7, 2020:

December 3, 2019: To grant postponement to January 7, 2020 as requested by Staff, on consent.

## **CITY COUNCIL DATE:**

January 23, 2020:

ORDINANCE READINGS: 1st 2nd 3rd

**ORDINANCE NUMBER:** 

**CASE MANAGER:** Heather Chaffin **PHONE:** 512-974-2122

e-mail: heather.chaffin@austintexas.gov

## **ISSUES:**

A rezoning application for CS-MU and CS-1 zoning was submitted for this property in January 2018. At that time, the Applicant proposed developing a campground with a portion of the site used for food trucks, limited retail options, and would allow the property owner to serve alcohol (CS-1 zoning). The request was recommended by Staff and the Zoning and Platting Commission (ZAP) but denied at City Council. The Applicant is no longer requesting CS-1 zoning for the property.

The property is located on the northern shore of the Colorado River and has significant areas of floodplain and water quality buffers. Consequently, approximately 3.96 acres of the 11.9 acre site cannot be developed with buildings or other impervious cover. Delwau Lane, which provides vehicular access to the property, is substandard and not scheduled for City improvements (*Please see Exhibit C- Owner's letter*).

## **DEPARTMENT COMMENTS:**

The proposed rezoning tract is located on the south side of Delwau Lane, approximately <sup>3</sup>/<sub>4</sub> mile east of Ed Bluestein Boulevard. Boggy Creek and the Colorado River form the western and southern boundaries of the rezoning tract. The property is zoned SF-2 and is undeveloped except for a cluster of vacant commercial buildings that are in disrepair, gravel parking, and abandoned rail lines.

Immediately east of the property is land owned by Driveway Austin Motorsports, a racetrack and driving school. The property owned by Driveway Austin includes areas zoned GO, GR, and LI, as well as an undeveloped SF-2 tract adjacent to the proposed rezoning tract. Delwau Lane ends at the Driveway Austin. North of the rezoning tract, across Delwau Lane, is the Walnut Creek Greenbelt, which includes Southern Walnut Creek Trail #8, and is zoned P. To the west, across Boggy Creek, is property zoned SF-2. Approximately four of these properties are developed with single family residential. Further west and also zoned SF-2 is Urban Roots Farm. Also west of the site is land owned by the City of Austin Parks and Recreation Department that is zoned P. (*Please see Exhibits A and B- Zoning Map and Aerial Map*).

Staff recommends the CS-MU-CO rezoning request for the subject tract because CS zoning is the most restrictive zoning category that permits campground land use. The Applicant has proposed that several of the more intense land uses permitted in CS be prohibited. The addition of –MU provides flexibility to provide permanent residences in the campground. This mix of land uses provides new services in this area and provides a transition from the residential areas to the west and the racetrack to the east. Finally, per the NTA memorandum, the property owner of this parcel will be required to dedicate a public access easement to expand Delwau Lane at time of site plan. (*Please see Exhibit D- NTA Memorandum*)

Staff has received correspondence from neighbors in support of the rezoning request. (*Please see Exhibit E- Correspondence*).

### BASIS OF RECOMMENDATION

1. The proposed zoning should be consistent with the purpose statement of the district sought.

CS is the least intensive zoning category that allows the proposed campground use.

2. Zoning should promote a transition between adjacent and nearby zoning districts, land uses, and development intensities.

This mix of land uses provides new services in this area, and provides a transition from the residential areas to the west and the racetrack to the east.

## EXISTING ZONING AND LAND USES:

	ZONING	LAND USES
Site	SF-2	Vacant
North	P	Walnut Creek Greenbelt
South	Not Applicable	Colorado River
East	SF-2, GO, LI, GR	Racetrack/Driving School
West	SF-2	Single family residential, Urban farm

### CASE HISTORIES:

NUMBER	REQUEST	ZAP COMMISSION	CITY COUNCIL
C14-2018- 0002 Delwau Campgrounds	SF-3 to CS-MU and CS-1-MU	MAY 15, 2018: TO GRANT CS-MU-CO AND CS-1-MU-CO, WITH CONDITIONS. 1. NTA, 2. PROHIBIT ALL LAND USES EXCEPT: CAMPGROUND, LIMITED RESTAURANT (NO LARGER THAN 5,000 S.F.), CONVENIENCE SALES (NO LARGER THAN 5,000 S.F.), RELIGIOUS ASSEMBLY, TELECOMMUNICATIONS TOWER, LOCAL UTILITY SERVICES, FAMILY HOME, GROUP HOME CLASS I- GENERAL, GROUP HOME CLASS II. 3. PERMIT COCKTAIL LOUNGE USE ON THE CS-1-MU-CO TRACT; A BUILDING FOR THIS USE SHALL BE NO LARGER THAN 600 S.F. (7-1-2) [S. LAVANI-1ST, A. AGUIRRE- 2 <sup>ND</sup> ; B. GREENBERG-NAY; J. KIOLBASA AND D. KING- ABSTAIN. D. BREITHAUPT- ABSENT]	AUGUST 23, 2018: TO DENY THE ZONING REQUEST (6-5) [HOUSTON- 1st, POOL- 2nd] ADLER, CASAR, GARZA, FLANNIGAN AND RENTERIA- NAY
C14-2016-	GO to GR	August 2, 2016: TO GRANT GR DISTRICT	September 22, 2016: To
0017 Driveway		ZONING AS REC BY STAFF, ON CONSENT. (8-0) [B. Evans- 1 <sup>st</sup> , S. Lavani- 2 <sup>nd</sup> . G. Rojas, B.	grant GR on consent (10-0) [Houston-1 <sup>st</sup> , Casar-
Austin		Greenberg, and J. Kiolbassa- Absent]	2 <sup>nd</sup> ; Troxclair- Absent]

AREA STUDY: N/A NTA: Attached- Exhibit D

WATERSHED: Colorado River

# **EXISTING STREET CHARACTERISTICS:**

Name	ROW	Pavement	Classification	Sidewalks	Bike Route	Capital Metro
						(within ¼ mile)
Delwau	Varies	17'	Local	No	No	No
Lane						

#### **NEIGHBORHOOD ORGANIZATIONS:**

Austin Heritage Tree Foundation Del Valle Community Coalition
Austin Neighborhoods Council Friends of Austin Neighborhoods

Bike Austin Imperial Valley Neighborhood Association SEL Texas Sierra Club, Austin Regional Group

FRS Property Owners Association Del Valle ISD

Austin ISD

Lower Boggy Creek Neighborhood Association East MLK Combined Neighborhood Contact Team

#### ADDITIONAL STAFF COMMENTS

## Comprehensive Planning

Imagine Austin: The Growth Concept Map identifies does not identify this area as being located within a Activity Center or Corridor. However, the overall goal of the Imagine Austin Comprehensive Plan (IACP) is to achieve 'complete communities' across Austin, where housing, services, retail, jobs, entertainment, health care, schools, parks, and other daily needs are within a convenient walk or bicycle ride of one another. Imagine Austin states, "While most new development will be absorbed by centers and corridors, development will happen in other areas within the city limits to serve neighborhood needs and create complete communities. Infill development can occur as redevelopment of obsolete office, retail, or residential sites or as new development on vacant land within largely developed areas. New commercial, office, larger apartments, and institutional uses such as schools and churches, may also be located in areas outside of centers and corridors. The design of new development should be sensitive to and complement its context. It should also be connected by sidewalks, bicycle lanes, and transit to the surrounding area and the rest of the city."

The following Imagine Austin policies are taken from Chapter 4 of the IACP, which specifically discusses recreation:

□CFS P41. Ensure and increase equitable access to and opportunities for arts,	recreation,
and leisure activities for all ages throughout the City.	

□CFS P45. Expand the amount of permanently protected natural and environmentally sensitive areas for use as open space and passive recreational areas.

Imagine Austin policies appear to support a variety of land uses outside Activity Centers and Corridors, including recreational areas, campgrounds and commercial areas.

### Transportation

TR1. A Neighborhood Traffic Analysis is required for this project. (Attached)

TR2. It appears that the existing road is within a public right-of-way easement. FYI – Delwau Lane is adjacent to Southern Pacific Railroad ROW. The ROW for the railroad is not City of Austin ROW.

TR3. Additional right-of-way maybe required at the time of subdivision and/or site plan.

TR4. Per Ordinance No. 20170302-077, off-site transportation improvements and mitigations may be required at the time of site plan application.

TR5. At the time of submittal of any site plan on the Property, a traffic impact analysis (TIA) may be required if the proposed development or uses on the Property, considered cumulatively with all existing or previously authorized development and uses, generates traffic that exceeds 2,000 trips per day.

TR6. The proposed Colorado River Trail is located near this site. Nadia Barrera, Urban Trails, Public Works Department and Nathan Wilkes, Bicycle Program, Austin

Transportation Department may provide additional comments regarding bicycle and pedestrian connectivity per the Council Resolution No. 20130620-056.

TR8. FYI – At the time of the site plan application, sidewalks and driveways shall be constructed according to City of Austin standards.

TR1.	Existing	Street	Characte	eristics:

Name	ROW	Pavement	Classification	Sidewalks	Bike Route	Capital Metro (within ¼ mile)
Delwau Lane	Varies	17'	Local	No	No	No

#### Site Plan

SP1 Site plans will be required for any new development other than single-family or duplex residential.

SP2 Any development which occurs in an SF-6 or less restrictive zoning district which is located 540-feet or less from property in an SF-5 or more restrictive zoning district will be subject to compatibility development regulations.

#### **COMPATIBILITY**

SP3 The site is subject to compatibility standards. Along the east and west property lines, the following standards apply:

- No structure may be built within 25 feet of the property line.
- No structure in excess of two stories or 30 feet in height may be constructed within 50 feet of the property line.
- No structure in excess of three stories or 40 feet in height may be constructed within 100 feet of the property line.
- No parking or driveways are allowed within 25 feet of the property line.
- A fence, berm, or dense vegetation must be provided to screen adjoining properties from views of parking, mechanical equipment, storage, and refuse collection.
- For a structure more than 100 feet but not more than 300 feet from property zoned SF-5 or more restrictive, 40 feet of height are allowed plus one foot for each 10 feet of distance in excess of 100 feet from the property zoned SF-5 or more restrictive.
- An intensive recreational use, including a swimming pool, tennis court, ball court, or playground, may not be constructed 50 feet or less from adjoining SF-3 property.
- Additional design regulations will be enforced at the time a site plan is submitted.

## AIRPORT OVERLAY

The site is located within Austin-Bergstrom Overlay {CCLUA}. No use will be allow that create electrical interference with navigational signals or radio communications between airport and aircraft, make it difficult for pilots to distinguish between the airport lights and others, result in glare in the eyes of pilots using the airport, impair visibility in the vicinity of the airport, create bird strike hazards or otherwise in any way endanger or interfere with the landing, taking off, or maneuvering of aircraft intending to use the Austin-Bergstrom Airport. Height limitations and incompatible uses with each Airport Overlay zone are established in the Airport Overlay Ordinance. For more information, contact Kane Carpenter, Airport Planner at 512-530-6621. Approval from ABIA is required prior to site plan approval.

#### Environmental

1. The site is not located over the Edwards Aquifer Recharge Zone. The site is in the Colorado River Watershed and is classified as a Suburban Watershed by Chapter 25-8 of the City's Land Development Code.

2. Under current watershed regulations, development or redevelopment on this site will be subject to the following impervious cover limits:

Development Classification	% of Gross Site Area	% of Gross Site Area
		with Transfers
Single-Family	50%	60%
(minimum lot size 5750 sq. ft.)		
Other Single-Family or Duplex	55%	60%
Multifamily	60%	70%
Commercial	80%	90%

- 3. According to floodplain maps there is a floodplain within the project location. According to COA GIS, portions of the property are located in the Critical Water Quality Zone. Development with the CWQZ is limited per LDC 25-8.
- 4. Standard landscaping and tree protection will be required in accordance with LDC 25-2 and 25-8 for all development and/or redevelopment.
- 5. Trees will likely be impacted with a proposed development associated with this rezoning case. Please be aware that an approved rezoning status does not eliminate a proposed development's requirements to meet the intent of the tree ordinances. If further explanation or specificity is needed, please contact the City Arborist at 512-974-1876. At this time, site specific information is unavailable regarding other vegetation, areas of steep slope, or other environmental features such as bluffs, springs, canyon rimrock, caves, sinkholes, and wetlands.
- 6. Under current watershed regulations, development or redevelopment requires water quality control with increased capture volume and control of the 2 year storm on site.

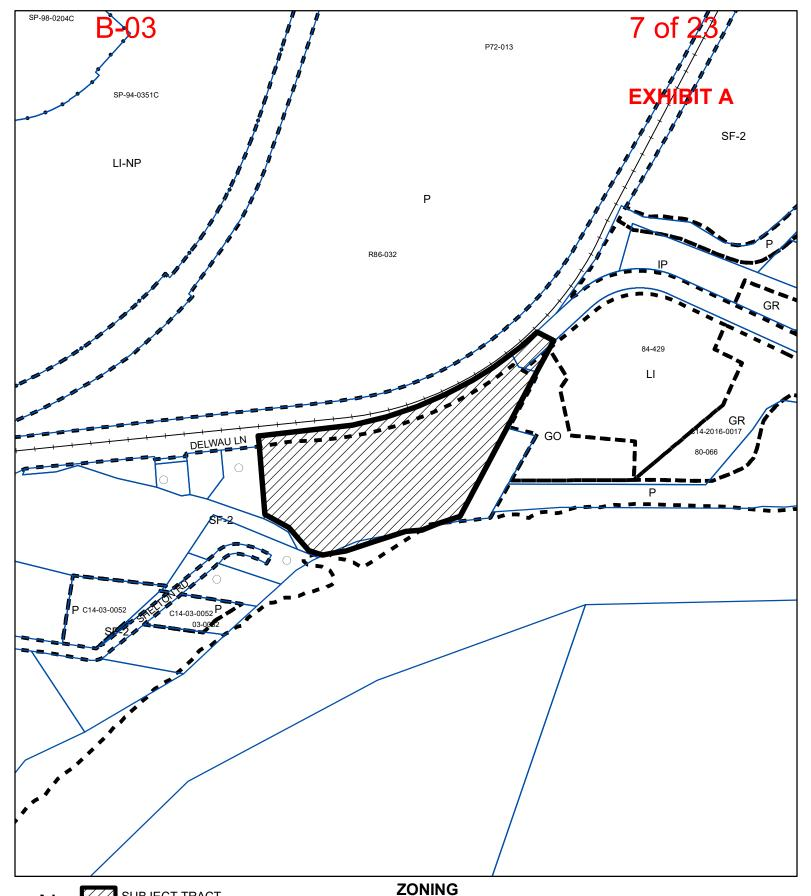
#### Water and Wastewater

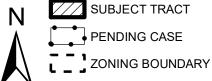
FYI: The landowner intends to serve the site with City of Austin water utilities. There is currently no public wastewater service available to this tract. The landowner, at own expense, will be responsible for providing any water and wastewater utility improvements, offsite main extensions, water or wastewater easements, utility relocations and or abandonments required by the proposed land use. Depending on the development plans submitted, water and or wastewater service extension requests may be required. Water and wastewater utility plans must be reviewed and approved by Austin Water for compliance with City criteria and suitability for operation and maintenance. All water and

wastewater construction must be inspected by the City of Austin. The landowner must pay the City inspection fee with the utility construction. The landowner must pay the tap and impact fees once the landowner makes an application for Austin Water utility tap permits.

## INDEX OF EXHIBITS TO FOLLOW

- A. Zoning Map
- B. Aerial Exhibit
- C. Owner's Letter
- D. NTA Memorandum
- E. Correspondence





ZONING CASE#: C14-2019-0137

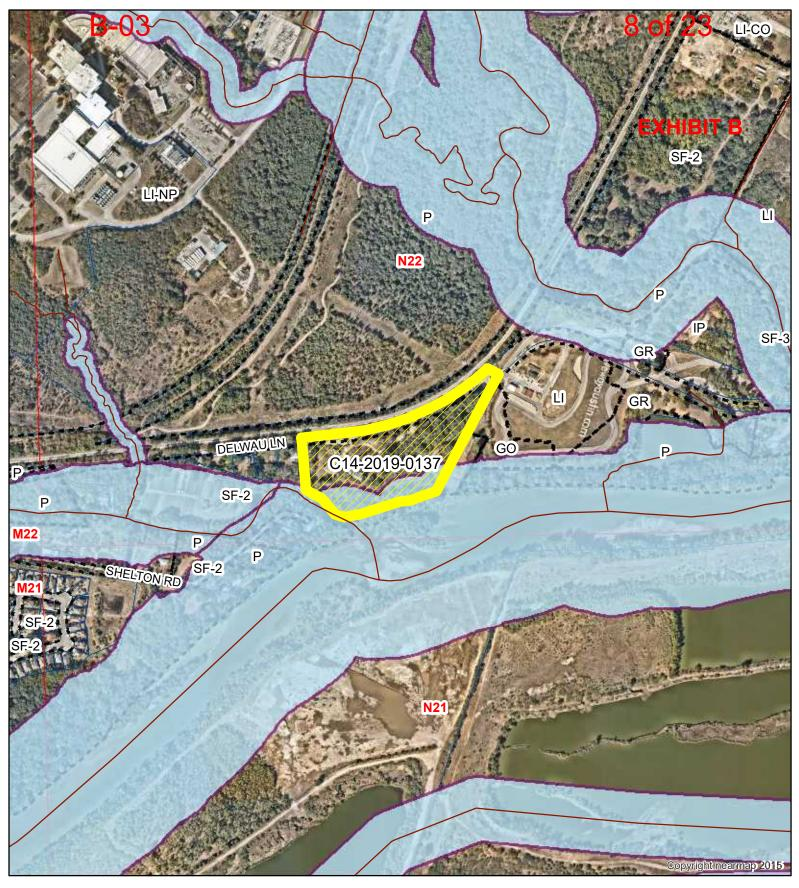
This product is for informational purposes and may not have been prepared for or be suitable for legal, engineering, or surveying purposes. It does not represent an on-the-ground survey and represents only the approximate relative location of property boundaries.



This product has been produced by CTM for the sole purpose of geographic reference. No warranty is made by the City of Austin regarding specific accuracy or completeness.



Created: 10/9/2019







## **Delwau RV Park**

ZONING CASE#: C14-2019-0137 LOCATION: 7715 Delwau Ln SUBJECT AREA: 11.92 Acres

GRID: N22

MANAGER: Heather Chaffin



## South Llano Strategies

## **EXHIBIT C**

Jerry Rusthoven
Planning and Zoning Department
City of Austin

Re: 7715 Delwau Lane (was C14-2018-0002)

We are excited to have the opportunity to bring back for your consideration our extended stay RV park project at 7715 Delwau Lane. We're requesting you and your team's support in rezoning the property from SF-2 to CS-MU.

This request is almost identical to the one we made last year in C14-2018-0002; it differs only in that we are no longer asking for a portion of the site to be CS-1. Our request is for CS-MU. Should you or your team desire to add a conditional overlay to the zoning, we would ask to remain closely within the footprint of the last CO, and honor compromises and commitments we made to stakeholders, neighbors and to the Zoning and Platting Commission in 2018.

The relevant transportation analyses from the previous case are attached, and conditions on the lane have not changed in any way.

We anticipate up to 80 spaces of mixed RVs and tiny homes.

The site will not contain manufactured homes.

We are seeking the -MU combining district in order to have the flexibility for a limited amount of housing on the site should we decide to construct a permanent home for a caretaker or manager.

In addition to the RVs, we anticipate a small office, a small market, a coffee shop, one or two food trucks, a community/area playground, and a small restaurant or sandwich shop. The site will also include a low-impact access point to the Colorado River for canoes and kayaks.

We hope this is a project you and a variety of community stakeholders will be excited to support.

Thank you for your consideration,

Glen Coleman South Llano Strategies glen@southllano.com

Josiah Stevenson South Llano Strategies josiah@Southllano.com B-03 10 of 23



**EXHIBIT D** 

#### **MEMORANDUM**

To: Heather Chaffin, Case Manager CC: Glen Coleman, Amber Mitchell

**FROM:** Justin Good, P.E. **DATE:** December 6, 2019

**SUBJECT:** Neighborhood Traffic Analysis for Delwau Campgrounds

Zoning Case # C14-2019-0137

The Transportation Development Services division has performed a Neighborhood Traffic Analysis for the above referenced case and offers the following comments.

The 11.92-acre site is located at 7715 Delwau Lane in east Austin. The applicant is proposing to change the zoning from SF-2 to CS-MU. The applicant proposes developing an RV park and restaurant on the CS-MU. Vehicular access to the site shall be to and from Delwau Lane. The subject property is bounded by Delwau Lane to the north, the Colorado River to the south, and the residential neighborhood to the west.

#### **Roadways**

Delwau Lane is classified as a Level 1 roadway and measures 20 feet in width. The speed limit of Delwau Lane is 25 MPH adjacent to the property. There are no sidewalks on both sides of Delwau Lane, however there is a Tier 1 Urban Trail along a portion of the road. Shelton Road is classified as a Level 1 roadway. Shelton Road measures 25 feet in width and is stop-controlled at its intersection with Delwau Lane. The assumed speed limit is 25 MPH. There are no sidewalks on both sides of Shelton Road. The average 24-hour count traffic volume on Delwau Lane was 140 vehicles per day, based on data collected from April 17, 2018 to April 19, 2018.

#### **Trip Generation and Traffic Analysis**

Based on the Institute of Transportation Engineer's <u>Trip Generation Manual</u>, <u>10<sup>th</sup> Edition</u>, the proposed 80 RV spots and 1,200 SF of restaurant will generate 321 vehicle trips per day.

B-03 11 of 23

Table 1.					
Land Use	Size	Unadjusted Trip Generation			
Campground/Recreational Vehicle Parking	80 RV Spots	220			
Restaurant	1,200 SF	101			
TOTAL		321			

Table 2 represents the expected distribution of the 321 trips:

Table 2				
Street	Traffic Distribution by Percent			
Delwau Lane	100%			
TOTAL	100%			

Table 3 represents a breakdown of existing traffic on Delwau Lane, proposed site traffic, total traffic after development, and percentage increase in traffic.

Table 3					
Street	Existing Traffic (vpd)	Proposed New Site Traffic to each Roadway	Overall Traffic	Percentage Increase in Traffic	
Delwau Lane	140	321	461	329%	

According to Section 25-6-116 of the Land Development Code, streets which have pavement width of less than 30 feet are considered to be operating at an undesirable traffic level if the average daily traffic volume for such roadways exceeds 1,200 vehicles per day. Based on the values in Table 3, Delwau Lane is currently operating at a desirable level and will continue to do so with the addition of site traffic. In order to account for increased traffic in the area due to site traffic, recommendations for mitigations and improvements are presented in the following section.

## **Recommendations/Conclusions**

- 1. The estimated number of daily trips generated by this site in combination with the existing traffic on Delwau Lane exceeds the thresholds set forth in the LDC 25-6-116.
- 2. This NTA memorandum findings are based upon an assumed proposed intensity of RV park and on-site dining facilities.
- 3. In order to provide for improved vehicular, pedestrian, and bicycle access along Delwau Lane in support of this development, the applicant shall provide the following items at the time of the site plan application:
  - a. Dedicate a public access easement (PAE) at least 35 feet in width from the west property line to the east property line. The width of the PAE may increase to include the required pavement width and pedestrian access routes.
  - b. Construct Delwau Lane from the west property line to the east property line to the dimensions of a local street, as set forth in the City of Austin Transportation Criteria Manual.

B-03 12 of 23

- c. Provision of ADA compliant and accessible pedestrian access along Delwau Lane to minimize conflict with vehicular traffic.
- 4. Driveways design, dimension, and spacing shall comply with the criteria as set forth in the City of Austin Transportation Criteria Manual.
- 5. Development of this property should not vary from the approved uses, nor exceed the approved intensities and estimated traffic generation assumptions within this NTA staff memorandum, including land uses, trip generation, trip distribution, traffic controls, and other identified conditions.
- 6. The findings and recommendations of this NTA memorandum remain valid until May 25, 2023, after which a revised NTA or addendum may be required.
- 7. The City Council may deny an application if the neighborhood traffic analysis demonstrates that the traffic generated by the project combined with existing traffic exceeds the desirable operating level established on a residential local or collector street in the neighborhood traffic analysis study area.
- 8. Improvements shall not exceed the impact of demand placed on thoroughfare system. All required improvements shall not exceed Rough Proportionality per LDC Section <u>25-6-101</u> (*Mitigation of Transportation Impacts*).

If you have any questions or require additional information, please contact me at 974-1449.

Justin Good, P.E.

Transportation Development Engineer – Lead: South

**Austin Transportation Department** 

# **EXHIBIT E**

July 18, 2018

The Hon. Mayor, Mayor Pro Tem

And the Hon. Austin City Council

Re: In Support of Delwau Campgrounds

Dear Mayor and Council:

I am writing to you as a homeowner in the Knollwood on the Colorado subdivision and a Delwau Lane neighbor.

We are a community of over 150 homes near the entrance of Delwau Lane and we do not have any commercial options within walking distance.

Our neighborhood would benefit a great deal from a project that brought together a local gathering space, a small market, food and drink options, a children's playground, and other communityminded activities. We are also excited about the possibility of another river access point nearby with adequate parking and the additional security.

Please limit any intense commercial uses on Delwau Lane, but please support any entitlements needed to make this project come to fruition.

Thank you for your service!

Sincerely,

Name Kacie Pattavina Address 2725 Lane City Dr. Austin, TX 78768

Signature Matter

14 of 23

July 18, 2018

The Hon. Mayor, Mayor Pro Tem

And the Hon. Austin City Council

Re: In Support of Delwau Campgrounds

Dear Mayor and Council:

I am writing to you as a homeowner in the Knollwood on the Colorado subdivision and a Delwau Lane neighbor.

We are a community of over 150 homes near the entrance of Delwau Lane and we do not have any commercial options within walking distance.

Our neighborhood would benefit a great deal from a project that brought together a local gathering space, a small market, food and drink options, a children's playground, and other communityminded activities. We are also excited about the possibility of another river access point nearby with adequate parking and the additional security.

Please limit any intense commercial uses on Delwau Lane, but please support any entitlements needed to make this project come to fruition.

Thank you for your service!

Sincerely,

Name Dearna William)

Address Too Find City Band
Signature

baving options to do so cluse by is a plus. Being able to walk to support a lived farm with produce, ux a local coffee shop right around the corner is defenitly a bonefit for up. And we also radize that this will never turn into anything such as a large triffic inclining.

We hope you consider this as I can definitely in favor of this

Sincerely.

Sarah Wieszczak

6810 Bry City Bend

July 18, 2018

The Hon. Mayor, Mayor Pro Tem

And the Hon. Austin City Council

Re: In Support of Delwau Campgrounds

Dear Mayor and Council:

I am writing to you as a homeowner in the Knollwood on the Colorado subdivision and a Delwau Lane neighbor.

We are a community of over 150 homes near the entrance of Delwau Lane and we do not have any commercial options within walking distance.

Our neighborhood would benefit a great deal from a project that brought together a local gathering space, a small market, food and drink options, a children's playground, and other communityminded activities. We are also excited about the possibility of another river access point nearby with adequate parking and the additional security.

Please limit any intense commercial uses on Delwau Lane, but please support any entitlements needed to make this project come to fruition.

Thank you for your service!

Sincerely,

Name Time Krista Muloney

Address 2517 Winchell Lane

Signature // //

B-03 17 of 23

7/12/18

The Hon, Mayor, Mayor Pro Ten And the Hon, Austin City Council

Re In support of campground and CS-1

Dear Mayor and Council:

I am writing to you as a homeowner in the Knollwood on the Colorado subdivision and a Delwau Lane neighbor.

I am in support of this development. I believe that it will add culture and an eco friendly environment for people in the community to gather and possibly a place for children to play. It will also provide public access to the river that does not have to access the residential streets of our community.

The development could possibly support local business in the form of foods beers and wine. It would be beneficial if it had 24hr surveillance. This would be good for both the development and the neighboring community.

Sincerely,

Austin Sheffield 2713 Highland Haven Dr.

Austin, TX 78725

B-03 18 of 23

Dear Mayor and Council

Colorado subdivisión and a Delwan Larre neighbor.

I am in support of this development. With the potential to enhance the space without overdeveloping the area, the campground could offer its visitors the apportunity to come enjoy this beautiful and some place, and fulful some needs | wants of its neighbors and community.

Primitive, public access to the Colorado River provided by the campground would help to draw some of the liver trustice from our residential streets. One of the activities my lamily, friends and I enjoy the most is time spent floating the river. The campgrounds location would allow knowled residents a perfect float to a draw stream take out point with local beer faine, coffee and sandwickes conveniently available

eve of the missing items from our otherwise great neighborhood is a play place for the hid. Allowing us access to the campgionnels play area jives both my kirds and I a sprice for cutcher activity and a port to galler with friends and family without the hassle of thiring on 183.

society and security are major factors to consider conent developments make their long to or near our neighburhood. The area near Delivar Lane has suffered due to over ite. Added security cameras and surveillance onsite born polsme at ease and gives me confidence my family and

19 of 23

July 15, 2018

The Hon. Mayor, Mayor Pro Tem And the Hon. Austin City Council

In Support of Delwau Campgrounds Dear Mayor and Council, I am writing to you as a homeowner in the Knollwood on the Colorado subdivision and a Delwau Lane neighbor.

We are a community of over 150 homes near the entrance of Delwau Lane and we don't have any commercial options within walking distance.

Our neighborhood would benefit a great deal from a project that brought together a local gathering space, a small market, food and drink options, a children's playground, and other community-minded activities. We are also excited about the possibility of another river access point nearby with adequate parking and the additional security.

Please limit any intense commercial uses on Delwau Lane, but please support any entitlements needed to make this project come to fruition.

Thank you for your service!

Sincerely,

Brian Lin 6413 Alleyton Drice 78725 Address

Signature

20 of 23

July 15, 2018

The Hon. Mayor, Mayor Pro Tem And the Hon. Austin City Council

In Support of Delwau Campgrounds Dear Mayor and Council, I am writing to you as a homeowner in the Knollwood on the Colorado subdivision and a Delwau Lane neighbor.

We are a community of over 150 homes near the entrance of Delwau Lane and we don't have any commercial options within walking distance.

Our neighborhood would benefit a great deal from a project that brought together a local gathering space, a small market, food and drink options, a children's playground, and other community-minded activities. We are also excited about the possibility of another river access point nearby with adequate parking and the additional security.

Please limit any intense commercial uses on Delwau Lane, but please support any entitlements needed to make this project come to fruition.

Thank you for your service!

Sincerely,

Name Hildry Vonstone

Address 2400 Forsom Bnd 78725

Signature And Vonstone

21 of 23 B-03

Commission and Council,



Thank you for your service.

We support a zoning change for 7715 Delwau Lane to Limited CS (Commercial Services) in order to allow for a community minded campground project, including a portion of CS-1 to serve the residents and surrounding area.

The Delwau Lane neighborhood would benefit from a gathering space allowing food trucks, coffee, beer and wine. We are also excited about their commitment to working with the neighborhood and supporting our local farm.

Please support this endeavor.

Sincerely,

BRIAN FUANS 6501 + 6705 Regione Pl

B-03 22 of 23

Commission and Council,

Thank you for your service.

We support a zoning change for 7715 Delwau Lane to Limited CS (Commercial Services) in order to allow for a community minded campground project, including a portion of CS-1 to serve the residents and surrounding area.

The Delwau Lane neighborhood would benefit from a gathering space allowing food trucks, coffee, beer and wine. We are also excited about their commitment to working with the neighborhood and supporting our local farm.

DULAHITE - 8400 DELWAN LN AUSTINITY 78725

Please support this endeavor.

Sincerely,

1/1/1

Name and Address

Signature

July 15, 2018

The Hon. Mayor, Mayor Pro Tem And the Hon. Austin City Council

In Support of Delwau Campgrounds Dear Mayor and Council, I am writing to you as a homeowner in the Knollwood on the Colorado subdivision and a Delwau Lane neighbor.

We are a community of over 150 homes near the entrance of Delwau Lane and we don't have any commercial options within walking distance.

Our neighborhood would benefit a great deal from a project that brought together a local gathering space, a small market, food and drink options, a children's playground, and other community-minded activities. We are also excited about the possibility of another river access point nearby with adequate parking and the additional security.

Please limit any intense commercial uses on Delwau Lane, but please support any entitlements needed to make this project come to fruition.

Thank you for your service!

Sincerely,

Name Clare Fephalt

Address 2124 Lane CM P 18725