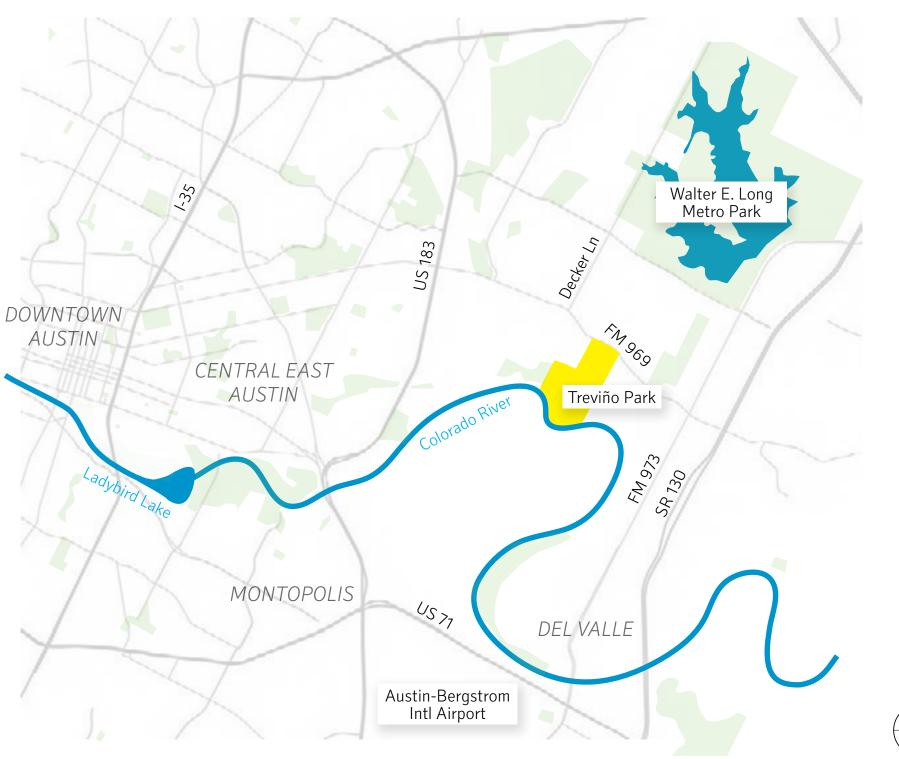


Park Context

- 2003: Purchased by PARD
- 2006: Named after John Treviño Jr., former Council Member and Mayor Pro Tem
- 330 acres of former ranch
- 5,000 feet of Colorado River frontage
- 2/3 of the site lies in the 100-year floodplain
- Located at 9501 FM-969 between US-183 and TX-130

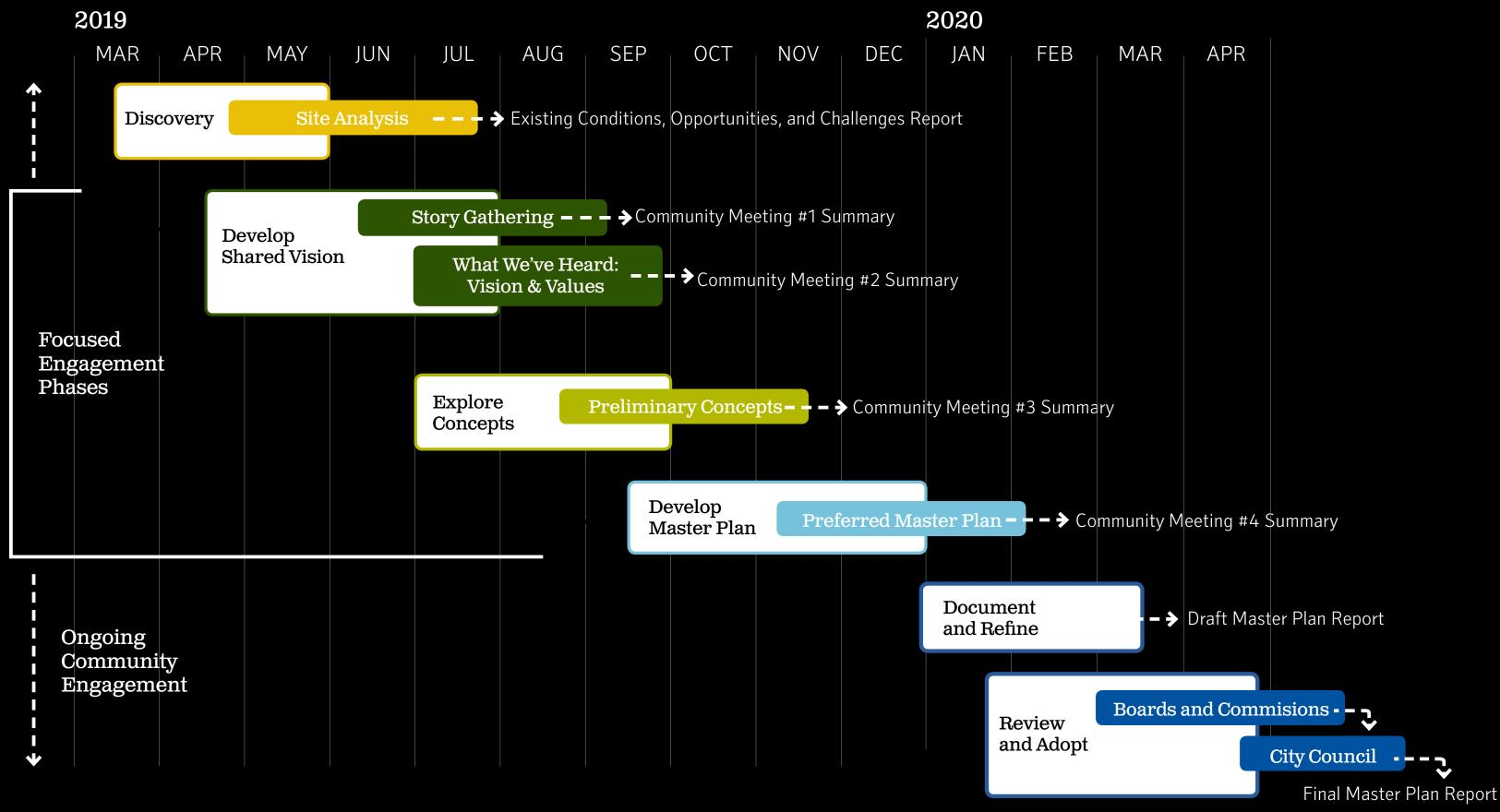


John Treviño Jr. at City of Austin park dedication in 2016 (Image credit: BetoATX)





Master Plan Schedule



Public Engagement: Approach

Meetings and Events

- 4 community meetings (two on-site at Treviño Park)
- 11 Small Group Discussions
- 3 Technical Advisory Group (TAG) Meetings

Surveys

• 3 community surveys (digital and print in English and Spanish)

Individual outreach

- Engagement with individuals, 16+ organizations, 3 neighborhood associations, and 5 local schools
- In-person outreach in East Austin: 3 school events, 5 neighborhood/organization events, and 5 church services



July 8 community meeting nature talk + hike



December 7 community meeting with organization partners

Public Engagement: Listening

1) Site, parks, and your story

- Connection to place
- Notes & postcards
- Oral histories
- Survey: 398 respondents (41% responses from neighboring zip codes*)

2) What we heard

- Park Vision and Values
- Opportunity to share feedback to date and confirm understanding of community goals

3) An ideal day at Treviño Park

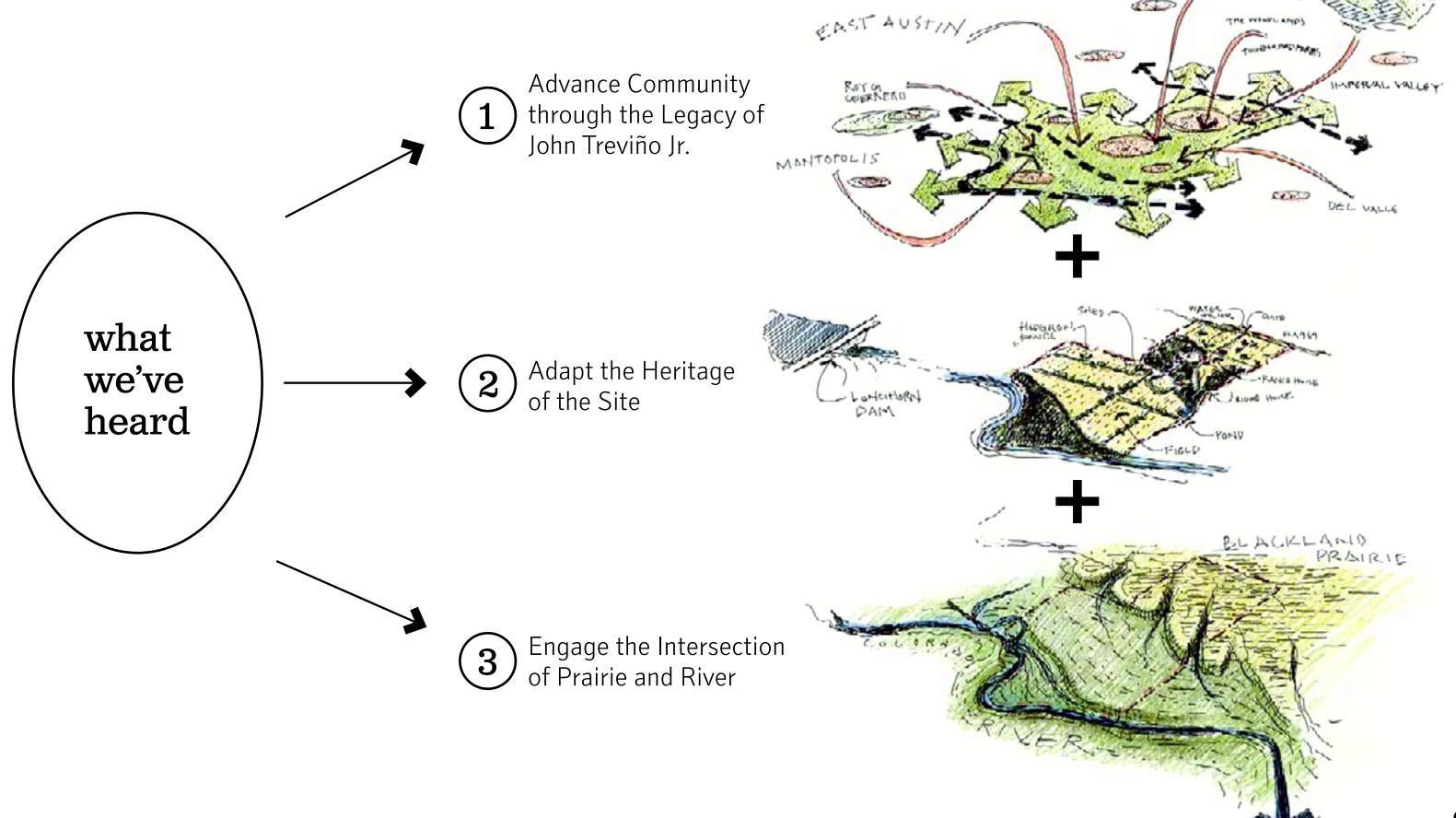
- Site character, activities, design concepts
- Survey: 222 respondents (33% responses from neighboring zip codes*)

4) Early phase priorities

- How does the park grow?
- Community building with potential partner organizations
- Inauguration of Community's Walk
- Survey: 428 respondents (31% responses from neighboring zip codes*)



Three Primary Values

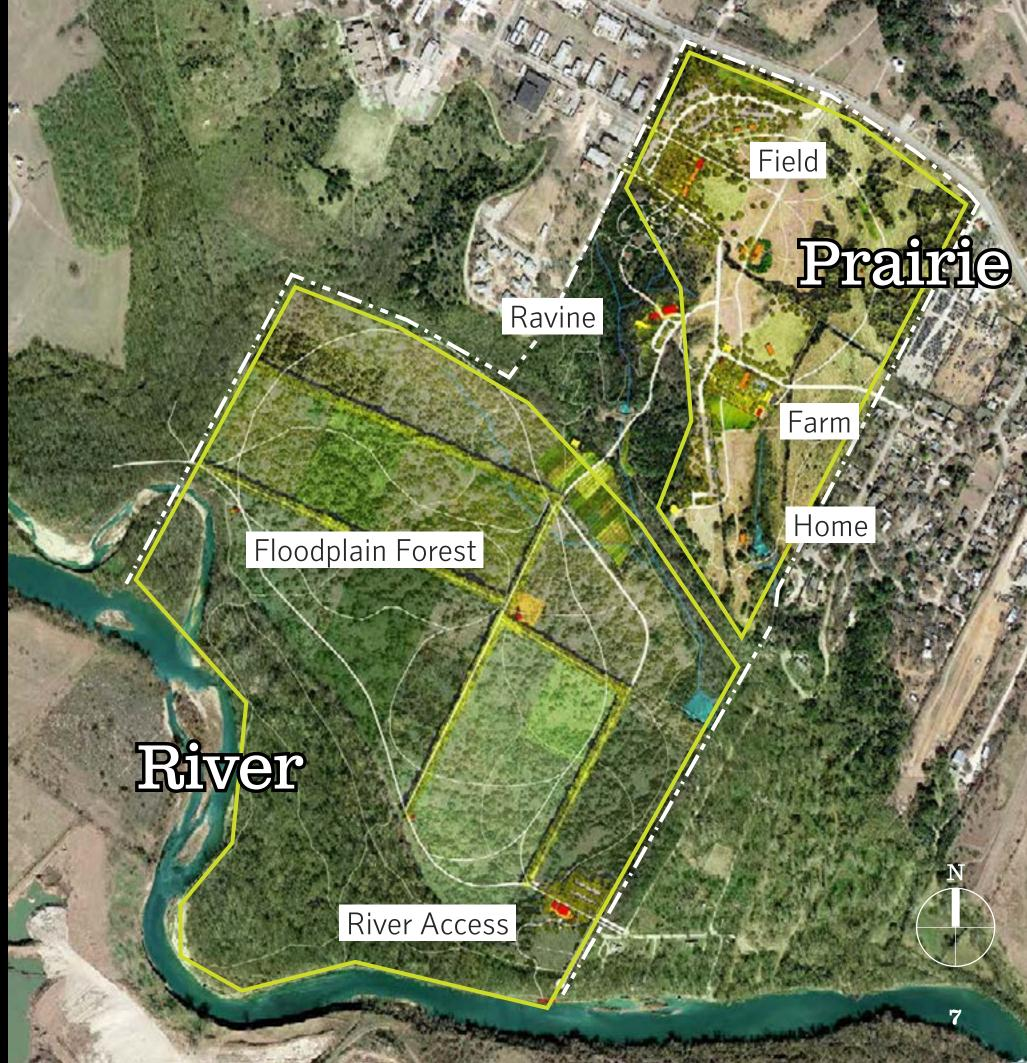


COLONYPARK

Overall Master Plan






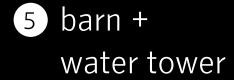




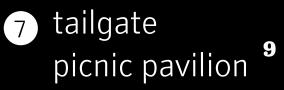
The Field: Wildflower Meadow + Picnic

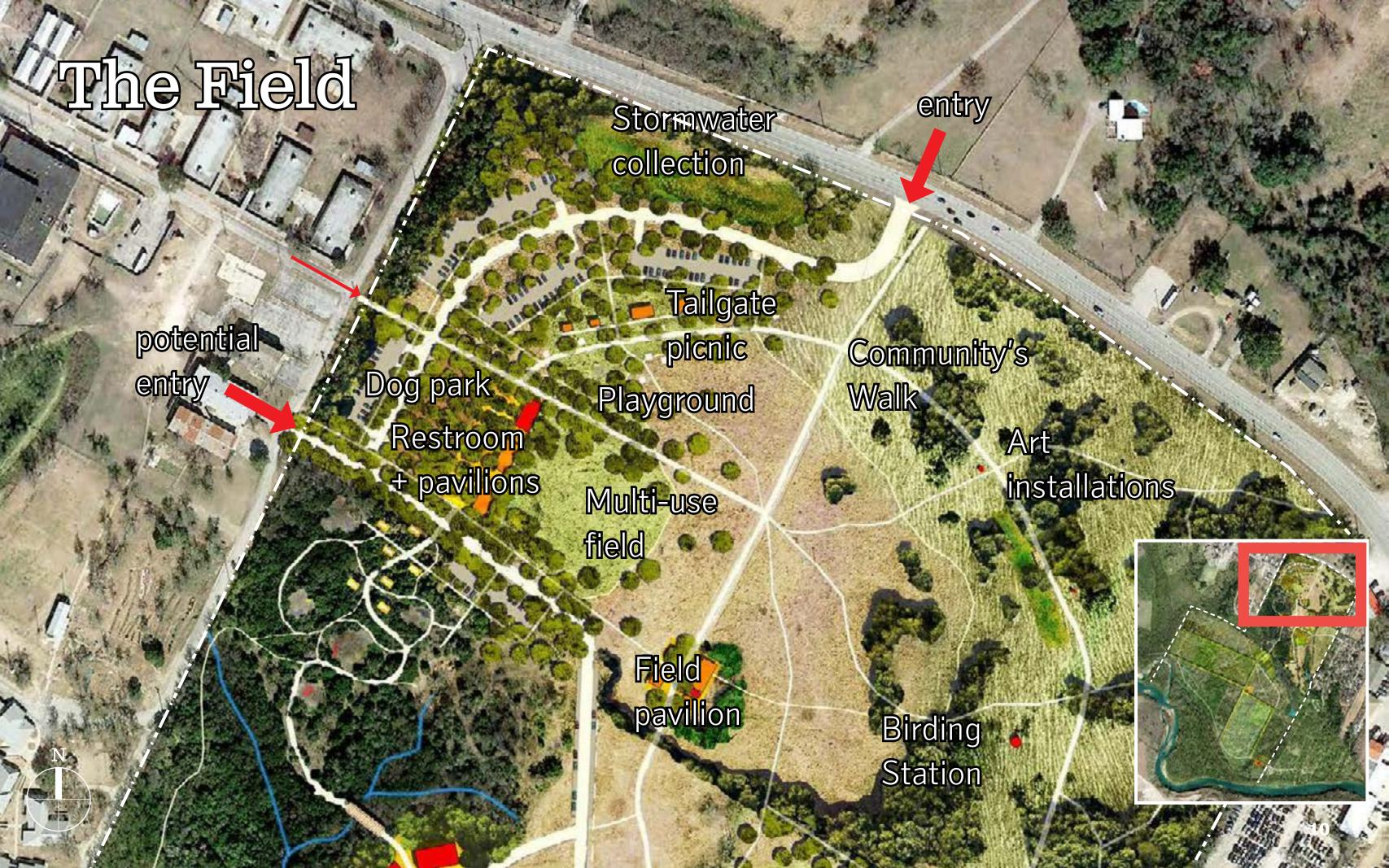











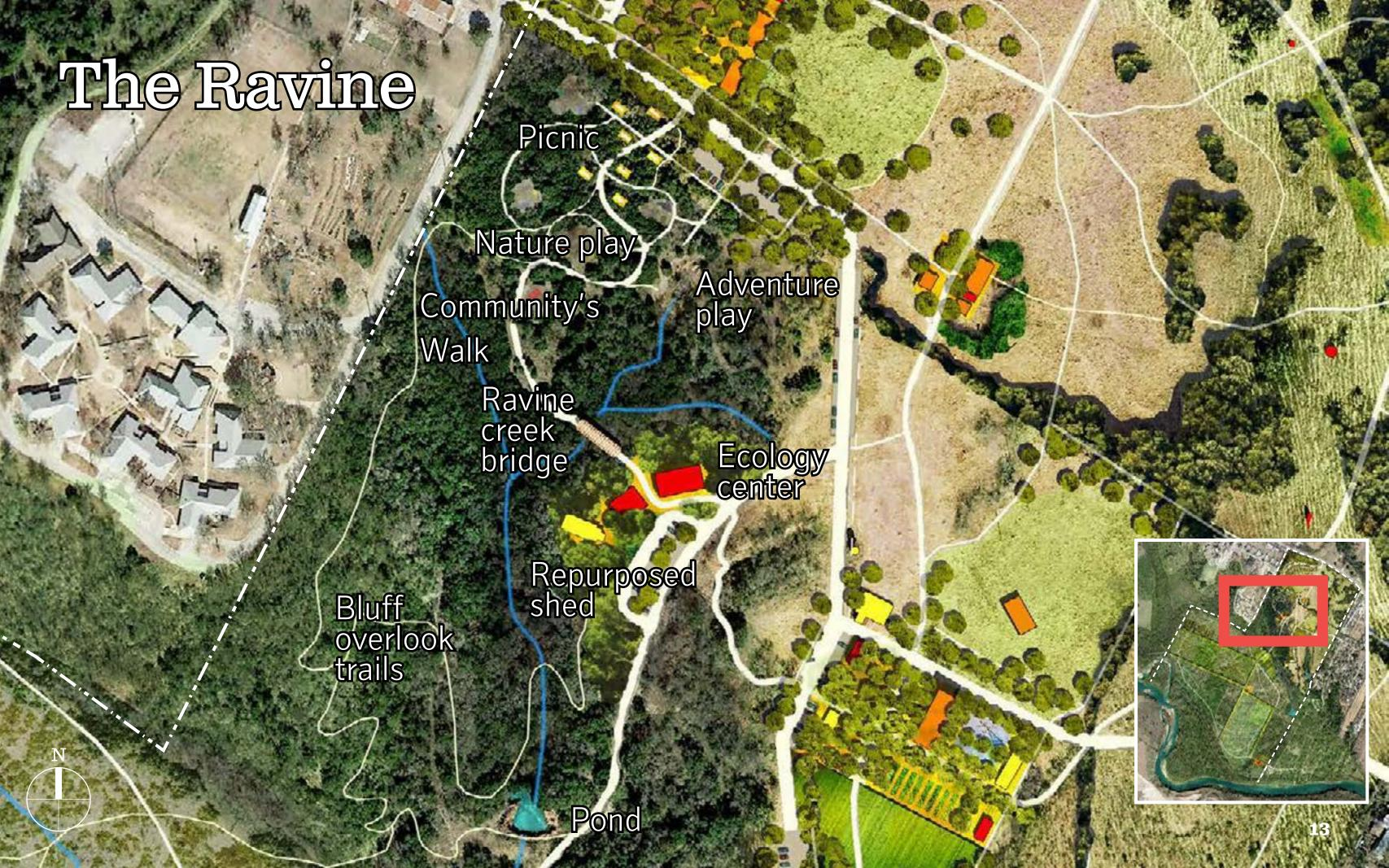




The Ravine: Forest Trails + Nature Play



1 adventure play 2 Community's Walk 3 nature play 4 environmental education 5 picnic area





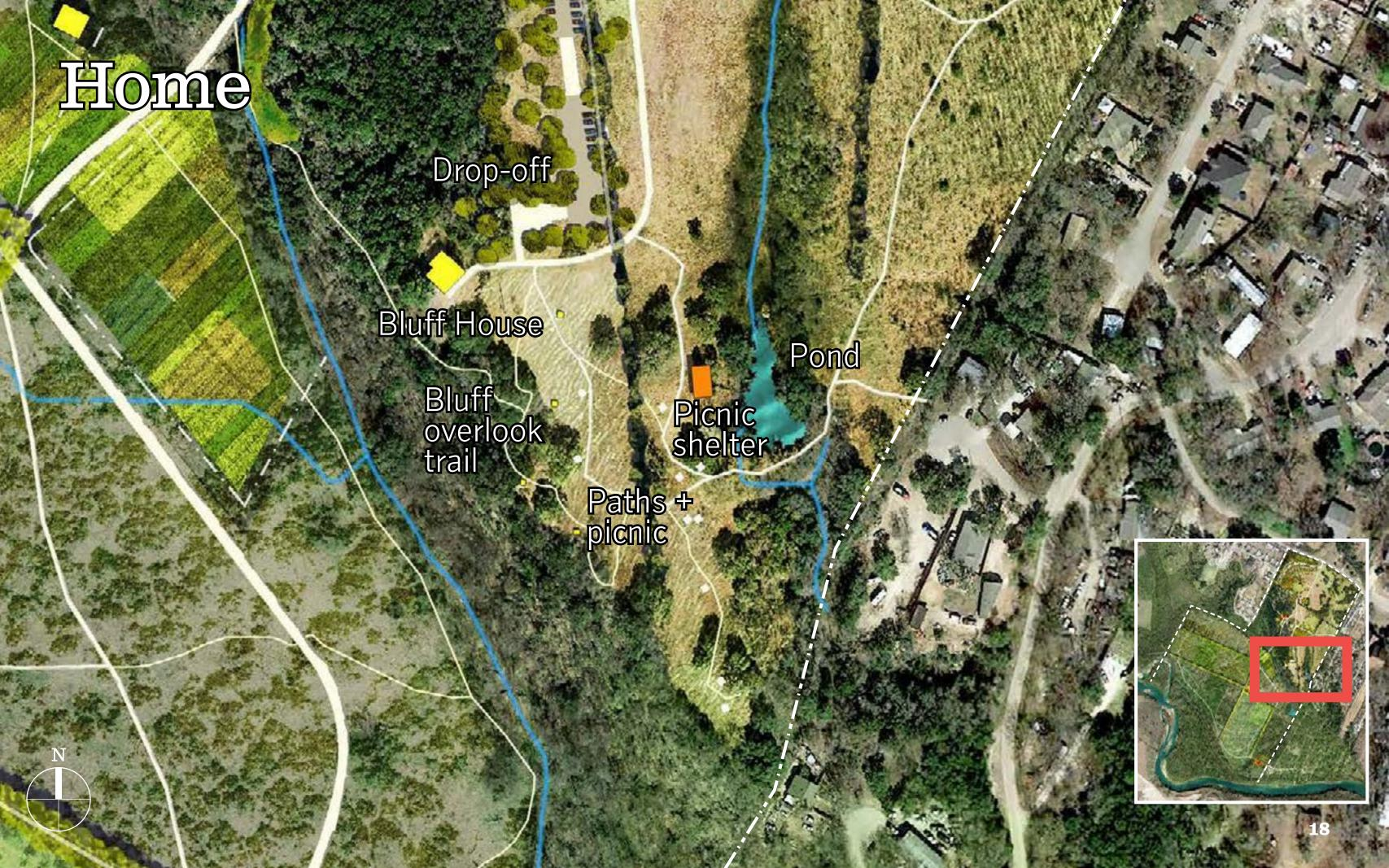
The Farm: Community Resource + Gathering



- 1 food garden
- 2 demonstration garden
- 3 mobile pop-up event spaces
- 4 central pavilion gathering space
- playground and splash pad







A Community's Walk

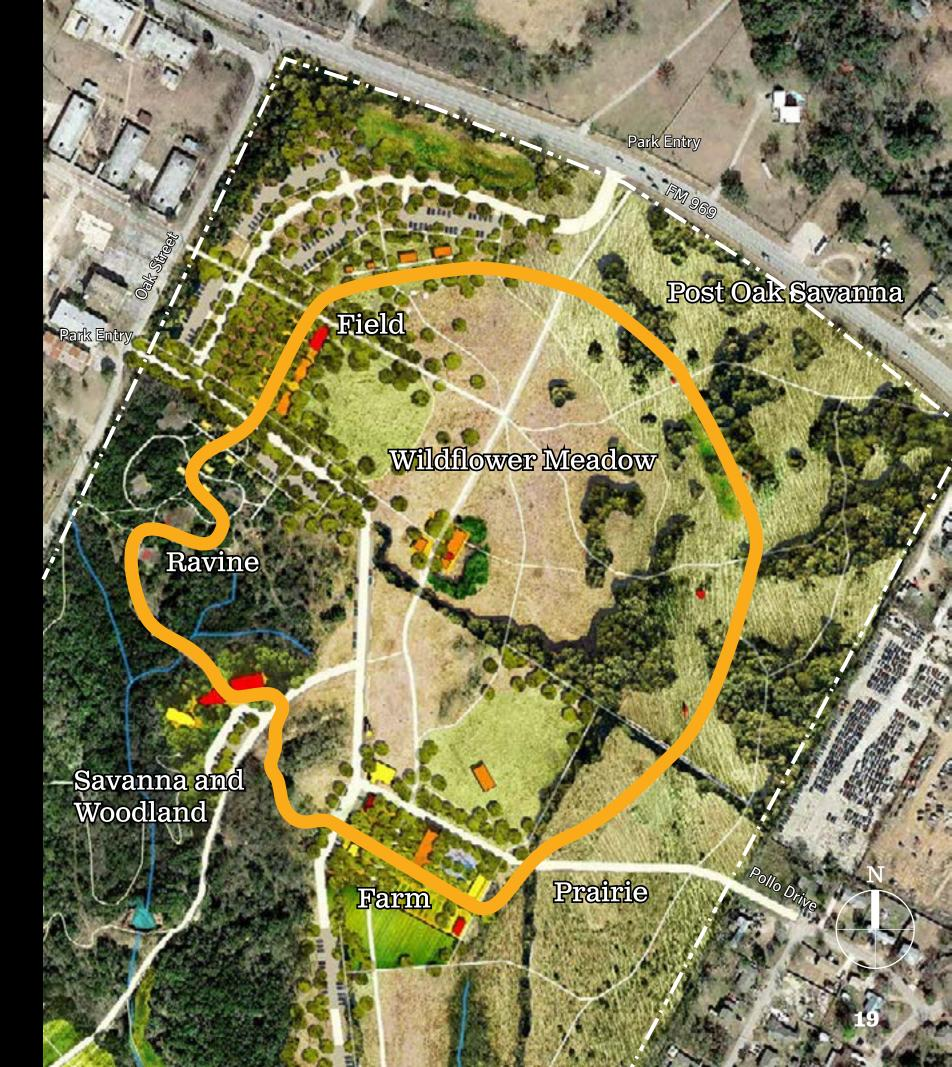
As a living legacy of John Treviño Jr., an accessible one-mile loop unites many of the park's primary spaces and varied ecologies. It is an opportunity for art, discovery, and community to grow with time.



John Treviño Jr. (Image credit: Voces Oral History Project, University of Texas at Austin School of Journalism)



Community walk along the proposed trail during

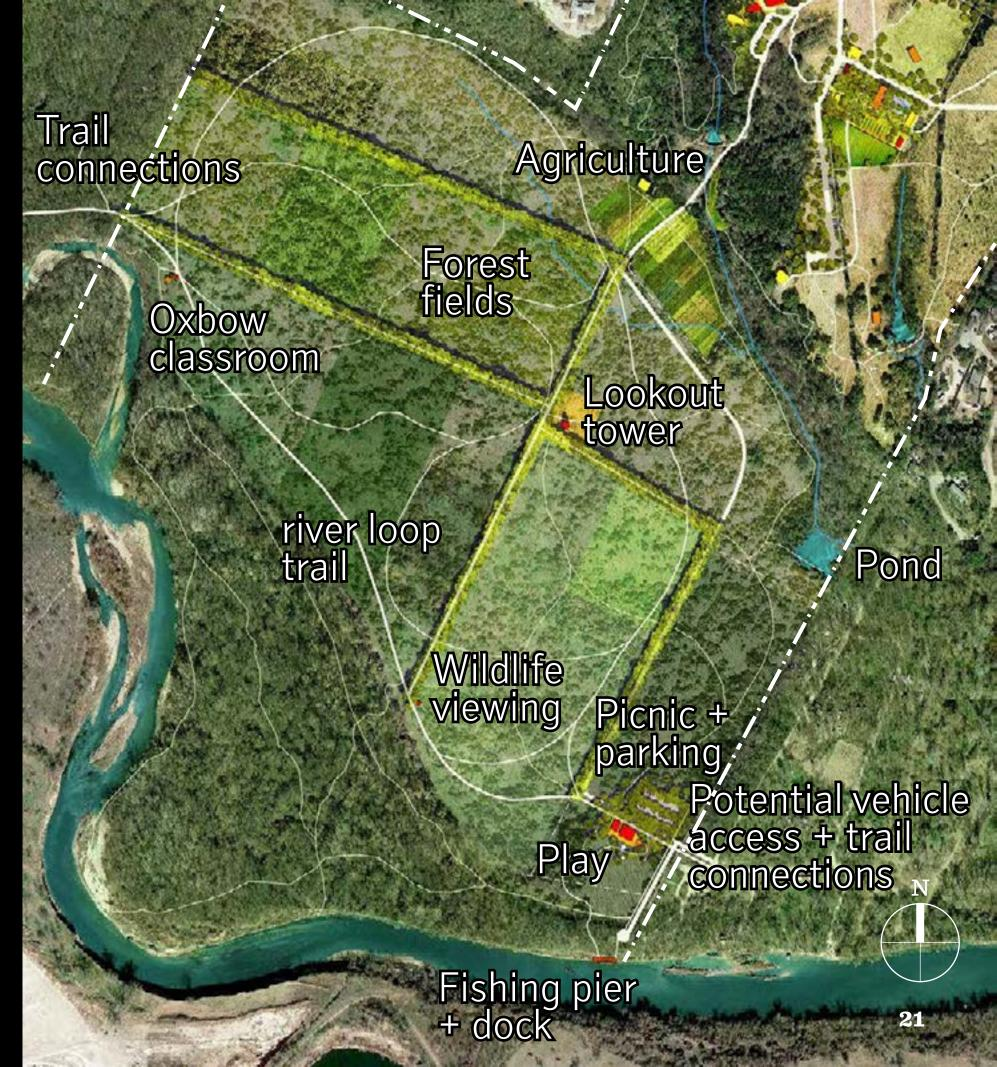




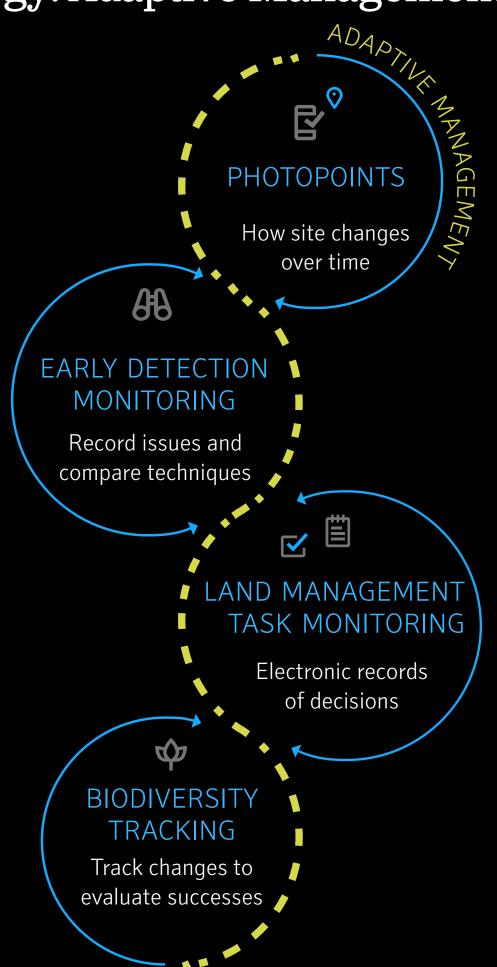
Floodplain Forest and River

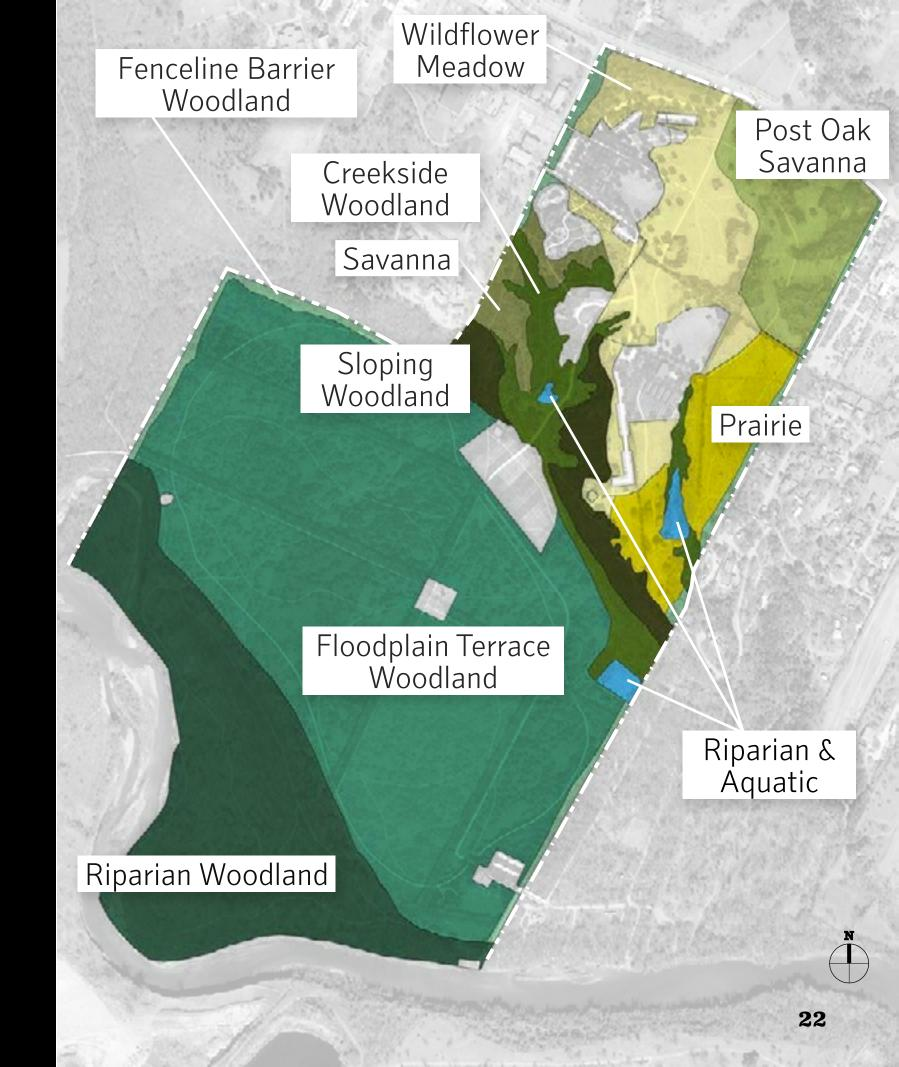






Ecology: Adaptive Management





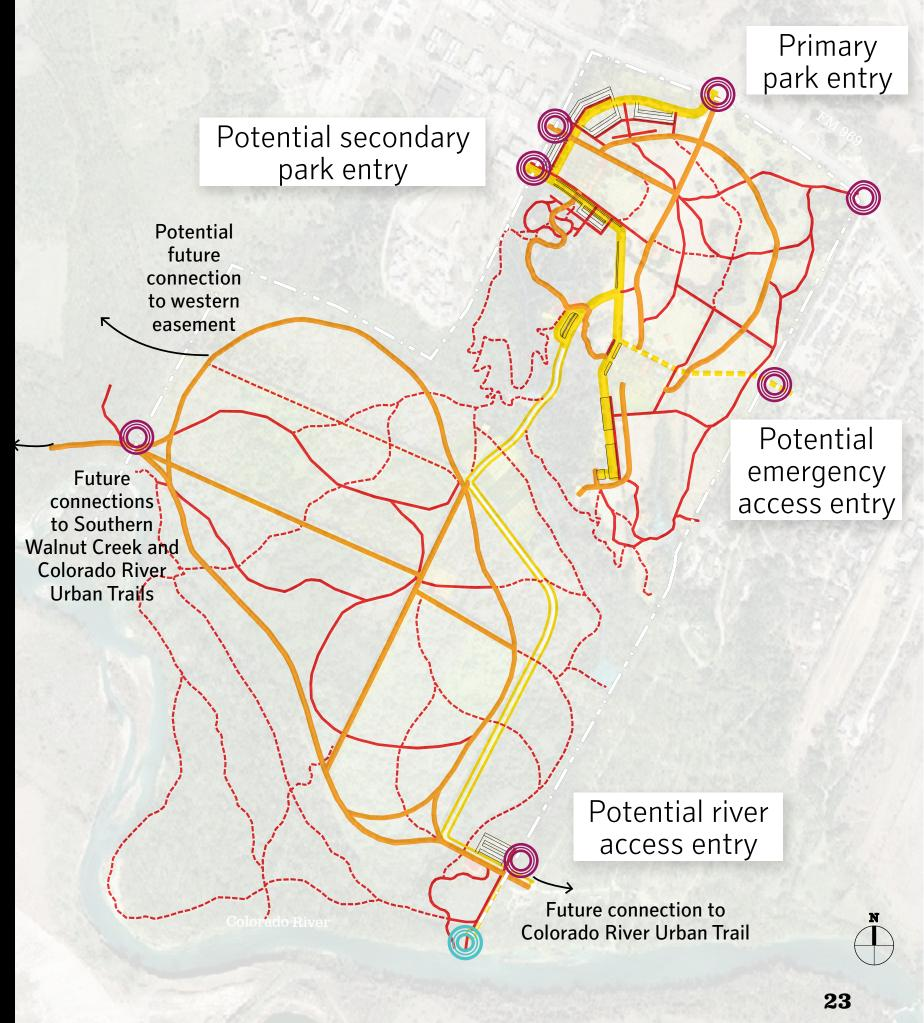
Access: Trails and Connectivity



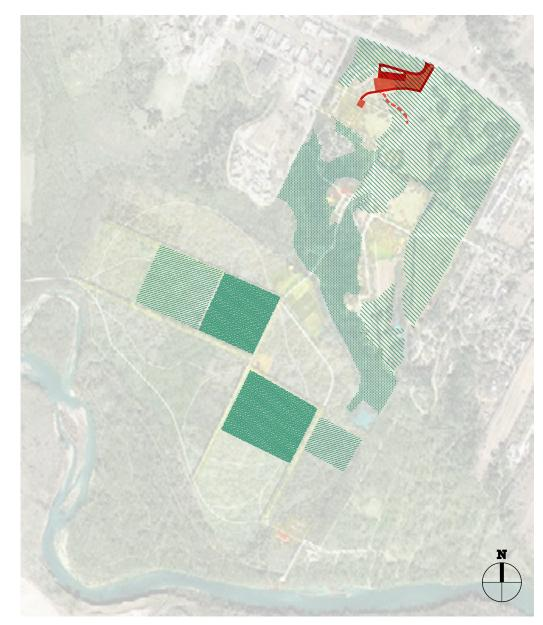


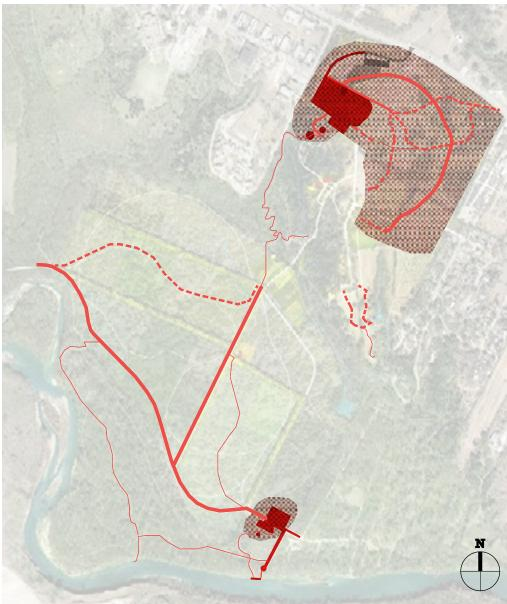
Proposed Access

- Primary trails
 - Secondary trails
- **–** Bike or pedestrian trails
- Primary roads
- Secondary roads
- Emergency access
- Park Entries
- Boat access
 Site boundary



Recommended Phasing







Phase 1

Trailhead, tailgate, and opening the nature park: \$4.6 - \$5.5M

Restroom facility add-on alternate: \$1.5 - \$1.8M

Future Phases

Upland Neighborhood Park: \$15.2 - \$17.8M

River Access: \$11.1 - \$12.9M

Partner Projects

Grow Park Zones and Build on Partnerships



Master Plan for John Treviño Jr. Metropolitan Park at Morrison Ranch

For more information visit: