Pamela Abee-Taulli

Environmental Review Specialist Senior

Development Services

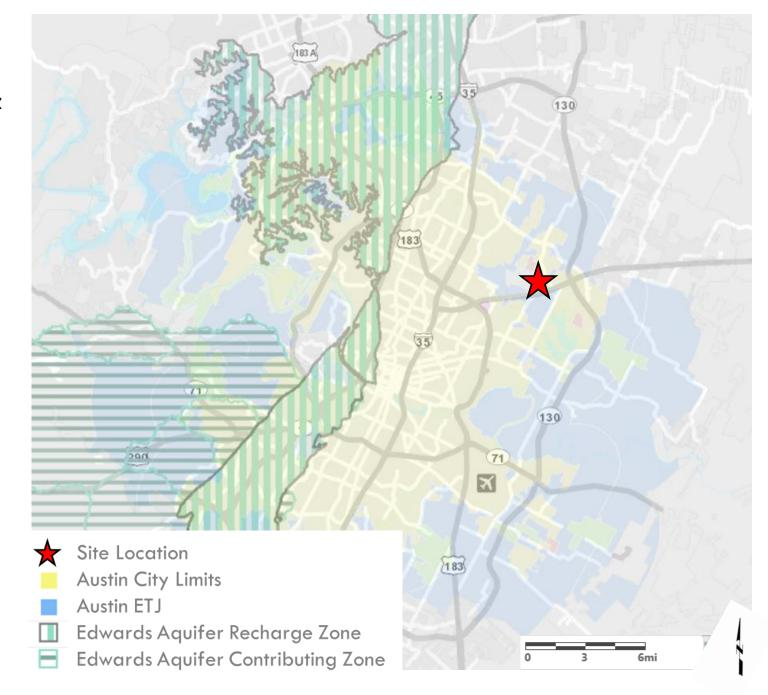
Department

APPLIED MATERIALS LOGISTICS SERVICE CENTER CONCEPT SITE PLAN

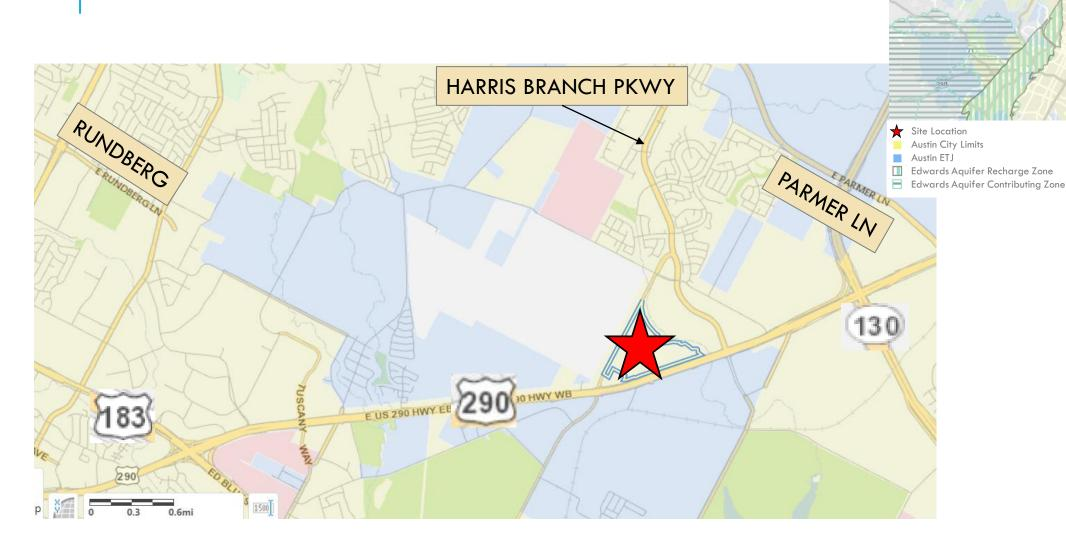
9630 E US 290 HWY SVRD WB SP-2020-0178C.CP

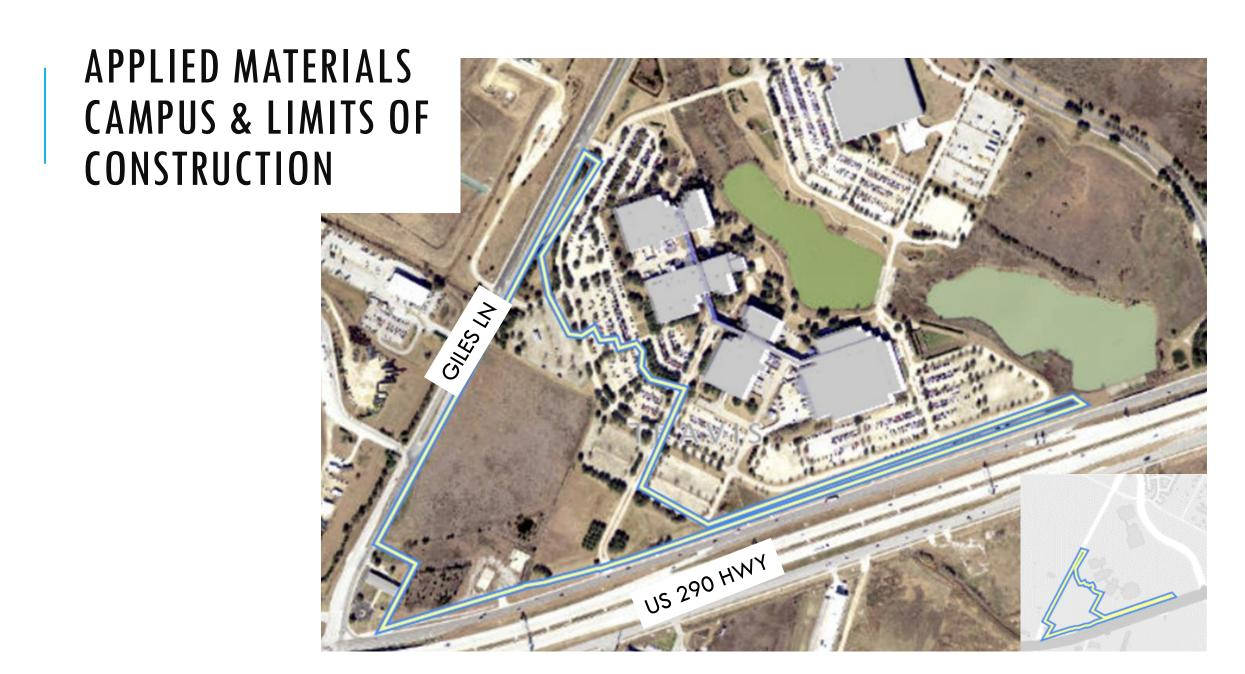
PROPERTY LOCATION & DATA

- Decker Creek Watershed
- Suburban WatershedClassification
- Desired Developent Zone
- •Full Purpose Jurisdiction
- •Not located over Edwards Aquifer Recharge Zone
- •Wetland Critical Environmental Feature
- Council District 1



PROPERTY LOCATION



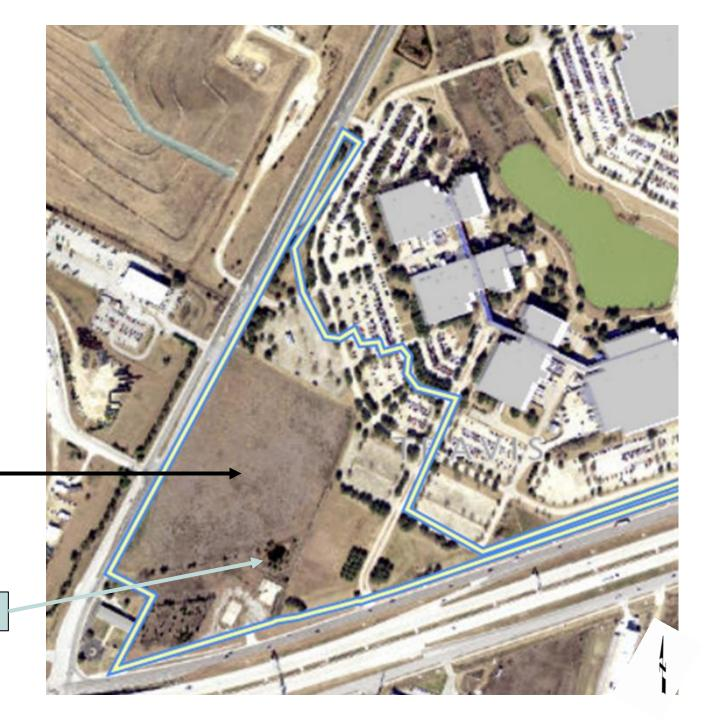


SITE CONDITIONS

- •2-5% slopes
- •Minimal natural character
- •Wetland Critical Environmental Feature

WAREHOUSE LOCATION

WETLAND CEF

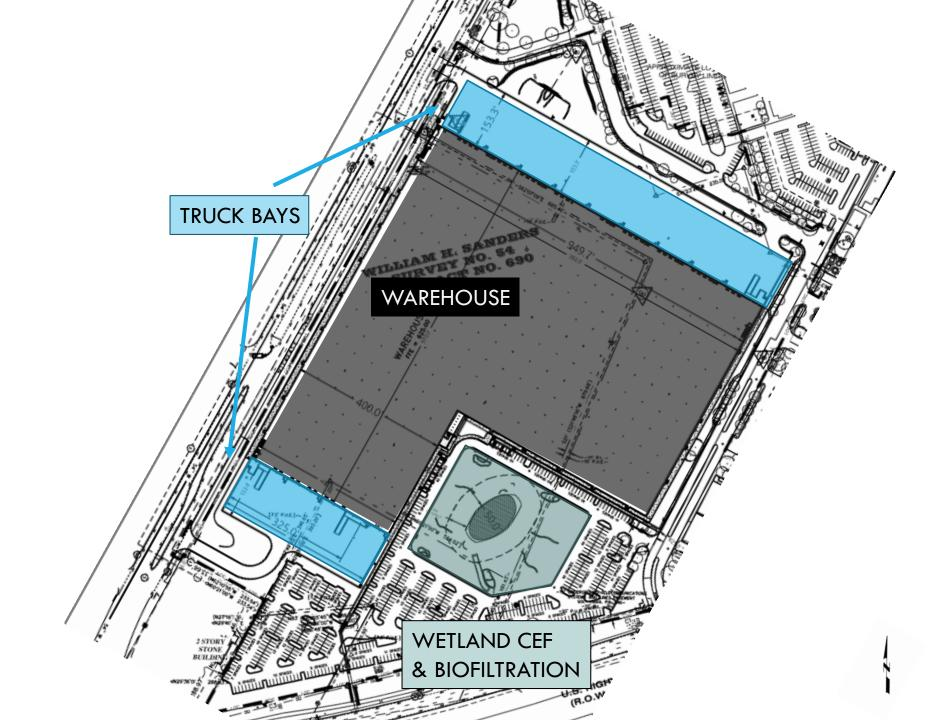


SITE PLAN

- •Applicant proposes to consolidate seven (7) off-site logistics facilities into one central warehouse and distribution service center.
- •The 699,000 square-foot warehouse will use automated robotic equipment, and therefore requires a consistent floor elevation.



SITE PLAN



GRADING EXHIBIT

| Elevations Table | | | | |
|------------------|-------------------|-------------------|-----------|-------|
| Number | Minimum Elevation | Maximum Elevation | AREA (SF) | Color |
| 1 | -8.00 | -4.00 | 66322 | |
| 2 | -12.00 | -8.01 | 37892 | |

