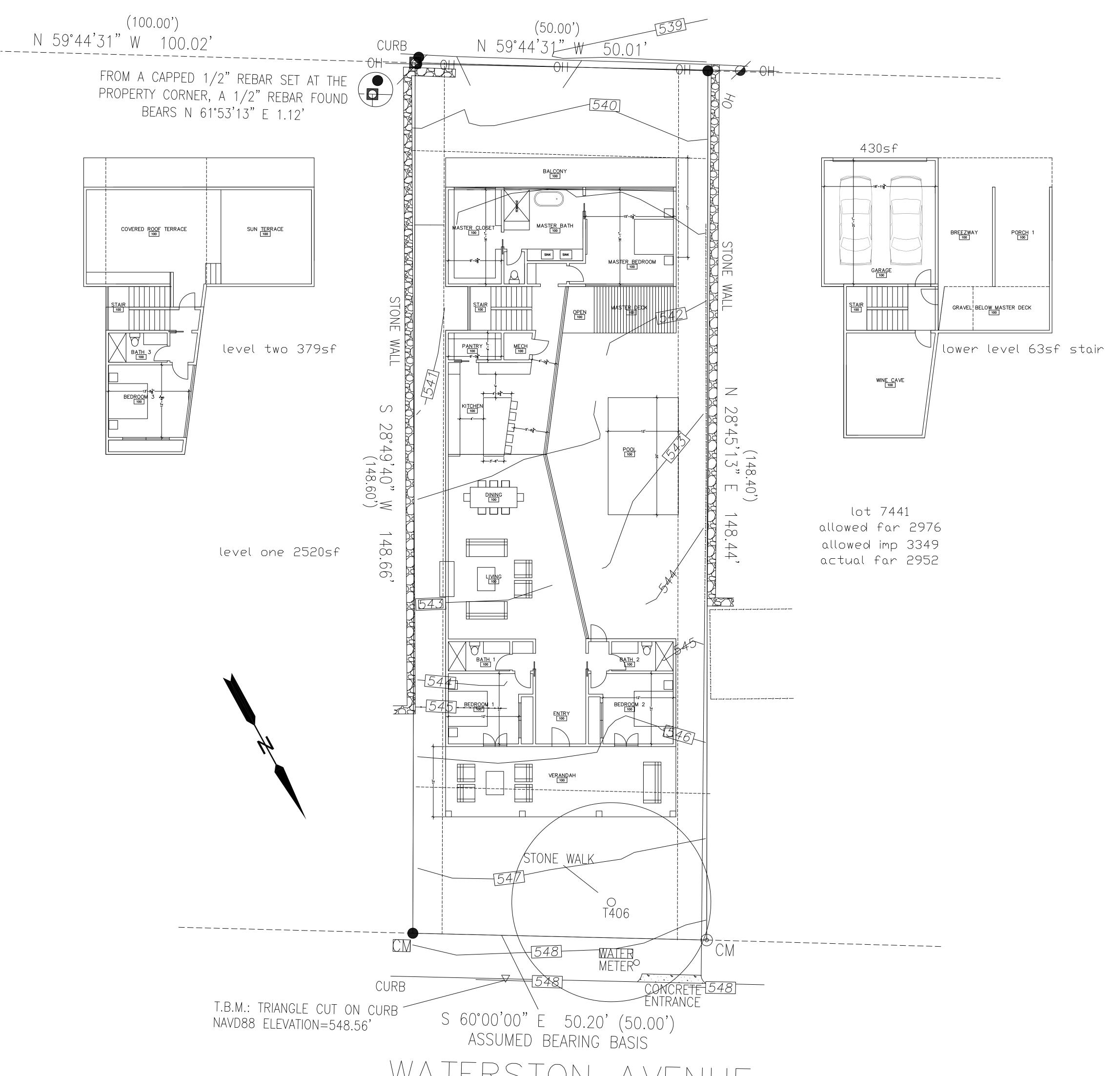
## 12th STREET (30' R.O.W.)



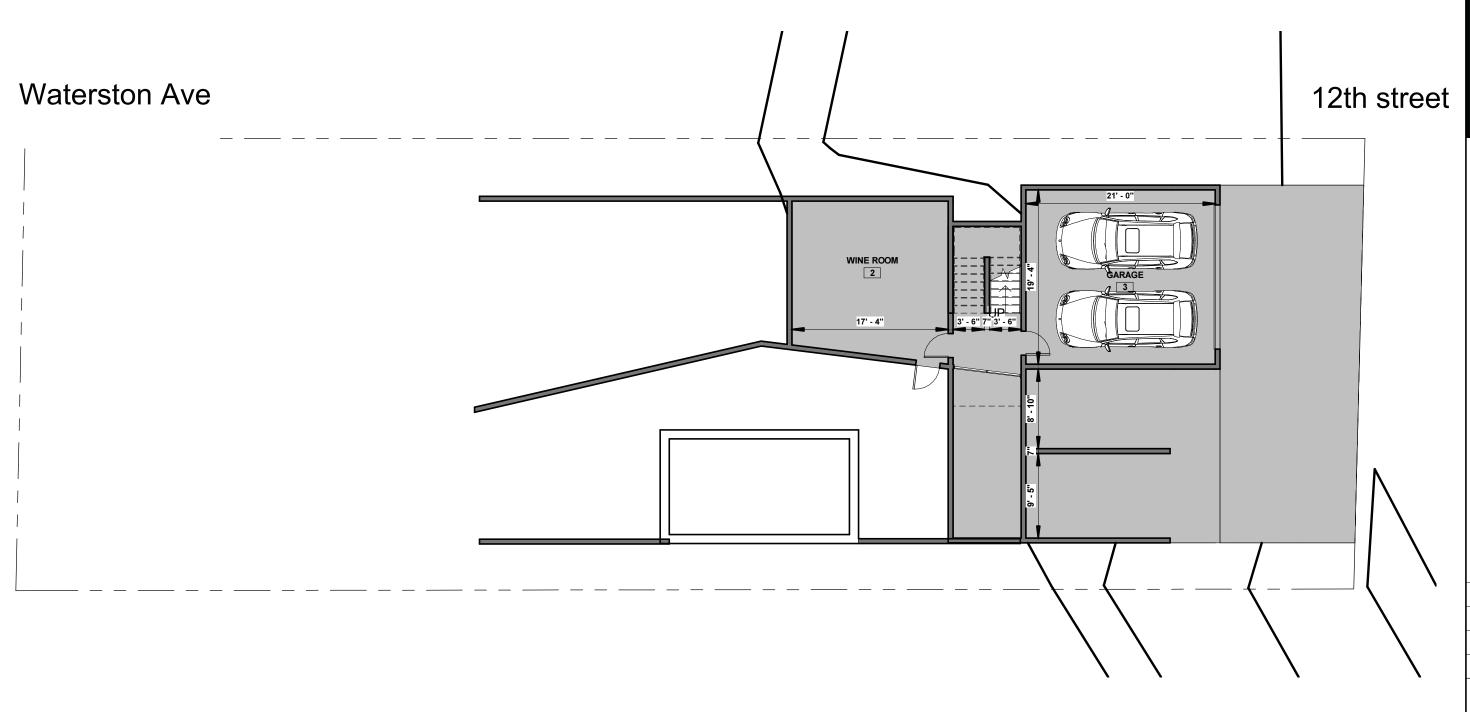
WATERSTON AVENUE (40' R.O.W.)

DRAWING TITLE

LEVEL -1

DRAWING NO

**D1.0** 

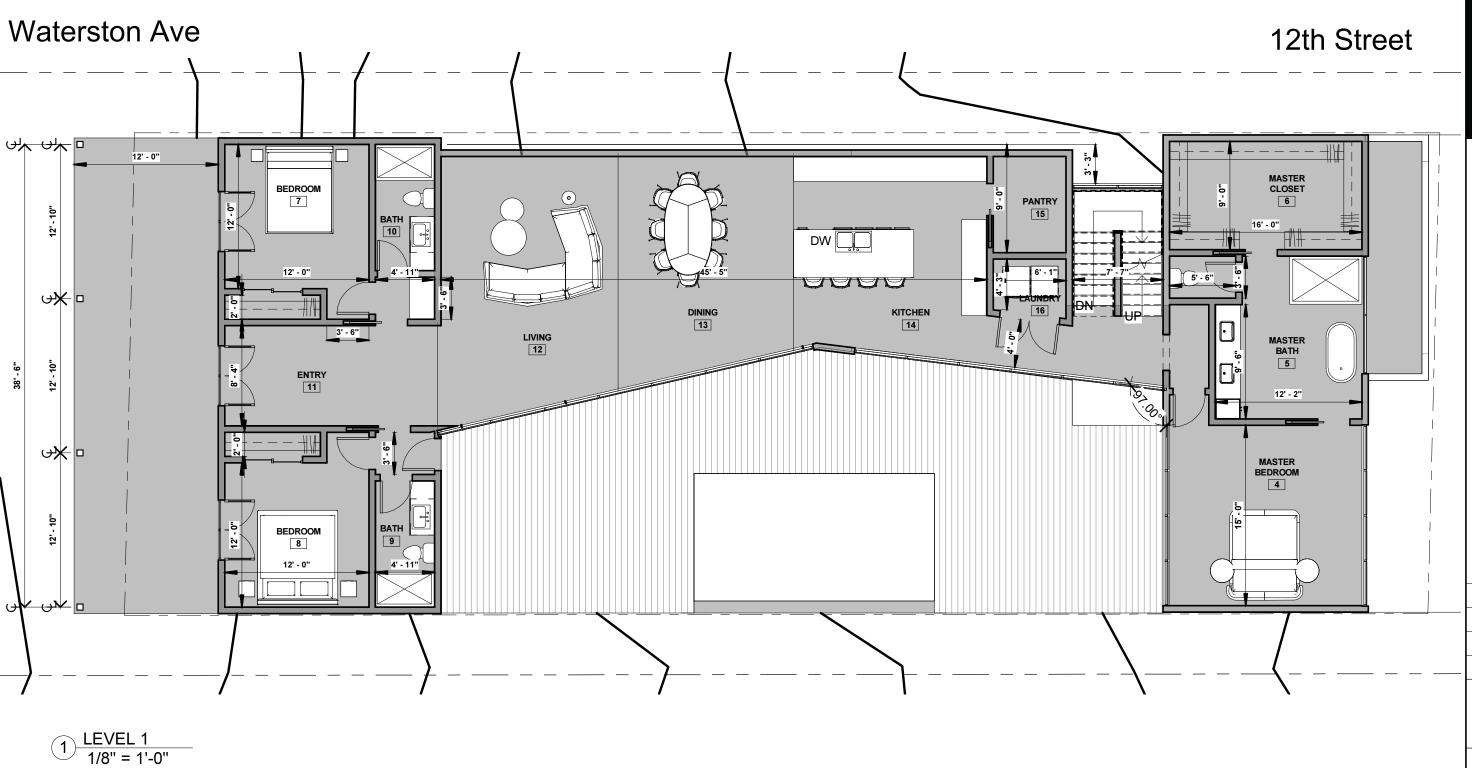


DRAWING TITLE

LEVEL 1

DRAWING NO

**D1.1** 



DRAWN BY: CC

CHECKED BY: SZ

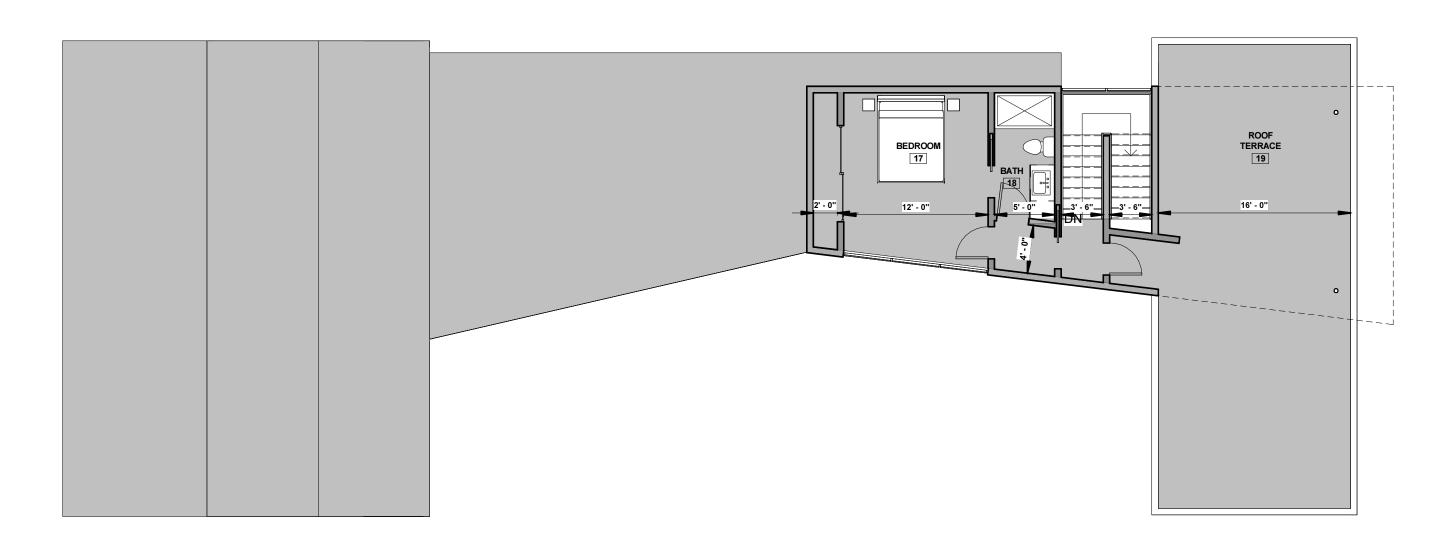
ISSUE DATE: **12/7/2020** 

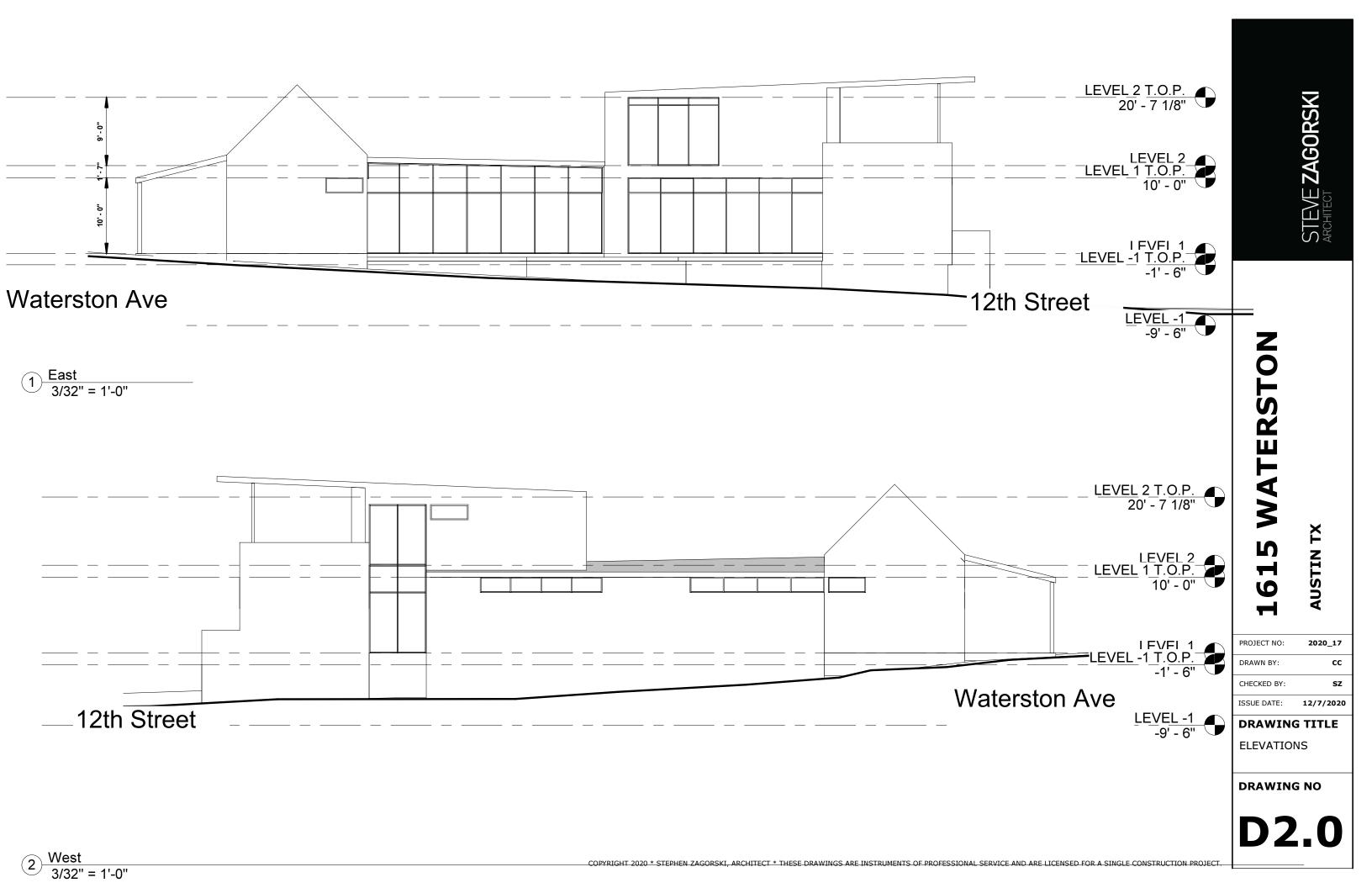
DRAWING TITLE

LEVEL 2

DRAWING NO

**D1.2** 





ISSUE DATE: 12/7/2020

DRAWING TITLE

ELEVATIONS

DRAWING NO

**D2.1** 



North
3/32" = 1'-0"

LEVEL 2 T.O.P. 20' - 7 1/8"

LEVEL 2 T.O.P. 10' - 0"

Waterston Ave

12/7/2020

DRAWING TITLE

ISSUE DATE:

PERSPECTIVES

DRAWING NO

D3.0



SZ

PERSPECTIVE

**DRAWING NO** 

D3.1





D3.2

ı		
	PROJECT NO:	2020_1
	DRAWN BY:	C
	CHECKED BY:	S

ISSUE DATE:

**DRAWING TITLE** 

PERSPECTIVE

DRAWING NO

**D3.3** 

