

Mobility Project Updates

Shay Ralls Roalson, PE Kevin Koeller, PE Aldo Ranzani, PE





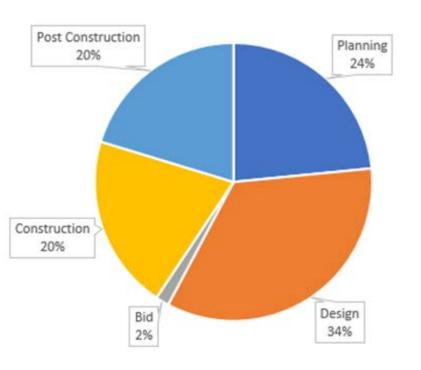
February 3, 2021

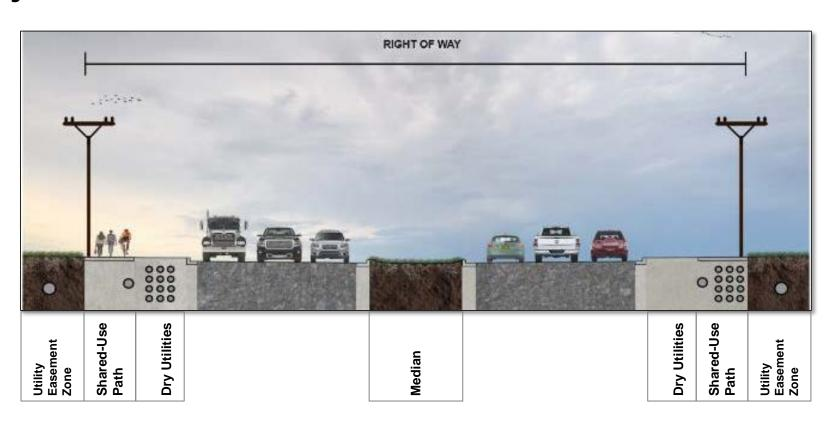


Scope of Mobility Projects

64 Active Mobility Projects with Austin Water Involvement

Phases of Relocation Projects









Mobility Agencies with Active Projects

- Texas Department of Transportation (TxDOT)
- Central Texas Regional Mobility Authority (CTRMA)
- Travis County
- Williamson County
- City of Austin
- Capital Metro
- Austin Transit Partnership (Project Connect)













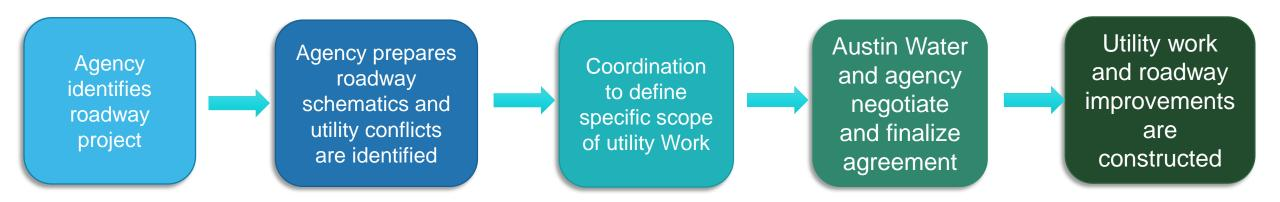








Schedule and Types of Agreements



Standard Utility Agreement (SUA)

Advanced Funding Agreement (AFA)

Interlocal Agreement (ILA)

Joint Use Agreement (JUA)





Funding Relocations

Austin Water 5-Year CIP Budget (FY22 to FY26): \$28.2M

Reimbursable vs Non-Reimbursable

- Federal vs State Funding
- Easement
- Betterments

	Normal TxDOT	TxDOT Interstate Highway Projects	CTRMA	Counties
In Easement				
In ROW	\$			\$
Betterments	\$	\$	\$	\$

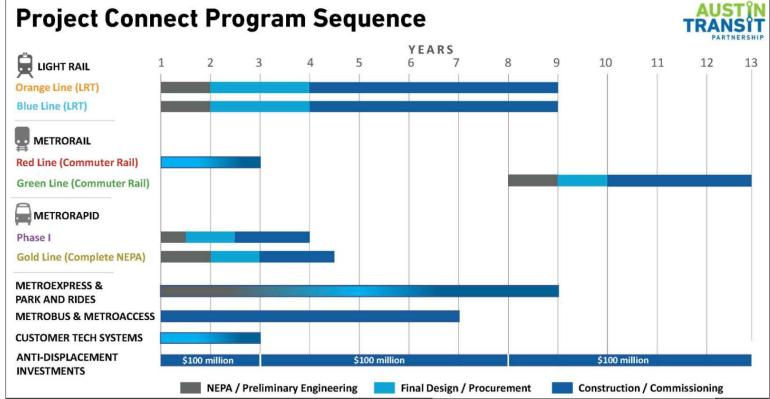




City of Austin – Project Connect





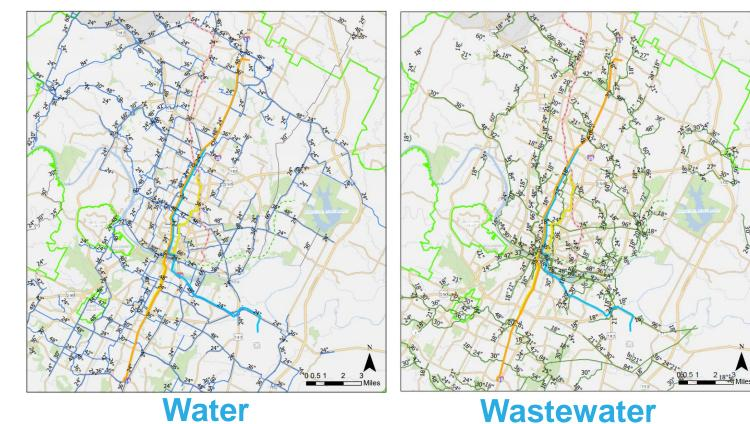


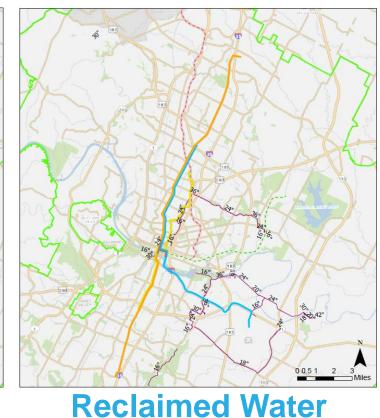




City of Austin – Project Connect

Preliminary System Scan





er Reclai





City of Austin – Project Connect

Preliminary System Scan

Length of Main within 100 feet	Orange	Blue	Gold	Total
Water	75 miles	50 miles	30 miles	110 miles
Wastewater	30 miles	20 miles	20 miles	55 miles
Reclaimed Water	0.3 miles	3 miles	3 miles	5 miles

Number of Main Crossings	Orange	Blue	Gold	Total
Water	225	275	140	460
Wastewater	110	145	95	250
Reclaimed Water	3	5	20	23

Analysis included all pipe sizes
Total eliminates overlap between line routes





City of Austin Mobility Bond Projects

Nine Corridors with several projects each

- 1) North Lamar Boulevard (NOLA) (from US Hwy 183 to Howard Lane)
- 2) Burnet Road (BURN)
 (from Koenig Lane to MoPac Expressway)
- 3) Airport Boulevard (ARPT) (from North Lamar Boulevard to US Hwy 183)
- 4) East Martin Luther King Jr.
 Boulevard/FM 969 (MLK)
 (from US Hwy 183 to Decker Lane)
- 5) South Lamar Boulevard (SOLA) (from Riverside Drive to Ben White Boulevard/US Hwy 290 West)
- 6) East Riverside Drive (ERSD) (from I-35 to SH 71)
- 7) Guadalupe Street (GUAD)
 (from Martin Luther King Jr. Boulevard to West 29th Street and West 24th Street from Guadalupe to North Lamar Boulevard)
- 8) William Cannon Drive (WCDR)
 (from Southwest Parkway to McKinney Falls
 Parkway)
- 9) Slaughter Lane (SLGT)
 (from RM 1826 to Vertex Boulevard)

WAVE ONE

NOLA-C1

Design Jul-2019 to Jun-2020 Construction Oct-2020 to Sep-2022

BURN-C1

Design Jul-2019 to Jun-2020 Construction Oct-2020 to Sep-2022

BURN-C3A

Design Jul-2019 to Jun-2020 Construction Oct-2020 to Jun-2022

ARPT-C1

Design Jul-2019 to Sep-2020 Construction Apr-2021 to Jun-2023

SOLA-C1

Design Jul-2019 to Jun-2020 Construction Oct-2020 to Jun-2022

GUAD-C1

Design Jan-2019 to May 2019 Construction Jul-2019 to Mar-2020

WCDR-C5

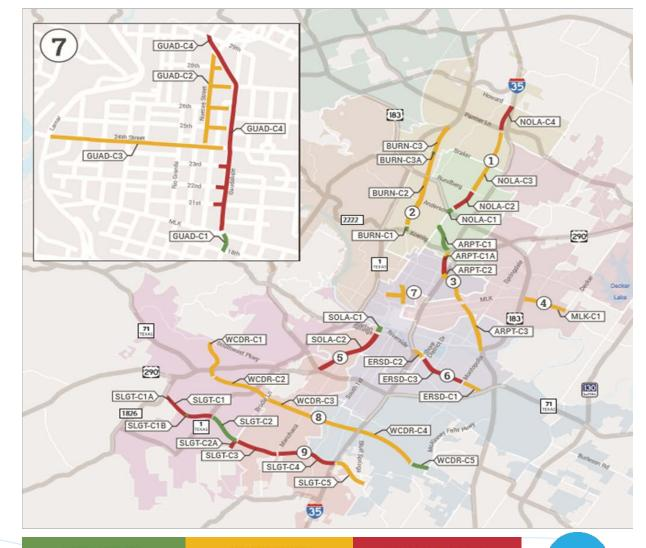
Design Oct-2019 to Sep-2020 Construction Apt-2021 to Jun-2023

SLGT-C1B

Design Oct-2019 to Jun-2020 Construction Oct-2020 to Dec-2021

SLGT-C2

Design Oct-2019 to Sep-2020 Construction Apr-2021 to Sep-2023



WAVE ONE

WAVE TWO

WAVE THREE

9 Projects

15 Projects

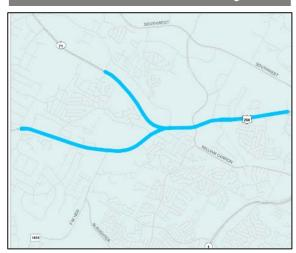
12 Projects




Significant TxDOT/CTRMA Projects

CURRENT

Oak Hill Parkway



US183 North



US 290 from William Cannon to Circle Drive

West Hwy 71W from the Y to Silvermine Drive

Construction start: 2021

27,979 LF of Wastewater 79,075 LF of Water

SH45 to Mopac

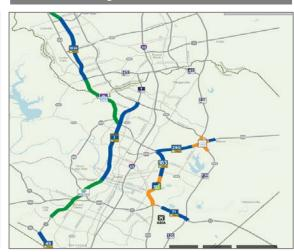
Construction start: late 2021

UPCOMING

I-35

Mopac South





I-35 North

- SH45 to Hwy 290
- Construction start: 2022

I-35 Central

- Hwy 290 to Hwy 71
- Construction start: 2025

I-35 South

- Hwy 71 to SH45
- Construction start: 2022

Cesar Chavez to William Cannon

Environmental Study Open House

Planned for 2021



TxDOT I-35 Capital Express Central

Preliminary System Scan

Water

66" Transmission Main at 3rd St

48" Transmission Main at Edgewood Ave

48" Transmission Main at Woodland Ave

36" Transmission Main at 51st St

Wastewater

78" Downtown Tunnel

96" Crosstown Tunnel

54" South Austin Interceptor

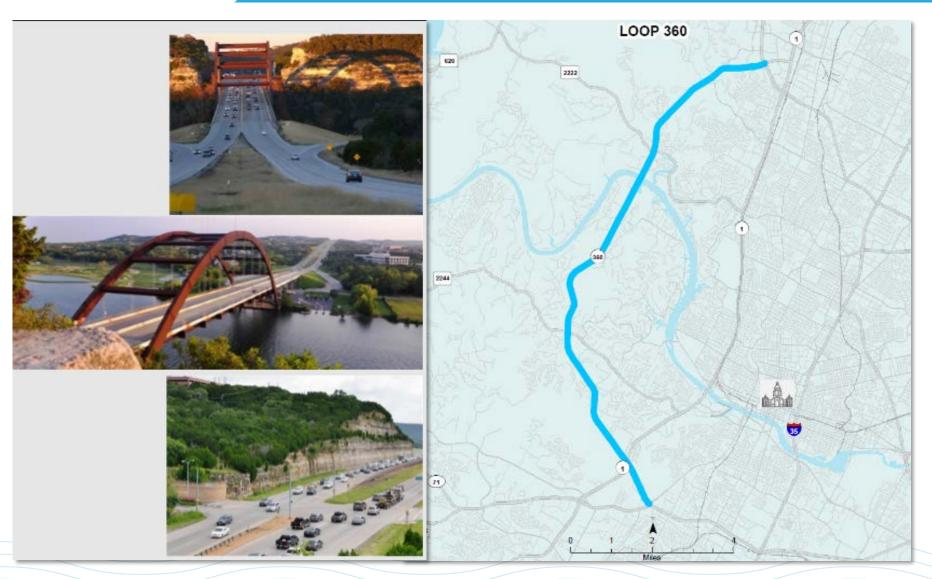
48" North Austin Interceptor







TxDOT Loop 360 Corridor Projects



Seven Intersections

- Westlake Drive/Cedar Street
- Spicewood Springs Road
- RM2222/Courtyard
- Lakewood Drive
- Walsh Tarlton Lane
- ▶ RM2244
- Westbank Dr/Lost Creek Blvd





Travis County/CTRMA Upcoming Projects

