

Project Connect Update Waller Creek LGC November 2021



AGENDA

- 1. Introductions
- 2. Implementing the Project Connect vision
 - Project Components
 - Sequence Plan
 - Austin Transit Partnership
 - Project Connect Office
- 3. Reimagining the Public Realm
 - Central Alignment / 4th Street
 - Blue Line Bridge





Project Components

PROJECT CONNECT – PROGRAM COMPONENTS

Orange Line - NLTC to Stassney Phase 1 (LRT), Enhanced MetroRapid

Blue Line - Riverside Corridor (LRT)

Gold Line - MetroRapid, NEPA completion for LRT

Downtown Tunnel (Orange, Blue Lines)

MetroRapid - Expo, Pleasant Valley, Burnet to Menchaca/Oak Hill

Green Line to Colony Park - NEPA, Final Design, Construction

Red Line Improvements

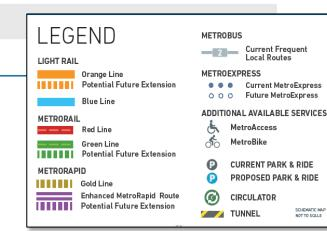
MetroExpress, Park & Rides, Transit Centers (3 New Routes, 9 P&R, 1 TC)

Neighborhood Circulators (15 New Zones / Vehicles)

Maintenance Facility Improvements

Customer Technology Systems

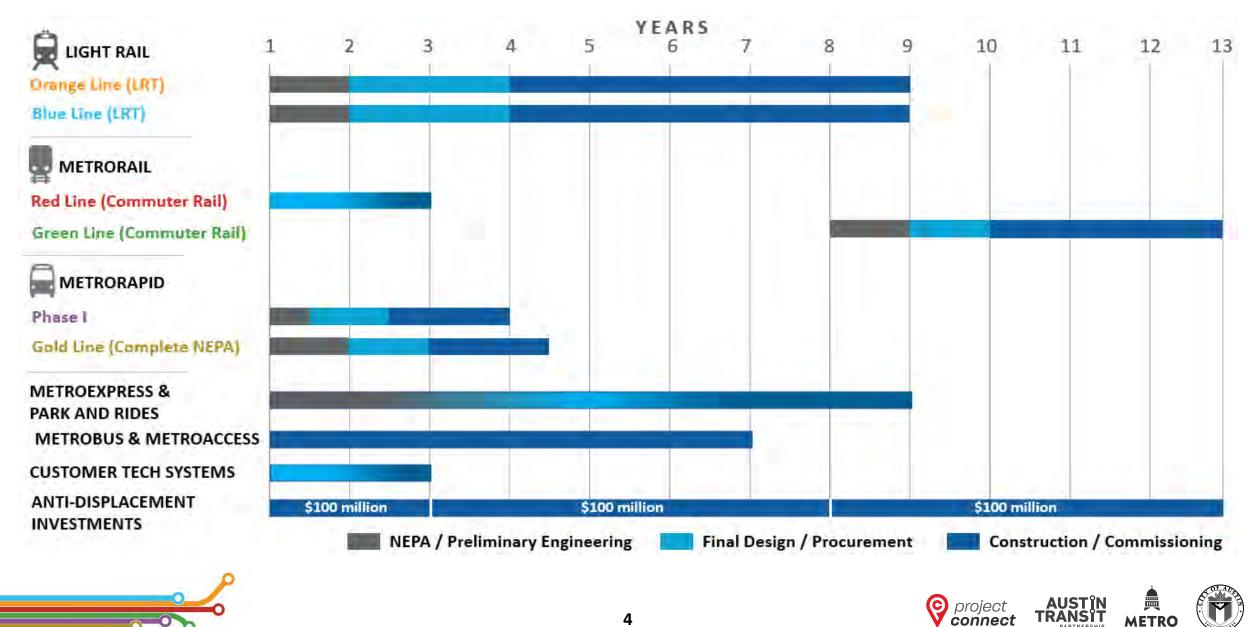
Anti-Displacement Investments





Program Sequence Plan

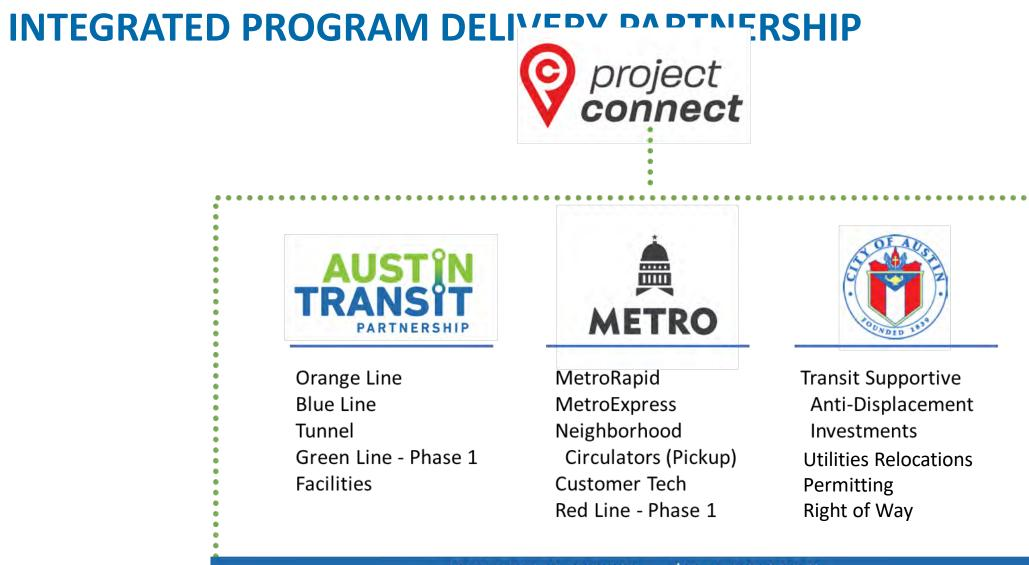
Ţ



4

RANSIT

MET



Ţ

PROGRAM TOTAL - \$7.1 BILLION

City of Austin Project Connect Office

- Within Management Services Dept, reporting to ACM Gina Fiandaca (Mobility Outcome Portfolio)
- FY22 Budget approved 18 FTEs (12 new) for the office to expand coordination efforts
- **Mission:** To connect communities by supporting the delivery of the city's high-capacity transit system with a focus on collaboration, innovation, technical excellence and efficiency.
- Goals:

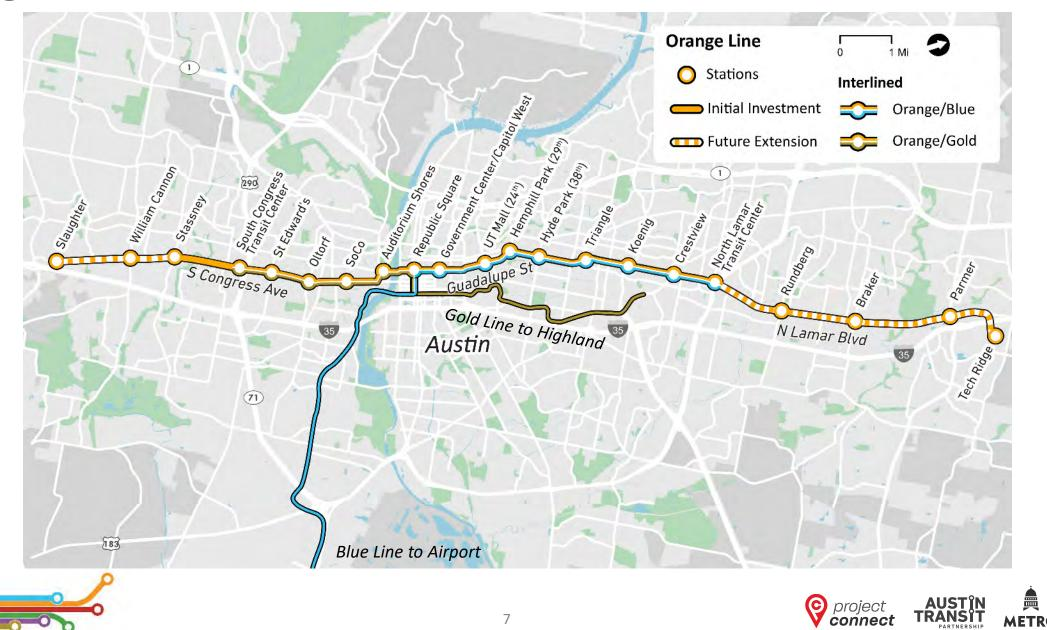
F

- Build a team that unifies City departments to support, facilitate and approve technical aspects of Project Connect within the City of Austin's purview to support overall project schedule
- o Identify and improve utility criteria, in partnership with City of Austin utility departments
- Identify and improve capital project permitting processes, in partnership with the Development Services Department and other departments
- Coordinate the City of Austin National Environmental Policy Act (NEPA) Environmental Impact Statement (EIS) participating agency process and monitor its implementation



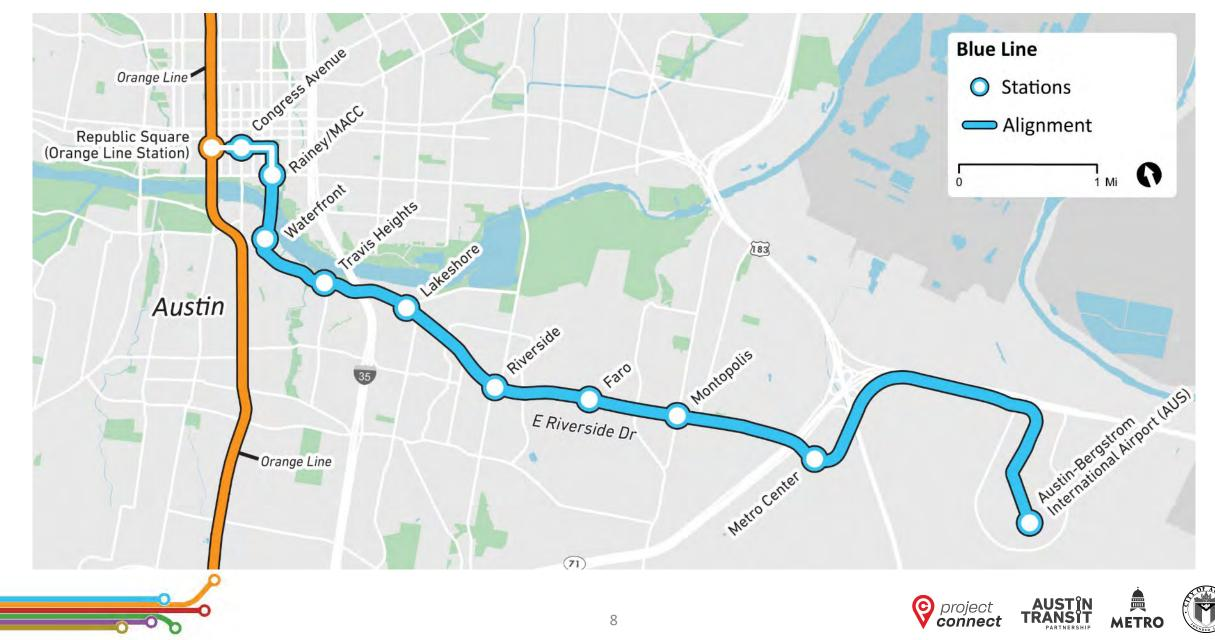


Orange Line – Corridor Overview

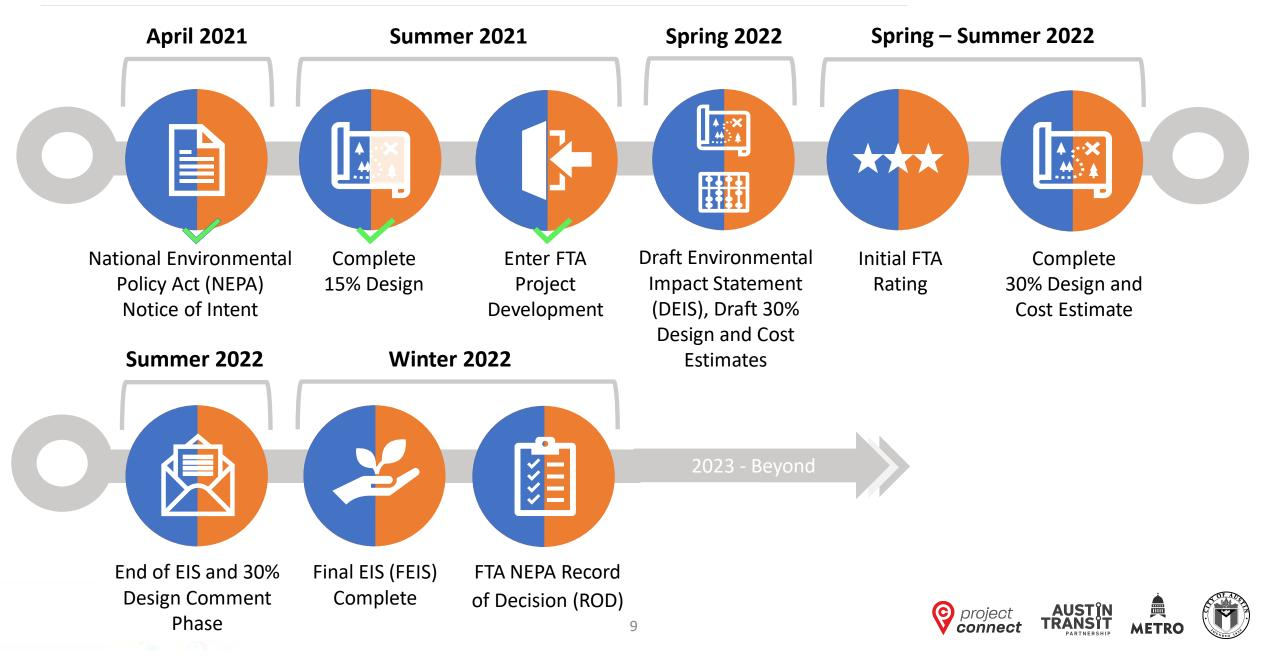




Blue Line – Corridor Overview



ORANGE & BLUE LINE – KEY MILESTONES (2021 – 2022)



Reimagining the Public Realm

a subtries

月出版的

Transit & Placemaking







Transit & Placemaking

LEED Certified Facilities – Julia Carson Transit Center (IndyGo)



Art in Station Design – Hollywood / Highland (LA Metro)

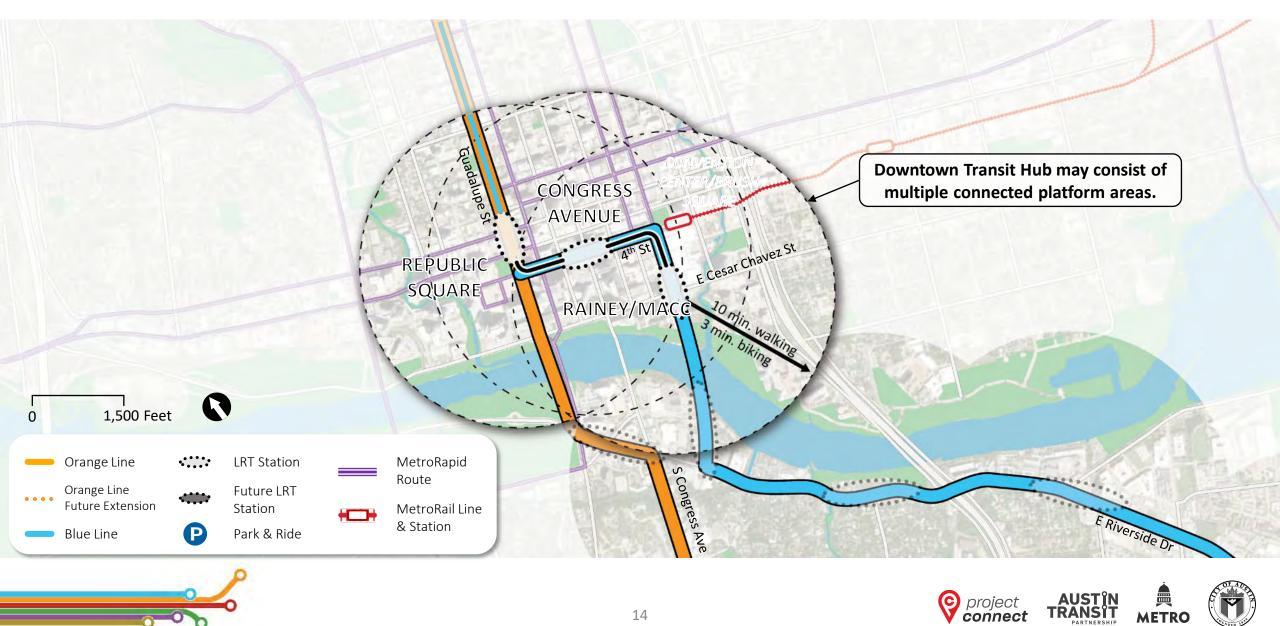




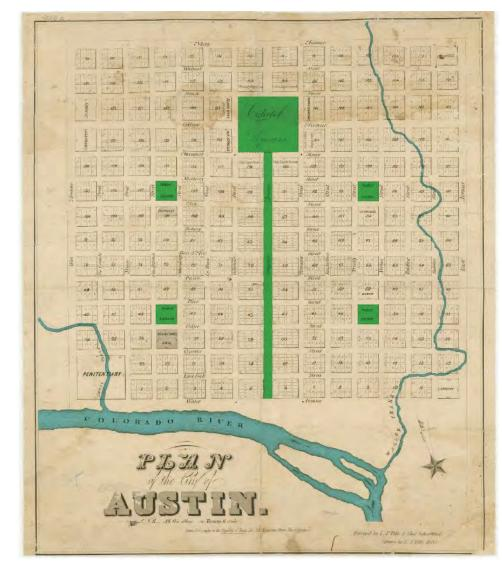


A HIGH-QUALITY MOBILITY EXPERIENCE FOR ALL





THE 1839 WALLER PLAN: THE ORIGINAL PLAN FOR AUSTIN



The original Austin plan positioned the new city between Shoal and Waller creeks, fronting the Colorado River — laying out a clear grid of streets and four public squares – Republic, Brush, Wooldridge, and Hamilton - and organized around the central spine and civic axis of Congress Avenue.





F

HISTORY OF RAIL DOWNTOWN



Three intercity passenger rail lines arrived in Austin along 3rd, 4th and 5th streets, with two great stations located on Congress Avenue, making it the preeminent transportation center of the region.



DOWNTOWN TRANSIT HUB: HIGH-QUALITY MOBILITY EXPERIENCE







圜

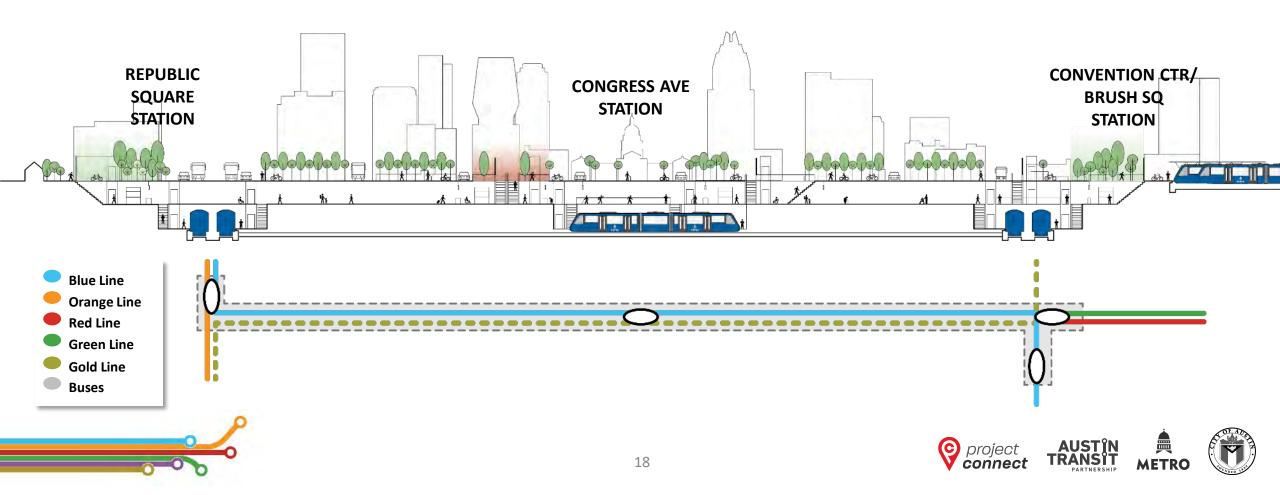
MET

FRANSîT

4TH STREET MOBILITY CORRIDOR

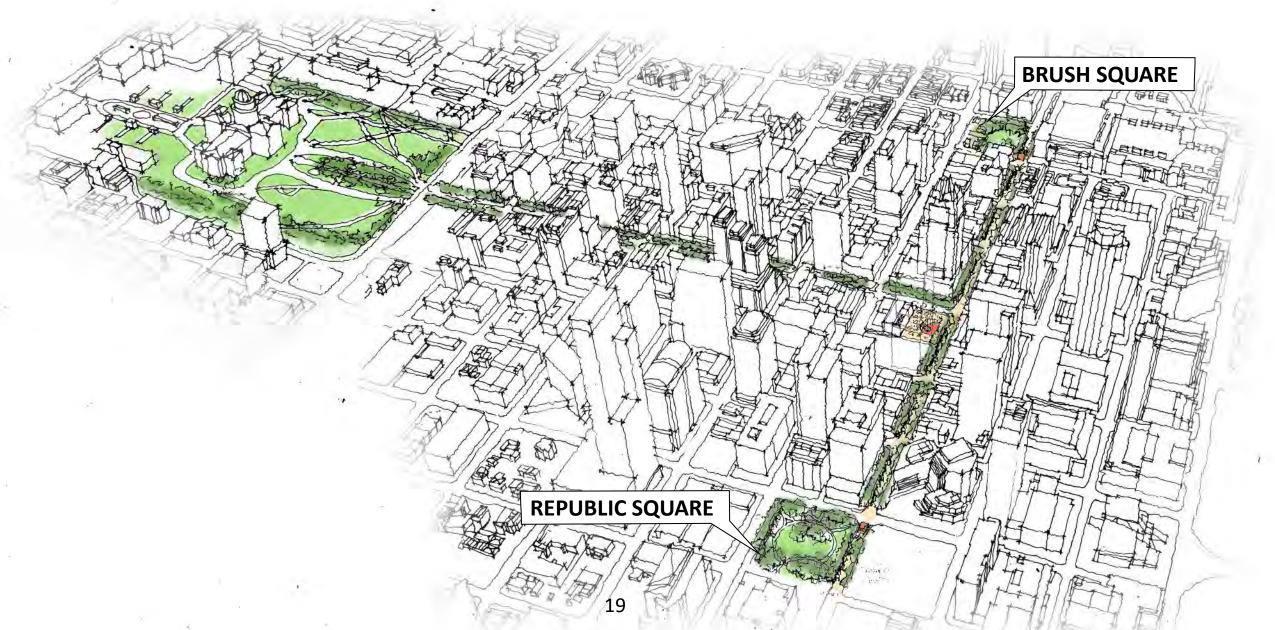
=

4th Street will be the heart of a new **multimodal transit hub for Austin**, with signature urban design.



4TH STREET CORRIDOR: GREEN SPINE

Ţ





4th Street at San Jacinto Boulevard, looking west



JASON'S OFF

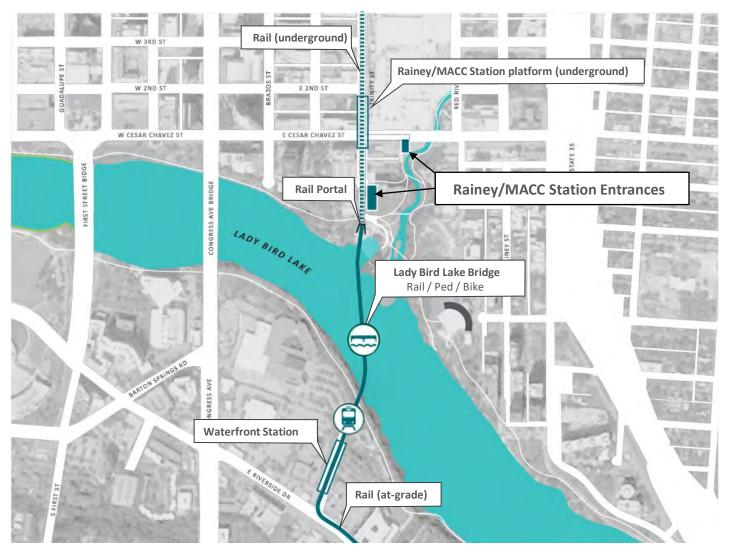
21

16th Street Mall, Denver, CO

ONE

Jampe

Blue Line Bridge



Key Rail Connections:

- South Shore: Above-ground station ("Waterfront")
- North Shore: underground station ("Rainey/MACC"")

Bridge modes:

- 1. Light rail (Blue Line) electric vehicles
- 2. Cyclists
- 3. Pedestrians

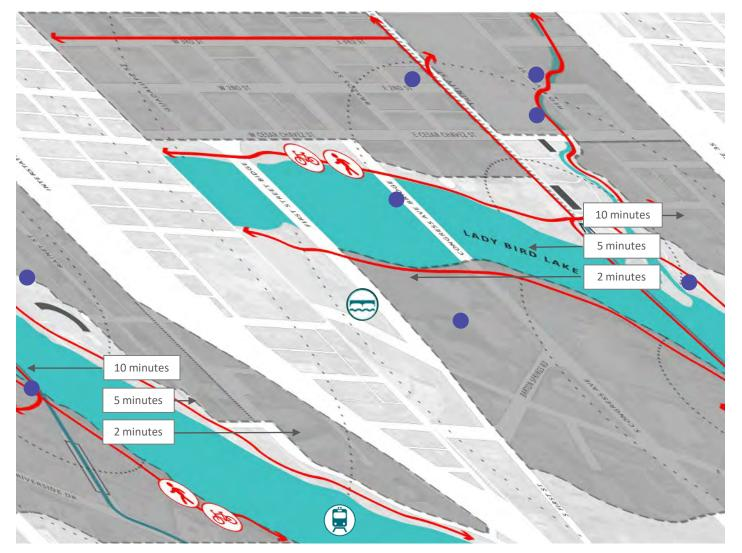
Other considerations:

- Connections to Butler Hike and Bike Trail and Waterloo Greenway
- Waller Creek Tunnel outfall structure
- Waller Creek Boathouse impacts





Blue Line Bridge: Connections



Pedestrian Connections

Walking time across the bridge: **<5** minutes

- Within <u>2 minutes</u> walking distance from bridge:
 - Rainey/MACC & Waterfront Station Entrances
 - South Central Waterfront
 - Waterloo Greenway Trails
 - Butler Hike/Bike Trail
 - Within 5 minutes walking distance from bridge:
 - ESB-MACC

.

.

- Rainey Street District
- Convention Center
- 6th Street & Congress Avenue
- Within <u>10 minutes</u> walking distance from bridge:
 - Long Center
 - Auditorium Shores
 - Palm School
 - Sanchez Elementary School



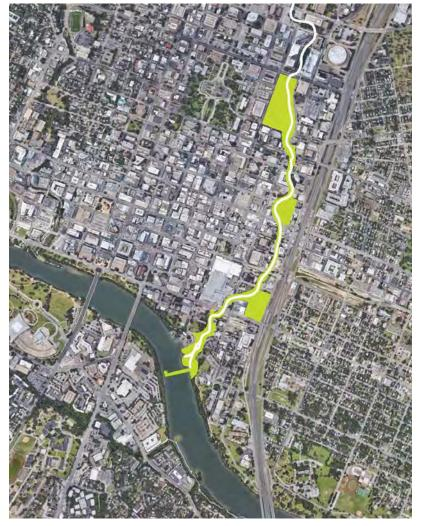


Blue Line Bridge: Landscape





Context: Waterloo Greenway and Pontoon Bridge*





*included in Council Approved Waller Creek Design Plan





Opportunity




- In addition to being an important mobility corridor connecting north and south Austin, this new bridge can be a <u>community connector</u> an inclusive PLACE serving the community broadly.
- A rare chance to create a new symbol for our community and our community's values.





History: Lady Bird Lake



Congress & Drake Bridges (1981)





Context: Natural Elements











Context: Human Use







Context: Bats!







Context: Austin's Pedestrian Bridges



New Longhorn Dam Pedestrian Bridge

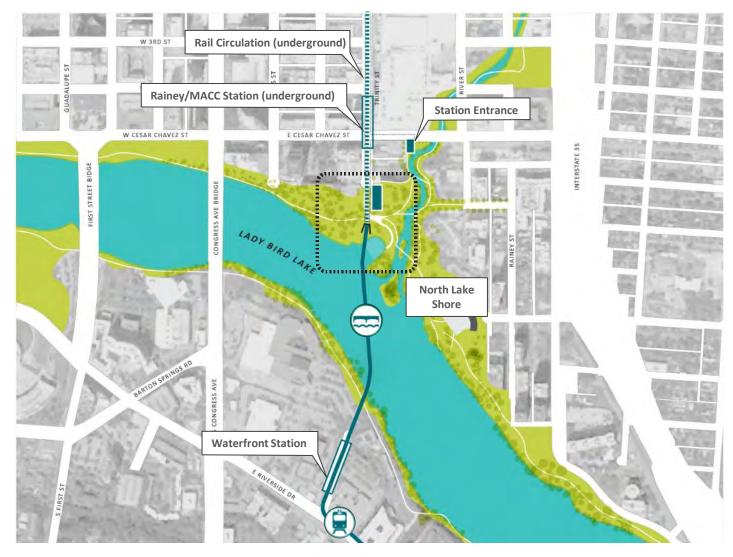


Pfluger Pedestrian Bridge





The Bridge: North Lake Shore Portal





The Bridge: North Shore Connections





Butler Hike/Bike Trail

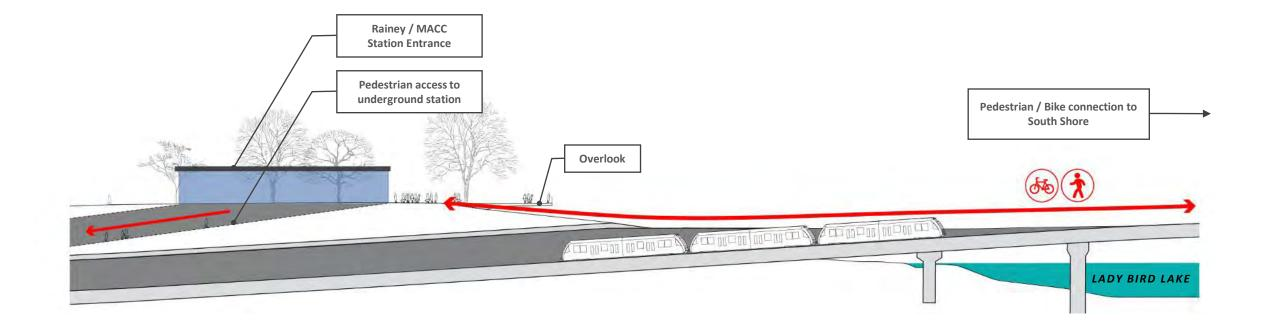


New Waterloo Greenway Bridge





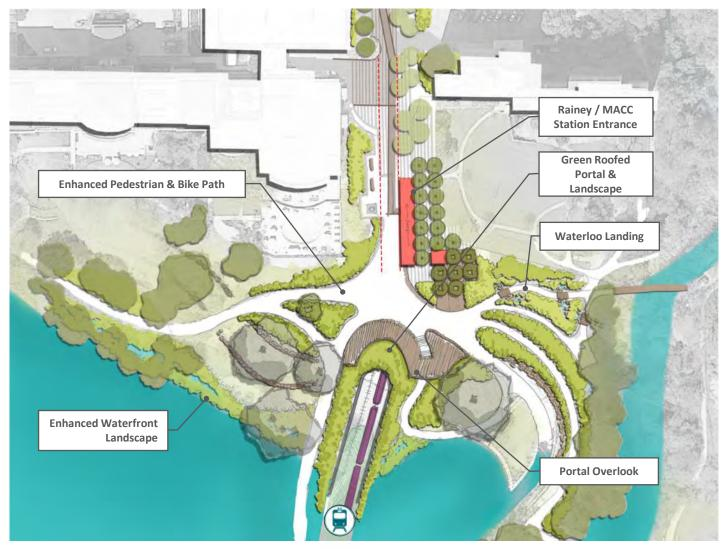
The Bridge: North Portal








Landscape Opportunities: Overview



Precedents







Blue & Orange Line Working Groups

North: Orange Line

•North Line

- •North Lamar
- North Guadalupe
- Drag

South: Orange Line

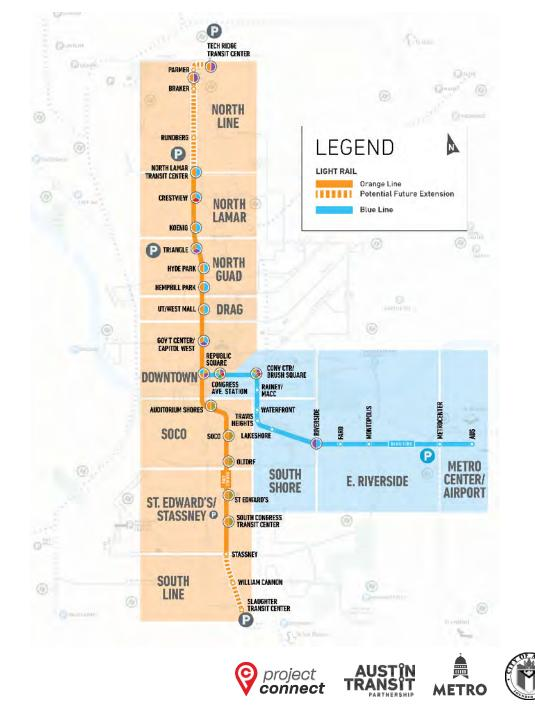
- •St. Edward's to Stassney
- •South Line

East: Blue Line

- •South Shore
- East Riverside
- •Metro Center/Airport

Central Alignment:

- •Downtown (BL/OL)
- •SoCo (OL)






Lady Bird Lake Bridge Workshop – High-level recap

- 10/12/21 from 5:30 7:00 p.m.
- Approximately 135 participants
- Many participants, including Austin Rowing Club members, expressed concerns about the Blue Line Project impact to the Waller Creek Boathouse and want more information about its potential relocation
- Other questions related to:
 - Use of buses on bridge
 - Congress Avenue Bridge bats
 - Noise level
 - Consideration of tunnel under Lady Bird Lake
 - Tunnel construction method and impacts
 - Parking availability
- Mapping exercise indicated that people would access the bridge using a variety of means, including by bicycle, on foot and by boat







Thank you!

