

Presentation on Presentation o for Commercial Developments

July 25th, 2022

Paul Books, Planner III; Robynne Heymans, Planner Senior; Thomas Rowlinson, Principal Planner; Randy Scott, Program Manager - Parks and Recreation Department





Proposed Formula

Required Parkland =

9.4 acres X Functional Population

1,000 people

- 9.4 acres per 1,000 people equals the established parks level of service
- Functional Population
 - The estimated commuter workforce of a new development discounted by their relative opportunity to access parkland, representing the full-time equivalent population of new development
 - Functional Population = Total Employees X Occupancy Rate X Operation Time X Percent Commuter from Outside City Limits x Percent working on-site (applies to office only, other uses are assumed 100%)

	Employee Density (SF Per Employee)	Occupancy Rate	Operational Hours	Percent Commuter	Percent Working On- Site
Industrial	2,500 SF	94%	70.8%	58%	100%
Retail	550 SF	95%	37.5%	58%	100%
Office	300 SF	92%	23.8%	58%	86.6%
Hotel	1,500 SF	-	70.8%	58%	100%





Proposed Requirements

Land Dedication – 9.4 Acres per 1,000 functional population

Fee-in-Lieu – \$3,781.32 per functional population

Development Fee – \$351.85 per functional population

Per SF by Use Category:

	Office	Retail	Industrial	Hotel
Fee-in-Lieu	\$1.3862/SF	\$1.4206/SF	\$0.5838/SF	\$1.0352/SF
Development Fee	\$0.1290/SF	\$0.1322/SF	\$0.0543/SF	\$0.0963/SF
Total:	\$1.5152/SF	\$1.5528/SF	\$0.6382/SF	\$1.1315/SF

Figures are preliminary and subject to change





Example of Application - Mixed Use

Commercial Step 1: Calculate Estimated Employees in Office Space

Total SF	SF/Employee	Total Employees
136,000	300	453

Commercial Step 2: Derive Functional Population of Office Space

Total Employees		Operation Hours		Percent Work On Site	Functional Population	
453	92%	23.8%	58%	86.6%	49.51	
А	В	С	D	E	Formula = A * B * C * D*E	

Commercial Step 3: Calculate Requirements of Office Space

Commercial Land Owed	Commercial Fee-In-Lieu	Commercial Development Fee
0.47 acres	\$188,523	\$17,544
Formula = (Functional Population/1000) x 9.4 acres	Formula = SF of Development x \$1.3862	Formula = SF of Development x \$0.1290



Total Requirement:

Land Owed	Fee-In-Lieu	Development Fee
5.48 acres	\$1,088,383	\$180,299

Residential Step 1: Calculate Residential Population

Total Units	SMART Units	Resident Population
309	0	525





Figures are approximate

Residential Step 2: Calculate Residential Requirements

	Residential	Residential
Residential Land Owed	Fee-In-Lieu	Development Fee
4.94 acres	\$899,681	\$162,685
Formula = (Total Units x 1.7 / 1,000)*9.4	Formula = People x \$2,912.17	Formula = People x \$526.49

Example of Application - Office

Step 1: Calculate Estimated Employees

Total SF	SF/Employee	Total Employees
325,000	300	1,083

Step 2: Derive Functional Population

Total Employees	Occupancy	Operation Hours	Percent Commuter	Percent Work on Site	Functional Population
1,083	92%	23.8%	58%	86.6%	119.14
А	В	С	D	E	Formula = A * B * C * D*E

The functional population subject to parkland dedication requirements is 119.14


Step 3: Calculate Requirements

Land Owed	Fee-In-Lieu	Development Fee
1.12 acres	\$459,515	\$41,925
Formula = (Functional Population/1000) x 9.4 acres	Formula = SF of Development x \$1.3862	Formula = SF of Development x \$0.1290

Figures are approximate



Urban Office Hypothetical

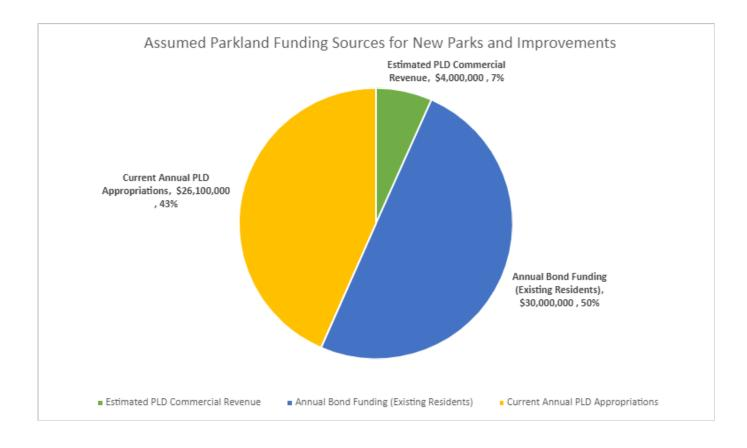


Projected Parkland Funding Sources

How PARD Pays for Growth

- If a commercial PLD ordinance was adopted, PARD anticipates collecting approximately \$4.3 million in fees.¹
- For FY23 PARD will be appropriating \$26 million from residential PLD.
- Bond funds are anticipated to be spent at a rate of \$30 million annually (2018 bond amounting to \$149 million over five years).

1. Based on DSD annual reporting of permitted commercial SF for FY21





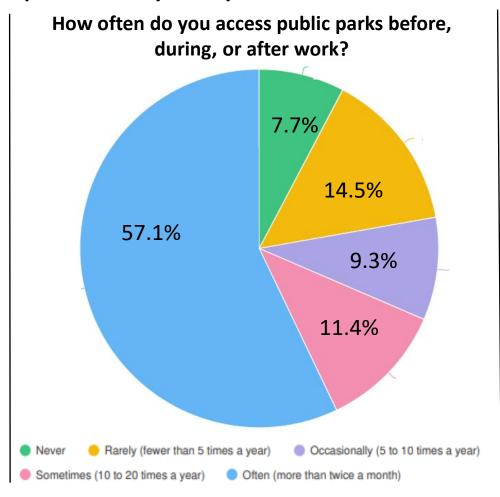


Community Input

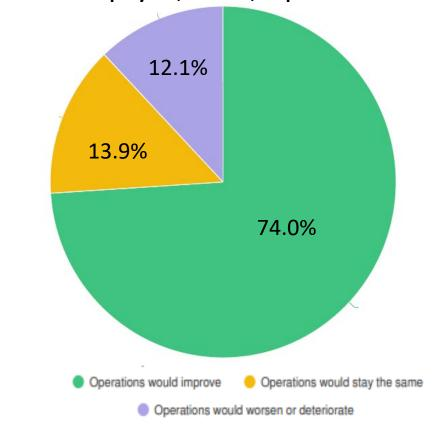
SpeakUp Austin – 328 Respondents May 9 - July 10th

Reoccurring Themes

- Changes in commuting patterns due to COVID-19
- Impacts on affordability
- Applicability and Exemptions
- Procedures and Clarifications



How do you think a commercial parkland dedication ordinance might impact a business' operations for employees, visitors, or patrons?







Stakeholder Engagement

- <u>6</u> stakeholder meetings held:
 - May 25, June 6, June 7, June 8, and July 7 (two sessions on same date)
- Minimum of <u>40</u> stakeholder groups engaged:
 - Parks Groups: Austin Parks Foundation, The Trail Foundation, Save Barton Creek Association, PODER, Tree Folks, Pease Park
 Conservancy, Shoal Creek Conservancy, Austin Outside, SOS Alliance, Go Austin Vamos Austin, Hill Country Conservancy, Keep Austin
 Beautiful, Barton Springs Conservancy, Waterloo Greenway, Environment Texas, River Watchers, Norwood Park Foundation
 - Development Groups: Downtown Austin Alliance, Real Estate Council of Austin, Austin Board of Realtors, Civilitude, Austin Chamber of Commerce, Thrower Design, Austin Hotel and Lodging Association, Austin Tech Alliance, US Hispanic Contractor's Association of Austin, Austin Contractors and Engineers Association, Austin Black Contractor's Association, Austin Permit Service, American Institute of Architects, Asian Contractor Association, Drenner Group, Associated General Contractors of Austin, Austin Tech Alliance, Austin Independent Business Association, DPR Construction, Garza EMC, Coleman and Associates, Endeavor Real Estate, McLean & Howard
- Multiple social media posts across Instagram, Facebook, and Twitter
- Newsletter announcements via Development Services Department
- Public notices mailed and posted in paper of record for public hearings





ee vs Land

FAQs: Requirements

PARD staff utilize code criteria to determine if parkland will be satisfied by land or fee, including location within the park deficient map and proximity to existing parkland.

Only about 10% of residential developments dedicate land, the rest pay 100% fees.

When land is required, it is most common for parkland to be satisfied by a combination of land dedication and fees.

The park deficient map determines a development's land context and impacts the requirements.

A commercial development inside the 'Urban Core' has a smaller distance between park deficient areas than projects outside the 'Urban Core', creating a more frequent occurrence of parkland dedication requirements being satisfied with land dedication.

Requirement Calculation

Fees and land requirement calculations are based on building size, measured in square feet. As with the residential ordinance, the fee schedule would be posted on the City's website.

Commercial properties would be included in the early determination process to provide certainty on the requirements to new developments.

and Context





FAQs: Applicability and Exemptions

There are no explicit exemptions in the ordinance, however it does not apply to Civic uses as defined in the Code 25-2-6 including: Schools, Hospitals, Daycares, Group Homes and Community/Cultural services

Commercial Parkland Dedication will only apply to net new square footage or units. Square footage or units that have previously satisfied parkland dedication requirements would not be required to satisfy them again.

Existing commercial buildings will not be charged until they go through a redevelopment requiring a building permit, site plan or subdivision that proposes additional square feet that did not previously satisfy the requirement.

There is no proposed minimum development size.





FAQs: Changes to Commuting patterns due to Covid-19

Requirements are adjusted annually to accommodate changing market and commuting trends:

Requirement is based on square footage; if future new office spaces become smaller to account for a decrease in usage resulting from new work models, then the requirement will decrease as a result.

Square footage by use is included in the ordinance and will be revisited with any update to the nexus study.

The commercial formula includes a reduction based on market occupancy percentages. This percentage would be updated annually.

The commercial formula includes a reduction based on commuting patterns. This percentage is based on the latest available longitudinal employer-household dynamics origin-destination employment statistics published by the United States Census Bureau. This data was published in 2021 and reflects 2019 commuting patterns. This percentage would be updated annually.





FAQs: Procedures and Clarifications

Timing of requirements: At the time of subdivision, site plan, or building permit, after the effective date of the new ordinance. The proposed effective date for this ordinance to take effect is January 1, 2023.

Credit for Open Space: Parkland can be counted toward open space requirements, such as Subchapter E. Parkland will always be open to the public, whereas open space can be private.

Offset for residential requirements: Setting the fees of parkland dedication is a policy decision made by City Council. City staff provides a fee schedule annually to City Council based on the methodology established by City Code.

Fee change over time: Existing ordinance refers to annual fee schedule based on a codified formula reflecting the average costs of parkland acquisition and development, and this will be the same for commercial. PARD conducts public outreach annually to inform stakeholders of new parkland dedication fees.





FAQs: Impacts on Affordability

- Typical hard costs for commercial developments range between \$148/sq ft \$657/sq ft, depending on use and construction type
 - This does not include the cost of land acquisition, building design, or contractor/developer overhead.
- Cost of parkland dedication fees currently range from \$0.64/sq ft to \$1.51/sq ft depending on the commercial building category. This is equivalent to about 0.27- 0.42% of the 'hard costs'.
- Commercial fee rates are expected to be comparable to those seen in other municipalities
 - Variation is likely due to costs associated with parkland acquisition and development

City	Office	Retail	Industrial	Hotel
Belmont, California*	\$3.16 per SF	\$1.90 per SF	\$1.27 per SF	\$569 per room
Atlanta, Georgia*	\$1.20 per SF	\$0.54 per SF	\$0.23 per SF	\$538 per room
Austin, Texas	\$1.51 per SF	\$1.55 per SF	\$0.64 per SF	\$1.135 per SF

^{*}impact fees





Fees Relationship to Pricing

- Recent report by the Texas A&M Real Estate Research Center surveyed development fee rates across Texas municipalities, but did not draw a correlation between fee rates and the price of homes.
- Development fees are a one-time cost only assessed to new units, and are one of the many factors that impact the cost of housing construction including materials and labor cost.
- Dr. Crompton of Texas A&M University argues that passing all costs to the consumer is unlikely, as market forces dictate price.

MAINTAINING A PARKS SYSTEM FOR ALL

Growing municipality has Three Options



Lower standards for parks and quality of life





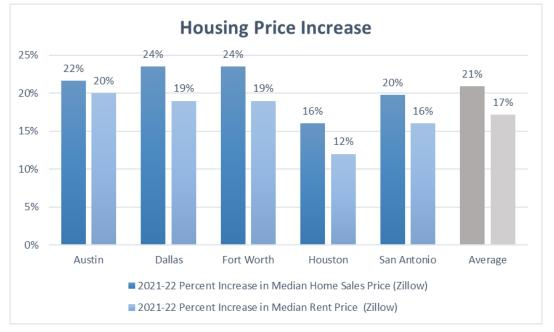


Development pays for itself through parkland dedication









Top: other Texas cities saw comparable increases in housing prices despite lower fees.

Left: Choices available to municipalities when assessing their parks system

Demonstrated Benefits

Over <u>100 parks</u> have been acquired or expanded through parkland dedication

Over <u>125 new acres</u> of parkland has been added from parkland dedication since 2018

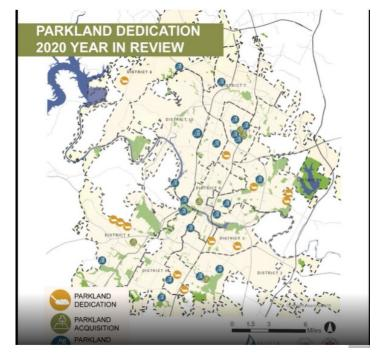
Over <u>76 park development projects</u> have been funded through parkland dedication since 2018



Tillery Pecan Neighborhood Park









Lawrence Street Pocket

Brashaw Crossing Vistas Neighborhood Park

Triangle Commons
Pocket Park

Parkland

Goodnight Ranch Pocket Park

Saltillo Plaza Pocket Park



Armadillo Neighborhood Park

Auditorium Shores Trailhead

ment

Battle Bend Neighborhood Park

George Washington Carver Juneteenth Memorial

Ponciana Neighborhood Park

Mustang Button Park



Tillery Street Pocket Park

Great Hills Neighborhood Park

Slaughter Creek Greenbelt

Parkland

Walnut Creek Greenbelt

Williamson Creek East Greenbelt

Updated Anticipated Timeline

May-July

• Continued Meetings with key stakeholders in small groups to receive feedback on ordinance language.

Late June / Early July • Draft Commercial Dedication Ordinance ready for stakeholder review

July 12

• Draft Commercial Parkland Dedication ordinance language to Planning Commission Action Postponed

July 20

• Draft Commercial Parkland Dedication ordinance language to Codes and Ordinances Joint Committee Cancelled

July 25

• Draft Commercial Parkland Dedication ordinance language to Parks and Recreation Board

July 28

Draft Commercial Parkland Dedication ordinance language to City Council

August 9

• Draft Commercial Parkland Dedication ordinance language returns to Planning Commission





Thank you

If you have any questions, Please contact:

Dedicated Email pld.commercial@austintexas.gov

Randy Scott, Parkland Acquisition/PLD Program Manager, randy.scott@austintexas.gov

Robynne Heymans, Senior Planner, robynne.heymans@austintexas.gov

Paul Books, Planner III, paul.books@austintexas.gov

Thomas Rowlinson, Principal Planner, thomas.rowlinson@austintexas.gov





