Agenda Hen 35

ORDINANCE NO.	•

AN ORDINANCE AMENDING ORDINANCE NO. 20050818-Z001, WHICH ADOPTED THE SOUTH CONGRESS COMBINED NEIGHBORHOOD PLAN AS AN ELEMENT OF THE AUSTIN TOMORROW COMPREHENSIVE PLAN, TO ESTABLISH LAND USE DESIGNATIONS ON THE FUTURE LAND USE MAP FOR CERTAIN PROPERTIES LOCATED ON WEST MOCKINGBIRD LANE, HUMMING BIRD LANE, BLUE BIRD LANE, RED BIRD LANE, WEST STASSNEY LANE AND SOUTH CONGRESS AVENUE (PLEASANT HILL SUBDISTRICT).

BE IT ORDAINED BY THE CITY COUNCIL OF THE CITY OF AUSTIN

PART 1. Ordinance No. 20050818-Z001 adopted the South Congress Combined Neighborhood Plan as an element of the Austin Tomorrow Comprehensive Plan.

PART 2. Ordinance No. 20050818-Z001 is amended to establish land use designations on the future land use map attached as Exhibit append incorporated in this ordinance, and described in Case NP-05-0020 at the Neighborhood Planning and Zoning Department, for properties within the following address ranges:

Addresses

Land Use Designation

106 West Mockingbird Lane Single-Family

110 West Mocking bird Lane

128 West Modelingbird Lime

0 West Mockinghird Lat

2051 West Mocking and Lane

206 West Mockingbird Lane

207 West Mockingbild Lane

300 West Mockingblid Lane

301 West Macking bird Lane

302 West Mockingbird Lane

304 West Mockingbird Lane

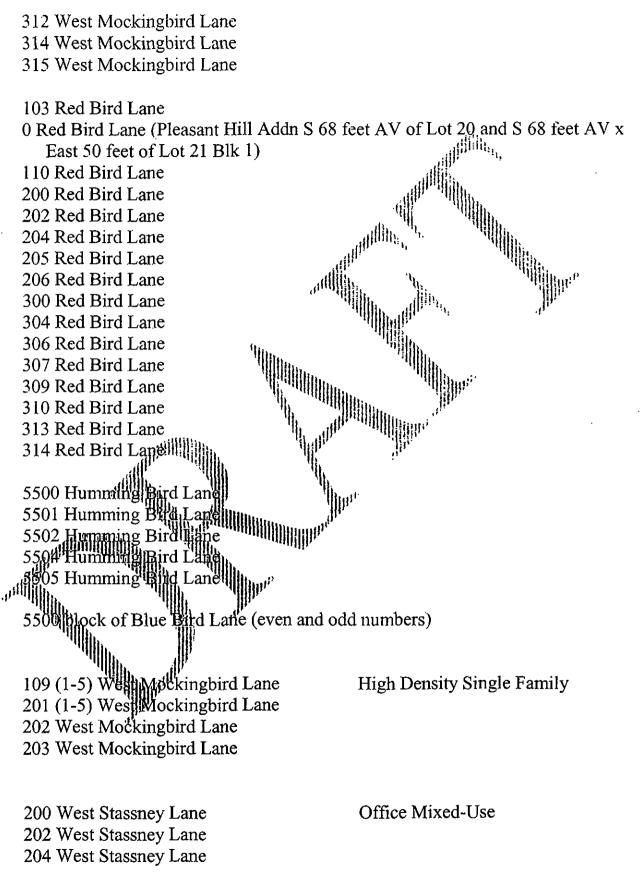
305 West Mockingbird Lane

306 West Mockingbird Lane

308 West Mockingbird Lane

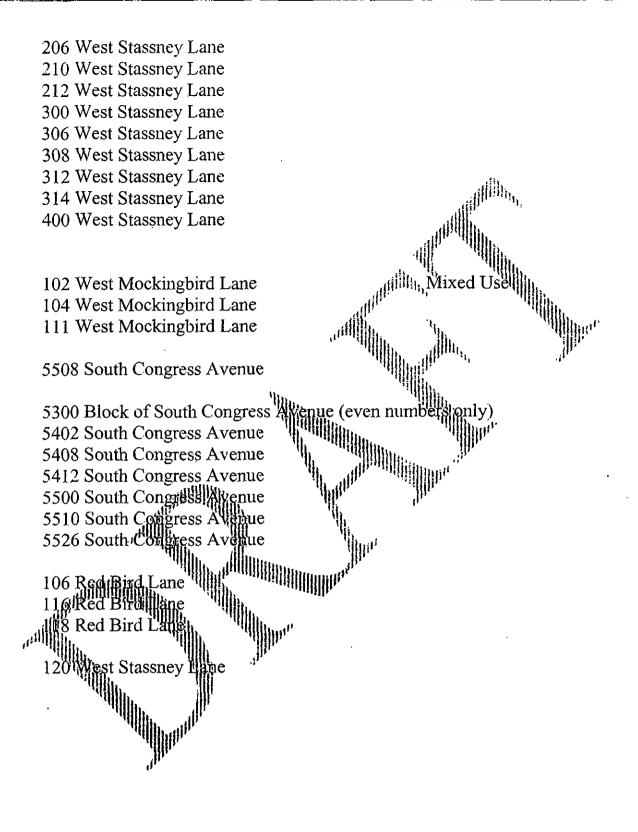
309 West Mockingbird Lane

311 West Mockingbird Lane

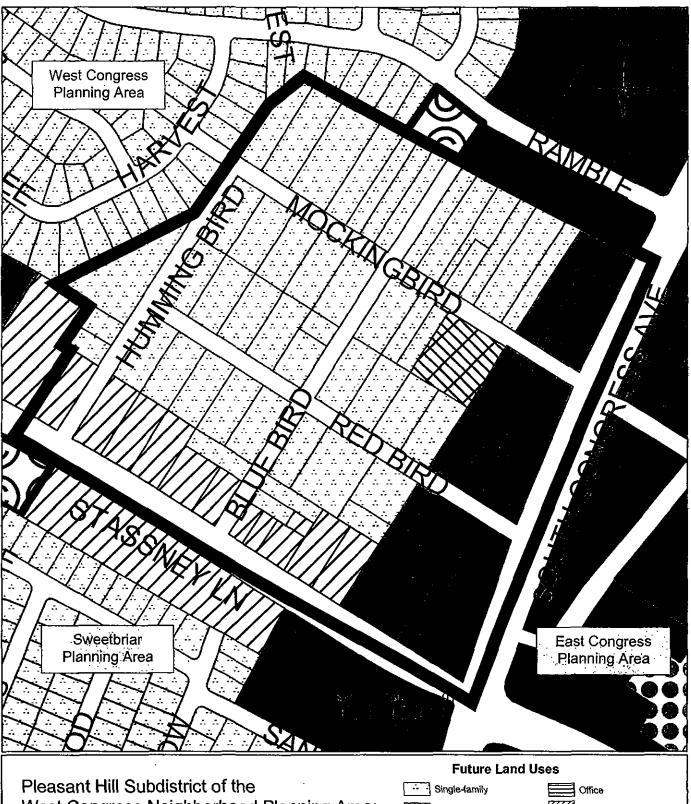


Date: 10/6/2005 12:56 PM Page 2 of 4
L:\CLW\GC\GL.A\council2005\10-6-2005\#10063 So Congress NP Amend draft ord 10-6 rev

COA Law Department Responsible Att'y: Marci Morrison



PART 3. This ordinance takes effect on _____ , 2005. PASSED AND APPROVED , 2005 APPROVED: David Allan Smith Shirley A. Brown City Clerk City Attorney



Pleasant Hill Subdistrict of the West Congress Neighborhood Planning Area: Future Land Use Map EXHIBIT A

City of Austin Neighborhood Planning and Zoning Department , October 6, 2005

A comprehensive plan does not constitute zoning.

High Density Single-family

Multi-family

Commercial

Mixed Use

Mixed Use/Office

| ♦ | ♦ Industry

Civic

্রিক্তিট্র Open Space

Pleasant Hill Subdistrict