# Zoning Public Hearing CITY OF AUSTIN RECOMMENDATION FOR COUNCIL ACTION

AGENDA ITEM NO.: Z-7

**AGENDA DATE: Thu 05/19/2005** 

PAGE: 1 of 1

<u>SUBJECT</u>: C14-04-0185 - Neches Oak Towers - Conduct a public hearing and approve an ordinance amending Chapter 25-2 of the Austin City Code by zoning property locally known as 501 East 10<sup>th</sup> Street (Waller Creek Watershed) from general commercial services (CS) district zoning to central business district (CBD) district zoning. Zoning and Platting Commission Recommendation: To grant central business district-conditional overlay (CBD-CO) combining district zoning. Applicant: Texas Elementary Principals and Supervisors. Agent: Steven Soward and Assoc (Steven Soward). City Staff: Glenn Rhoades, 974-2775.

REQUESTING Neighborhood Planning DIRECTOR'S

DEPARTMENT: and Zoning AUTHORIZATION: Greg Guernsey

RCA Serial#: 8850 Date: 05/19/05 Original: Yes Published:

Disposition: Adjusted version published:

# ZONING CHANGE REVIEW SHEET

<u>CASE</u>: C14-04-0185 <u>Z.A.P. DATE</u>: January 4, 2005

January 18, 2005 February 1, 2005 March 1, 2005 April 19, 2005

C.C. DATE: May 19, 2005

ADDRESS: 501 East 10th Street

OWNERS: Texas Elementary Principals and Supervisors
Association

AGENT: Steven Soward and Assoc

(Steven Soward)

**ZONING FROM: CS** 

TO: CBD

AREA: .202 acres

# **SUMMARY STAFF RECOMMENDATION:**

Staff's alternate recommendation is CBD-CO, Central Business District-Conditional Overlay district zoning. The conditional overlay will limit trips to 2,000 per day.

# ISSUES:

The Historic Preservation Officer is looking into the potential for historic zoning on a related case (C14-04-0173). Please see attached report to that case from Steve Sadowski. The property was considered by the Historic Landmark Commission on March 28, 2005. The motion to grant Historic zoning failed on a vote of 3-3 and is being forwarded without a recommendation.

The applicant is requesting the proposed change in order to use the site for a mixture of residential and office uses.

The site is in a Capitol View Corridor and will be limited in height. The height limitation will be determined prior to the submittal of a site plan.

### **ZONING AND PLATTING COMMISSION RECOMMENDATION:**

January 4, 2005 – Postponed at the request of the applicant to 1/18/05 (Vote: 9-0).

January 18, 2005 - Postponed to 3/1/05 at the request of Commission (Vote: 7-0, J. Martinez and M. Whaley-Hawthorn absent).

March 1, 2005 - Postponed at the request of staff until 4/19/05.

April 19, 2005 - Approved CBD-CO. The conditional overlay will limit vehicle3 trips to 2,000 per day (Vote: 6-1, K. Jackson and C. Hammond - absent).

# **EXISTING ZONING AND LAND USES:**

	ZONING LAND USES	
Site	CS	Texas Elementary Principals and Supervisors Association,
North	MF-4, CS-1	Parking
South	MF-4	Single Family

	Lounge	
East	CS-1-H, CS-1	German-American Heritage Association, Lounge.
West	DMU	Church

AREA STUDY: NA

TIA: N/A

WATERSHED: Waller Creek

**DESIRED DEVELOPMENT ZONE: Yes** 

**CAPITOL VIEW CORRIDOR: Yes** 

HILL COUNTRY ROADWAY: N/A

# **NEIGHBORHOOD ORGANIZATIONS:**

#402 - Downtown Austin Neighborhood Association

#438 - Downtown Austin Alliance

#477 - El Concilio, Coalition of Mexican American Neighborhood Associations

#511 - Austin Neighborhoods Council

#623 - City of Austin Downtown Commission

#960 - Lower Waller Creek

# **CASE HISTORIES:**

NUMBER	REQUEST	PLANNING COMMISSION	CITY COUNCIL	
C14-99-0103	CS-1 to CBD	Approved CBD-CURE (Vote: 7-0). 7/13/99.	Approved CBD-CURE. The CURE reduced the number of off-street parking from 170 to 0 (Vote: 7-0). 8/19/99.	
		Approved CBD-CO. The CO limits trips to 5,000 per day (Vote: 8-0). 8/29/00	Approved PC recommendation (Vote: 7-0). 12/4/00.	

## **ABUTTING STREETS:**

Name	ROW	Pavement	Classification	Sidewalks	Bike Route	Bus Service
E. 10 <sup>th</sup> St.	80'	56'	Collector	Yes	No	No
Neches St.	80'	Varies	Collector	No	No	No

CITY COUNCIL DATE: 5-19-05

**ACTION:** 

**ORDINANCE READINGS: 1st** 

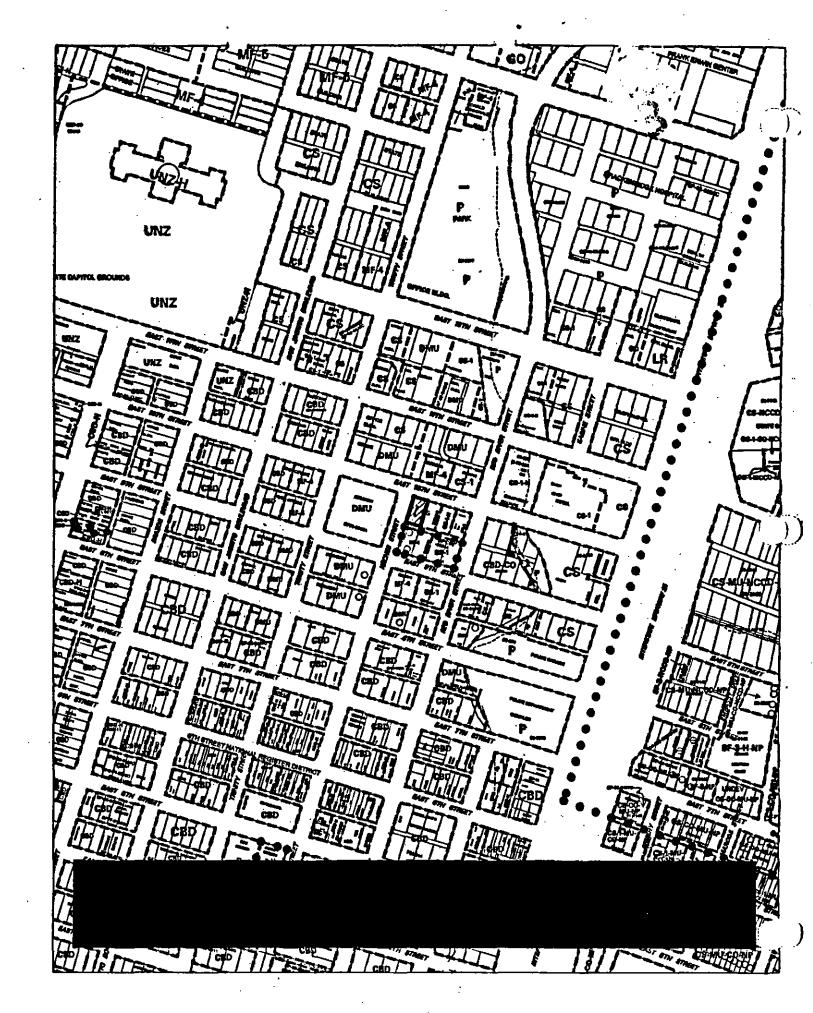
2<sup>nd</sup>

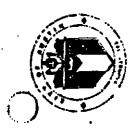
 $3^{rd}$ 

**ORDINANCE NUMBER:** 

**CASE MANAGER:** Glenn Rhoades

**PHONE:** 974-2775










Subdivision
Subdivision
Center Line



### STAFF RECOMMENDATION

Staff's alternate recommendation is CBD-CO, Central Business District-Conditional Overlay district zoning. The conditional overlay will limit trips to 2,000 per day.

### BASIS FOR RECOMMENDATION

The proposed zoning should be consistent with the purpose statement of the district sought.

CBD, Central Business District Zoning is intended for the commercial core area of Austin, permitting a wide variety of office, commercial, residential and civic activities commensurate with the regional and statewide significance of downtown Austin and the adjacent State Capitol.

The proposed change meets the purpose statement set forth in the Land Development Code. In addition, it will offer the potential for residential and mixed uses, and should be encouraged in the urban core.

The proposed zoning should promote consistency, and orderly planning.

The subject tract is compatible with the surrounding area and is adjacent to CBD zoning to the east and DMU zoning to the west. In addition, the property is in a Capitol View Corridor and will therefore be limited in height and will be compatible in scale to the adjacent existing structures.

The proposed zoning should allow for a reasonable use of the property.

The subject tract is in the urban core near similarly zoned properties. Staff believes that due to the nature of the area, the applicant's request is a fair and reasonable use of the site.

### **EXISTING CONDITIONS**

### Site Characteristics

The site is currently developed with single-family residence and a lounge.

# **Transportation**

No additional right-of-way is needed at this time.

The trip generation under the requested zoning is estimated to be 5,400 trips per day, assuming that the site develops to the maximum intensity allowed under the zoning classification (without consideration of setbacks, environmental constraints, or other site characteristics).

A traffic impact analysis was waived for this case because the applicant agreed to limit the intensity and uses for this development. If the zoning is granted, development should be limited through a conditional overlay to less than 2,000 vehicle trips per day. [LDC, 25-6-117]

### **Impervious Cover**

The maximum impervious cover allowed under CBD zoning is 100%.

# **Environmental**

The site is not located over the Edwards Aquifer Recharge Zone. The site is located in the Waller Creek Watershed of the Colorado River Basin, which is classified as an Urban Watershed by Chapter 25-8 of the City's Land Development Code. It is in the Desired Development Zone.

Impervious cover is not limited in this watershed class; therefore the zoning district impervious cover limits will apply.

This site is required to provide on-site structural water quality controls (or payment in lieu of) for all development and/or redevelopment when 5,000 s.f. cumulative is exceeded, and detention for the two-year storm. At this time, no information has been provided as to whether this property has any pre-existing approvals which would preempt current water quality or Code requirements.

According to flood plain maps, there is no flood plain within the project area.

At this time, site-specific information is unavailable regarding existing trees and other vegetation, areas of steep slope, or other environmental features such as bluffs, springs, canyon rimrock, caves, sinkholes, and wetlands.

Standard landscaping and tree protection will be required in accordance with LDC 25-2 and 25-8 for all development and/or redevelopment.

# Right of Way

The scope of this review is limited to the identification of needs for dedication and/or reservation of right-of-way for funded Capital Improvement Program (C.I.P.) Roadway Construction Projects and Transportation Systems Management (T.S.M.) Projects planned for implementation by the City of Austin. No aspect of the proposed project is being considered or approved with this review other than the need for right-of-way for City projects. There are separate right-of-way dedication and reservation requirements enforced by other Departments and other jurisdictions to secure right-of-way for roadway improvements contained in the Austin Metropolitan Area Roadway Plan, roadway projects funded by County and State agencies, and for dedication in accordance with the functional classification of the roadway.

We have reviewed the proposed subdivision, site plan, or zoning case and anticipate no additional requirement for right-of-way dedication or reservation for funded C.I.P. or T.S.M. projects at this location.

### Water and Wastewater

The site is currently served with City water and wastewater utilities. If water or wastewater utility improvements, or offsite main extension, or system upgrades, or utility relocation, or utility adjustment are necessary for the landowner the landowner, at own expense, will be responsible for providing.

The water and wastewater utility plan must be reviewed and approved by thee Austin Water Utility. The plan must be in accordance with the City design criteria. The utility construction must be inspected by the City. The landowner must pay all associated City plan review and construction

inspection fees. Also, the landowner must pay the tap and impact fee once the landowner makes an application for a City water and wastewater utility tap permit.

# Compatibility Standards

This site is not subject to compatibility development regulations.

This site is located within multiple capitol view corridors. Building height limits will be established by separate Capitol View Corridor Determination application, which will be required prior to site plan submittal.

22. Zoning: C814-04-0144 - 6th and Lamar

Location: 601-711 North Lamar, Town Lake Watershed

Owner/Applicant: Broadcast Finacial Services Inc. (E.B. Granger and Berr Properties

(E.B. Granger)

Agent: Schlosser Development (David Vitanza)

Prev. Postponed on 3/1/05 (applicant); Postponed on 3/15/05 (ZAP -

Postponements Agenda error); Postponed on 3/29/05 (applicant)

Request: CS to PUD

Staff Rec.: RECOMMENDED

Staff: Glenn Rhoades, 974-2775, glenn.rhoades@ci.austin.tx.us

Neighborhood Planning and Zoning

POSTPONED TO 06/21/05 (APPLICANT) [J.M; M.W  $2^{ND}$ ] (7-0) K.J; C.H – ABSENT

23. Zoning: C14-04-0173 - Neches Oak Tower

Location: 901-903 Neches St and 900 Red River St., Waller Creek Watershed

Owner/Applicant: Jimmy Nasour, Stephen Soward, Raymond Francis, Agent: Stephen Soward and Associates (Stephen Soward)

Request: MF-4 and CS-1 to CBD-CO

Staff Rec.: RECOMMENDED

Staff: Glenn Rhoades, 974-2775, glenn.rhoades@ci.austin.tx.us

Neighborhood Planning and Zoning

APPROVED STAFF'S RECOMMENDATION FOR CBD-CO ZONING WITH 2000 VEHICLE TRIPS PER DAY.

[J.M; T.R 2<sup>ND</sup>] (6-1) B.B – NAY; K.J; C.H – ABSENT

24. Zoning: C14-04-0185 - Neches Oak Tower

Location: 501 E. 10th Street, Waller Creek Watershed

Owner/Applicant: Texas Elementary Principals and Supervisors Association

Agent: Stephen Soward and Associates (Stephen Soward)

Request: CS to CBD-CO
Staff Rec.: RECOMMENDED

Staff: Glenn Rhoades, 974-2775, glenn.rhoades@ci.austin.tx.us

Neighborhood Planning and Zoning

APPROVED STAFF'S RECOMMENDATION FOR CBD-CO ZONING WITH 2000 VEHICLE TRIPS PER DAY.

 $[J.M; T.R \ 2^{ND}]$  (6-1) B.B - NAY; K.J; C.H - ABSENT