

AGENDA ITEM NO.: 24

AGENDA DATE: Thu 02/09/2006

PAGE: 1 of 1

<u>SUBJECT</u>: Set public hearings for the limited purpose annexation of the Winfield MUD No. 2 Area (Approximately 575 acres in Travis County and Hays County approximately 1.5 miles east of I.H. 35 South and south of Turnersville Road). Suggested dates and times: March 2, 2006 at 6:00 p.m., City Hall Council Chambers; and March 9, 2006 at 6:00 p.m., City Hall Council Chambers, 301 W 2nd Street.

AMOUNT & SOURCE OF FUNDING: N/A

FISCAL NOTE: N/A

REQUESTING Neighborhood Planning DIRECTOR'S

DEPARTMENT: and Zoning **AUTHORIZATION:** Greg Guernsey

FOR MORE INFORMATION CONTACT: Virginia Collier, 974-2022; Jackie Chuter, 974-2613; Sylvia Arzola, 974-6448

<u>PRIOR COUNCIL ACTION:</u> 05/19/05 - Council consented to the creation of the MUD and authorized for staff to enter into Strategic Partnership Agreement negotiations

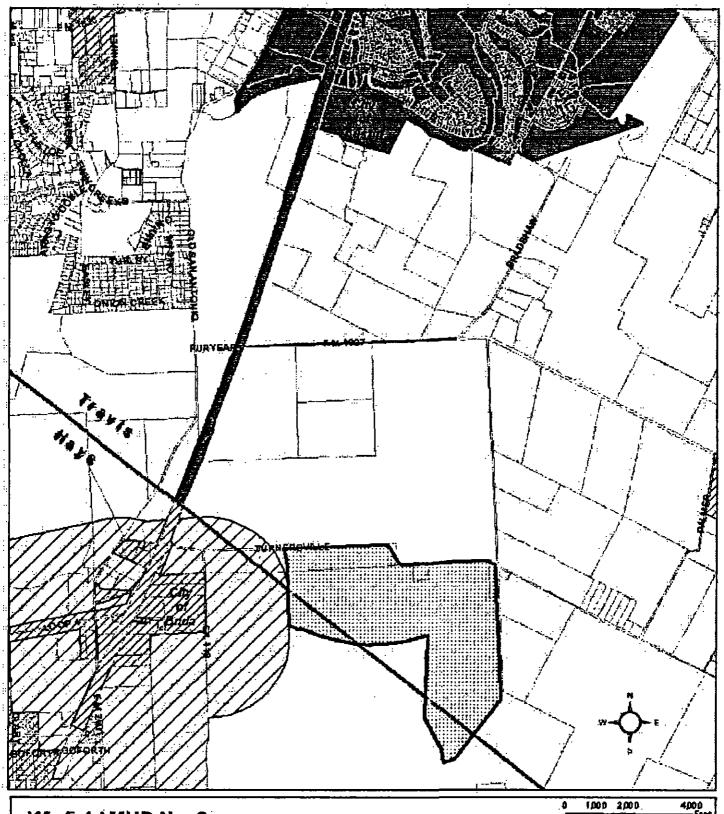
BOARD AND COMMISSION ACTION: N/A

The Winfield MUD No. 2 Area (approximately 575 acres) is located in Travis County and Hays County approximately 1.5 miles east of IH 35 South and south of Turnersville Road. The proposed land use for Winfield MUD No. 2 includes office and industrial development. This area is being annexed in accordance with the terms of the Strategic Partnership Agreement (SPA) between the City of Austin and Winfield MUD No. 2.

RCA Scrial#: 10990 Date: 02/09/06 Original: Yes Published: Fri 02/03/2006

Disposition:

Adjusted version published:



Winfield MUD No. 2 Limited Purpose Annexation Area



City of Austin Neighborhood Flanning & Zbning Department January 17, 2008

This map it as been produced by the City of Austin Ringhborhood Planning & Zhring Department for general planning purposes only and is not warranted for any other use. No warranty is made by the City regarding its accuracy or completeness.

Legend

ANNEXATION AREA





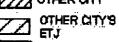
FULL PURPOSE

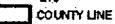


LIMITED PURPOSE



OTHER CITY





ETJ