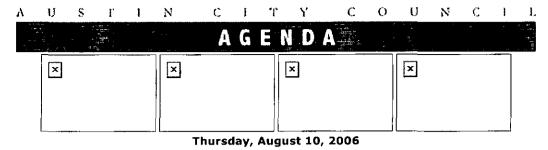
Items Attach





Communications and Technology Management RECOMMENDATION FOR COUNCIL ACTION

ITEM No. 3

Subject: Approve an ordinance changing the street name Charter Oak Lane to Florencia Lane.

Amount and Source of Funding: The application fee of \$415 has been paid. The processing fee of \$646.47 has been determined.

Fiscal Note: There is no unanticipated fiscal impact. A fiscal note is not required.

Additional Backup Material (click to open) D Supporting_Documents and_Map D Ordinance	For More Information: Cathy Winfrey 512-974-2398; Robert Pellette 512-974-1670
---	--

A proposal to change the street name Charter Oak Lane to Florencia Lane has been initiated by the property owners of Charter Oak Lane with 100% agreement by the property owners for the purpose of neighborhood enhancement. Staff has determined this request to be consistent with City regulations and recommends approval. AFD, APD, EMS and 911 Addressing concur with this street name change.

NC-06-003 Street Name Change (Charter Oak Lane to Florencia Lane)

LEGAL DESCRIPTION

BEING ALL OF THAT CERTAIN STREET IN THE CITY OF AUSTIN, TRAVIS COUNTY, TEXAS, KNOWN AS CHARTER OAK LANE OF WHICH SAID STREET IS SHOWN ON AND DEDICATED BY THE MEADOWS AT TRINITY CROSSING PHASE 2-B, A SUBDIVISION IN THE CITY OF AUSTIN FOUND OF RECORD IN BOOK 95, PAGE'S 200 THROUGH 203 INCLUSIVE OF THE PLAT RECORDS OF TRAVIS COUNTY, TEXAS, AND SUBSEQUENTLY SHOWN ON THE PLATS OF THE MEADOWS AT TRINITY CROSSING PHASE 2-B-1, A SUBDIVISION IN THE CITY OF AUSTIN FOUND OF RECORD IN BOOK 96, PAGE'S 89 THROUGH 93 INCLUSIVE OF SAID PLAT RECORDS AND THE MEADOWS AT TRINITY CROSSING PHASE 2-B-1. AMENDED PLAT OF, A SUBDIVISION IN THE CITY OF AUSTIN FOUND OF RECORD IN BOOK 99, PAGE'S 196 THROUGH 200 INCLUSIVE OF SAID PLAT RECORDS, ALL OF SAID CHARTER OAK LANE IS TO BE CHANGED TO FLORENCIA LANE AS SHOWN ON THE ATTACHED SKETCH.

DESCRIPTION PREPARED BY: John Moore APPROVED: 06/26/2006

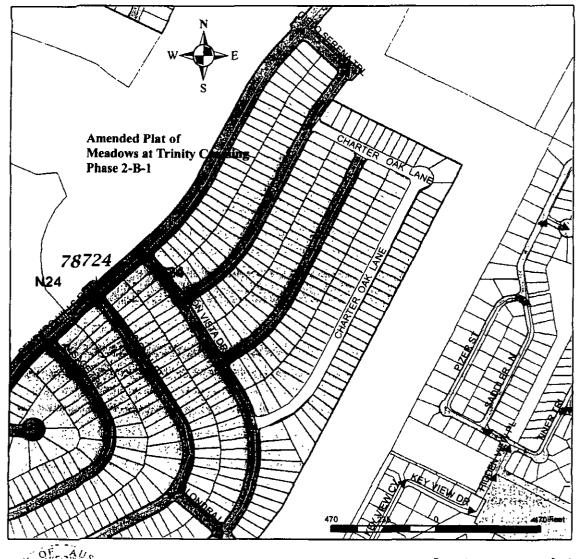
John E. Moore, R.P.L.S. No. 4520 Department of Public Works Engineering Services Division

REFERENCES Austin Grid P-24 TCAD Map 2-1533, 2-1536, 2-1733 & 2-1736

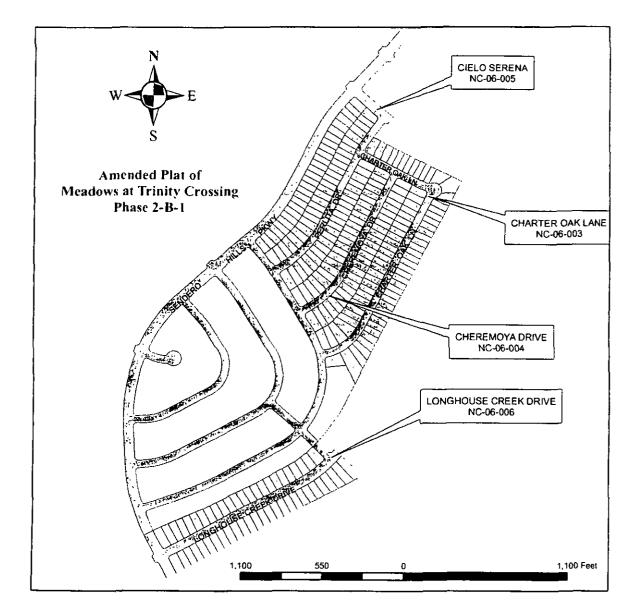
Proposed Street Name Change Charter Oak Lane to Florencia Lane NC-06-003

,

NDED NOED



This map has been produced by the City of Austin as a working staff map and is not warranted for any other use No warrantly is made by the city regarding its accuracy or completeness. Reproduction is not permitted without prior written permission from City of Austin - Regional Mapping Amended Plat of Meadows at Trinity Crossing, Phase 2-B-1





NC-06-003 Charter Oak Lane -> Florencia Lane NC-06-004 Cheremoya Drive -> Seville Drive NC-06-005 Cielo Serena Trail -> Cordoba Drive NC-06-006 Longhouse Creek Drive -> Toscana Avenue This map has been produced by the City of Austin as a working staff map and is not warranted for any other use. No warranty is made by the city regarding its accuracy or completeness.

Reproduction is not permitted without prior written permission from; City of Austin - Regional Mapping

Moore, John

From: Winfrey, Cathy

Sent: Tuesday, June 13, 2006 12:27 PM

To: Moore, John

Subject: Field Notes Request for Charter Oak Lane Street Name Change

John:

RE: NC-06-003

Please prepare Field Notes for a Street Name Change Request for the entire length of *Charter Oak Lane*, changing it to *Florencia Lane* from the intersection of Charter Oak Lane with Pinon Vista Dr approximately 1400 ft north, to where it turns northwest, and then for another 570 ft to its intersection with Perlita Drive. This proposal is requested for purposes of Neighborhood Enhancement as outlined in Austin City Code.

The right-of-way, dedicated on various maps and plats, is located within the City of Austin's Full-Purpose Jurisdiction and is located on city grid P24

A map of the area is attached. The funding for street signs will be paid for by the applicant. We request these Field Notes as soon as possible, in order to address this request in a timely manner.

If you have any questions, please contact me at 974-2398

Thank you John!

Cathy Winfrey GIS Technician City of Austin 974-2398

CITY OF AUSTIN CTM/GIS SERVICES ADDRESSING AND LAND INFORMATION 505 BARTON SPRINGS RD SUITE 1070 AUSTIN, TX 78704 OFFICE: 974-3247 FAX. 974-3337

Date: June 9, 2006

Request # NC-06-003

REQUEST FOR COMMENT OF PROPOSED STREET NAME CHANGE (Please review and return within 8 working days)

Requestor:		Westminster Falcon / Trinity LLP
Reason for Re	quest:	Neighborhood enhancement
Existing Street	t Name:	Charter Oak Lane
Address	Range:	5900—6325
Proposed Stre	et Name:	Florencia Lane
Limits of Prop	osed Street	Name Change:
FROM:	Intersection	of Charter Oak Lane with Piñon Vista Drive
TO:	Approximately 1400 ft north, to where it turns left, and then another 570 ft west to the intersection w/ Perlite Drive	
Processing Fe	e:	\$415
Street Sign Fe	e Estimate:	\$260.00 / sign
COMMENTS: Number of Pro	perty Owne	rs Affected:1
Number of Pro	perty Owne	rs Notified:1

Agency: Austin Fire Department

1 concur with this street name change

I do not concur with this street name change

COMMENTS:

Chief of Communications, AFD

Palmer Buck

Signature Date 6-20-0

CITY OF AUSTIN CTM/GIS SERVICES ADDRESSING AND LAND INFORMATION 505 BARTON SPRINGS RD SUITE 1070 AUSTIN, TX 78704 OFFICE: 974-3247 FAX: 974-3337

Date: June 9, 2006

Request # NC-06-003

REQUEST FOR COMMENT OF PROPOSED STREET NAME CHANGE (Please review and return within 8 working days)

Requestor:	-	Westminster Falcon / Trinity LLP
Reason for Rea	quest:	Neighborhood enhancement
Existing Street	Name:	Charter Oak Lane
Address I	Range:	5900—6325
Proposed Stree	et Name:	Florencia Lane
Limits of Propo	osed Street	Name Change:
FROM:	Intersection	of Charter Oak Lane with Piñon Vista Drive
TO:		ely 1400 ft north, to where it turns left, and then another 570 ft west ection w/ Perlita Drive
Processing Fee	e:	\$415
Street Sign Fee	e Estimate:	\$260.00 / sign
COMMENTS: Number of Pro	perty Owne	rs Affected:1
Number of Pro	perty Owne	rs Notified:1

Agency: Austin Police Department

- -2 I concur with this street name change
- □ I do not concur with this street name change

COMMENTS:

APD Dispatch Lead

Signature

Date

Russell Evans

Ruch.

6/41/06____

CITY OF AUSTIN CTM/GIS SERVICES ADDRESSING AND LAND INFORMATION 505 BARTON SPRINGS RD SUITE 1070 AUSTIN, TX 78704 OFFICE: 974-3247 FAX: 974-3337

Date: June 9, 2006

Request # NC-06-003

REQUEST FOR COMMENT OF PROPOSED STREET NAME CHANGE

(Please review and return within 8 working days)

Requestor:		Westminster Falcon / Trinity LLP
Reason for R	equest:	Neighborhood enhancement
Existing Stree	et Name:	Charter Oak Lane
Address	Range:	59006325
Proposed Stre	eet Name:	Florencia Lane
Limits of Prop	osed Street	Name Change:
FROM:	Intersection	of Charter Oak Lane with Piñon Vista Drive
TO:		ely 1400 ft north, to where it turns left, and then another 570 ft west ection w/ Perlita Drive
Processing Fe	ee:	\$415
Street Sign Fe	e Estimate:	\$260.00 / sign
COMMENTS: Number of Pro	operty Owne	rs Affected:1
Number of Pro	operty Owne	rs Notified:1

Agency: Emergency Medical Services

□/ I concur with this street name change

□ I do not concur with this street name change

COMMENTS:

EMS Communications Cmdr	Signature	Date
Jasper Brown	- Clim in-	6.21.4

ORDINANCE NO.

AN ORDINANCE TO CHANGE THE NAME OF CHARTER OAK LANE TO FLORENCIA LANE.

BE IT ORDAINED BY THE CITY COUNCIL OF THE CITY OF AUSTIN:

PART 1. The street name Charter Oak Lane is changed to Florencia Lane to enhance the neighborhood as authorized in Section 14-5-4(8) of the City Code.

PART 2. This ordinance takes effect on _____, 2006.

PASSED AND APPROVED

, 2006	§ § Will Wynn Mayor	
APPROVED: David Allan Smith City Attorney	ATTEST:Shirley A. Gen City Clerk	iry