# East Riverside/Oltorf Combined Neighborhood Plan

# Appendix C

# DOCUMENTATION OF ENVIRONMENTAL FEATURES

EIMSDIRECT

PAGE 81

)

\*\*City of Austin

Founded by Congress, Republic of Texas, 1839 Municipal Building, Eighth at Colorado, P.O. Box 1088, Austin, Texas 79767, Telephone 5127499 2000

#### HEMORANDOR

TO: Randall Gaither, Environmental Code Care Seviewer

FROM: Mike Lydey, Methand Biologist

DATE: September 9, 1993

SUBJECT: Wetland Delineation Rest Of Riverside Farms Road

A site recommissions on September 9, 1993 confirmed the presence of a wetland located east of Riverside Farms Road and Townview Cove. This westand is characterized by a spring-fed half acre pond and a saturated area below the pend extending several hundred feet.

The poul and saturated area below seet all three criteria for The point and saturated area and oritical environmental feature, jurisdictional under City of Austin's Land Development Code:

1) Endrology is present and apparently personial at the pond, supplied by a seep discharging on the southeast bank. Aithough all nearby stresm channels were dry on this date [following a drought period], this pend held a small volume of clear, cool water to support a variety of equatic vegetation and fish populations.

The majority of an area extending several hundred feet below the pond's earthen dam was saturated to the surface following a period of extended drought. Soils were plastic and wet enough to form ribbons when pressed between the thumb and forelinger. This area meets the hydrology requirement because it remains saturated to within one foot of the surface for tore than two weeks during the growing season.

- 2) Wetland Vegetation is dominant around and in the ponded area. Bacons sp., Eleochario op. (Spikerush), Ludgrain octovalvia (Water-Primmose), Follycomum hydropiperpides (Smartweed), Salig dicer (Slack Willow), and Bleocharis sp. were all found growing around the pond. Subparsed equatic plants included there sp., Ludworis sp., and Rithquiaris sp. (Sladdorwort). The inturated area below the pond was populated by a lush groundcover of Bleocharis sp., and overstoxy of LUMPHRIA octavelyla (Nater-Priurose). All dominant species mentioned above in both wetland areas are obligate or facultative workend plante.
- 3) Wotland Soils criteria is not at both the pended site and the saturated site. Fonded sites are exampt from the soils tost, and the soll camples taken at the saturated site register a bue, chade, and chroma of 10YR 3/1 according to the Nameell Soil Color Charts. A chroma of I qualifies this soil as bydric.

# East Riverside/Oltorf Combined Neighborhood Plan



July 17, 2006

South River City Citizens (SRCC) Austin, Texas

Subject. Wetland Assessment at 2100 Parker Lane

Dear SRCC

As requested, I am providing you my environmental assessment of an existing pond, located on a tract of land at the southwest comer of Windoak and Parker Lane, Austin, Texas I was invited by the landowner (Michael Hamilton) to assess the pond to determine if it meets the criteria as a critical environmental feature (CEF), per City of Austin Land Development Code. As you will read, the pond is a CEF and may be protected or enhanced during as part of the development permit. I am copying the original email below

From: Lyday, Mike Sent: Tuesday, October 11, 2005 6.05 PM

To: michael@middtyhomes.com Cc: Peacock, Ed; Hiers, Scott

Subject: Parker Lane and Windoak Pond Assessment, Presubmittal

#### Michael,

Thank you for the opportunity to comment on the City of Austin regulatory status of your pond during the early planning stages of a possible development on the above referenced tract. Scott Hiers and I investigated the pond today for the presence of critical environmental features (CEFs), including springs and waitands. Scott concluded that the source of the water feeding the pond may or may not be a spring source, but either way the spring is located more than 150' from your property Ene. 150 is the standard setback for a CEF, therefore, your property would not be subject to any part of a spring CEF setback, even if one were located further up the watershed.

I identified a small fringe welland along the shoreline of the pond, near the dam and outfall structure. Although small, this welland indicates long-term saturation and evidence that the pond is providing a valuable water quality service to welland indicates long-term saturation and evidence that the pond is providing a valuable water quality service to the Harper's Branch watershed (similar to a constructed water quality pond). Any area that is permanently ponded automatically meets two of the Army Corps technical criteria for a welland, welland hydrology and hydrology an the technical walland colons.

If this case comes through the City's development review process, I will recommend a continuous setback of 50' from the normal high water mark of the pend (the outfall's elevation). This is the standard setback given to isolated pends unless additional setback can be added to the stream feeding the pend. In your case, the stream feeding the pend is off

> The Cry of Austra is committed to compliance with the American seth Dischling Act. Remonth modifications and equal array to communications will be provided upon request.

# East Riverside/Oltorf Combined Neighborhood Plan



your property. Since the significant wetland area is so small, some aetback flexibility could be considered; for example an average 50' setback, never to be less than 35'. In general, the natural character, water quality function, and wildlife value of the pond will be preserved best coupled with the best tree and native ground cover protection around the pond, in addition, since the pond is man-made, City rules allow it to be modified into a water quality wet pond or wet detention pond to fulfill City water quality and/or flood control requirements. If this is requested, anhancement of wetlands by creation of wetland benches may be required and freeboard may be necessary to provide adequate storage for flood detention.

If you have any questions, or require additional Information, please feel free to contact me email or call me at 974-2956

Mike Lyday Senior Environmental Scientist Watershed Protection and Development Review Department

SRCC, I hope this letter provides you with the information you needed for your neighborhood planning process. If you have any questions or require additional information, please call me at 974-2956.

Sincerely,

Mike Lyday

Senior Environmental Scientist

Mike Lyday

Watershed Protection and Development Review Department

C: Ed Peacock

Melissa Schardt (COA Neighborhood Planning)

The City of Austin is committed to complicate with the American with Dischibits Act. Recognishing configurations and equal action is communicated with the provided whose request.

# \*\*\*\*DRAFT\* \* \* East Riverside/Oltorf Combined Neighborhood Plan

# Appendix D

# ADDITIONAL INFORMATION ABOUT THE NEIGHBORHOOD PLAN CONTACT TEAM (NPCT)

# **Background**

In May 1997, the City Council adopted the neighborhood planning process, followed by the neighborhood plan amendment process in March of 2003. The neighborhood plan amendment ordinance states that prior to submittal of the neighborhood plan to City Council, a neighborhood plan contact team shall be established.

# What is a Neighborhood Plan Contact Team (NPCT)?

A Neighborhood Planning Contact Team is a group of individuals that upholds the vision and goals of their neighborhood plan and is the steward of the plan's recommendations. The NPCT has been designated as the group that will officially respond to plan amendment requests in addition to having some authority to determine when plan amendment applications may be filed.

# How is the Neighborhood Planning Contact Team structured?

Members of the NPCT can choose how to structure their Team. Two ways NPCTs have been organized in the past are:

## 1) Area-wide Structure

NPCT membership shall be open to anyone who lives, owns property or operates a business within the boundaries of the neighborhood planning area or,

#### 2) District Structure

The neighborhood planning area can be divided into various districts that cover the entire geographic planning area. Within each district, a contact team member can be selected to sit on the Contact Team.

What are the Roles and Responsibilities of a Neighborhood Plan Contact Team? The NPCT will act as a steward of their neighborhood plan by:

Working towards the implementation of the plan's recommendations
 Once the neighborhood plan is adopted by the City Council, the NPCT is responsible for monitoring and prioritizing the plan's

# East Riverside/Oltorf Combined Neighborhood Plan

recommendations and communicating with implementing departments. It will have departmental contact information at its disposal in addition to any details related to specific plan recommendations provided by these contacts during the department review process.

# 2) Taking a position on proposed neighborhood plan amendments The NPCT will be asked to attend periodic meetings organized by neighborhood planning staff to hear about proposed neighborhood plan amendments. The Team is then responsible for submitting a letter to staff prior to the Planning Commission public hearing stating whether they support or do not support the proposed plan amendment.

# 3) Initiating plan amendments

The NPCT has the ability to submit an application to amend a neighborhood plan at any time. The team can also submit an application on behalf of another person who wishes to apply for an amendment out of cycle for a project that would further the goals of the neighborhood plan.

# Neighborhood Planning Contact Team Criteria

The neighborhood plan amendment ordinance states that the NPCT shall include at least one representative from each of the following four groups.

- Property owners
- Non-property owner residents (i.e. renters)
- Business owners
- Neighborhood associations

Once the NPCT is established, bylaws shall be prepared to address operating procedures for the group, including membership, meetings, notice requirements, decision-making and voting procedures, and conflict of interest issues. Bylaws are self-enforced. Bylaws shall be signed by all NPCT members and submitted to neighborhood planning staff to review for consistency with the ordinance.

# Additional Information

The NPCT incurs no liability but makes recommendations to the Planning Commission and the City Council; it does not make legally enforceable decisions. As noted above, a NPCT has certain rights to initiate plan amendment cases; however, there are no liability issues with respect to such an action.

# East Riverside/Oltorf Combined Neighborhood Plan

In the event that the persons involved in the creation of a neighborhood plan are unable, or do not wish, to form a NPCT, the status quo will be maintained (i.e. individuals and neighborhood associations will represent their interests and positions when plan amendment cases arise). The rights granted to a NPCT will not be granted to individual neighborhood associations.

The NPCT is not intended to replace existing neighborhood associations. How this group fits in with the existing neighborhood association structure is up to the individuals within the area.

# East Riverside/Oltorf Combined Neighborhood Plan

# Appendix E

# STRENGTHS, OPPORTUNITIES AND CHALLENGES – SUMMARY OF RESULTS FROM WORKSHOP ONE

# Strengths

Single family neighborhoods

PUD north of Riverside - Summer, Alexis, Whitney

Proximity, location, access - downtown, schools, airport

Proximity but still have a feeling of seclusion in the single family neighborhoods

Woodlands - continued preservation

Golf course

Locally owned businesses

High-tech employers

Transit

**Views** 

Trees throughout neighborhoods

ACC, library

Affordable housing

# Opportunities

Preserve Single-Family neighborhoods

Parks – enhance existing, link together, connect to Town Lake trail, also add pocket parks

Improved standards for multi-family both for design and maintenance Code enforcement

Trails – connecting Town Lake trail (near Riverside); better trail connections throughout area – possibility of creating trails near creeks; hike and bike trails throughout Colorado River Park

Preserve creeks and springs

Riverside Drive as a redevelopment opportunity (gateway to the city) – village style, mixed use, more neighborhood-serving businesses

Streetscape improvements particularly on Oltorf, Riverside, Pleasant Valley – Trees, shrubs, medians

Provide more owner-occupied housing

Vacant properties

More neighborhood-serving businesses – pharmacy, small grocery stores, small bank

# East Riverside/Oltorf Combined Neighborhood Plan

Ben White – improve appearance – gateway to city
Opportunities for new condos along Lakeshore Blvd
Bike lanes along Parker and/or Burton and any other way to connect to the trail
Old movie theatre site on Pleasant Valley

# Challenges

Riverside – visual blight, sea of parking, poor gateway to the city
Signage on Riverside and Oltorf
Poor quality multi-family
Too much multi-family
Corridors are backed up
Burleson as cut-through
Southern part of Parker Lane – row of poorly maintained duplexes
Mission Hill
To increase owner-occupancy
Improve bike and pedestrian infrastructure
Lack of parks
Public safety, crime

# \*\*\*DRAF(\*\*\* East Riverside/Oltorf Combined Neighborhood Plan

# Appendix F

# FINAL SURVEY RESULTS

**Total Survey Replies: 122** 

# What should the Neighborhood Planning Area be named?

The East Riverside/Oltorf Neighborhood Plan	47.5%
The River Park Neighborhood Plan	20 5%
The Riverside/Oltorf Neighborhood Plan	19.7%
The Colorado River Park Neighborhood Plan	6.6%

# What do you think are the most important issues in the combined East Riverside/Oltorf Neighborhood Planning Area?

2	Preserve the natural character of and access to the Town Lake Waterfront.	60.7%
2		
	Encourage pedestrian and bike friendly neighborhoods.	57.4%
3	Improve the appearance of retail corridors and preserve downtown views.	56 6%
4	Preserve and enhance the character of existing residential neighborhoods.	54.1%
5	Identify and protect all critical environmental features.	45.1%
6	Eliminate the gaps in the Town Lake hike and bike trail system.	41.0%
7	Protect creek areas from development	39 3%
8	Create lively, inviting, attractive and safe commercial and office street environments	38.5%
8	Preserve, maintain and enhance existing parks.	38 5%
10	Create opportunities for small neighborhood parks.	36 1%
11	Maintain and improve the appearance of creek areas and the water quality of creeks.	35.2%
12	Eliminate traffic hazards and improve the efficiency of the transportation network	32.0%
13	Improve access to and awareness of existing parks, trails and open space	31 1%
14	Facilitate and promote better code enforcement.	27.9%
15	Support and enhance public transportation.	26 2%
	Preserve the 18-hole Riverside Golf Course as a golf course.	25.4%
16	Promote options for owner-occupied housing.	25.4%
- 1	Minimize the negative effects between different land uses and differing intensity of use.	24.6%
	Encourage urban design tools for single-family neighborhoods that preserve,	23.8%
	complement and enhance existing characteristics.	
	Improve connectivity for non-automobile traffic across major roadways	23.0%
	Make street changes so that vehicular traffic has less impact on local	23.0%
	neighborhoods	
22	Promote multifamily designs that relate well to the surrounding environment, have	22.1%
	a variety of building forms, have a thoughtful parking scheme, provide public open	

\*\*\*DRAFT\*\*\*
East Riverside/Oltorf Combined Neighborhood Plan

	space and include a variety of appropriate landscape options.	T
23	Expand public notification for proposed development/zoning changes.	20.5%
24	Establish a trail system along Country Club Creek.	18.9%
25	Promote the redevelopment of under-utilized properties.	18.0%
26	Promote mixed-use development in appropriate locations	15.6%
27	Ensure communication between the City and the public when implementing future roadway extensions.	14.8%
28	Create convenient and accessible parking areas that do not dominate the environment	12.3%
28	Offer diverse housing types to serve all community needs.	12 3%
30	Offer a balance of land use/zoning opportunities for both commercial and office development.	7.4%

# Rate your level of support for the plan based on how well the items/issues listed above represent your concerns:

Generally Supportive	46.7%
Full Support	26.2%
Generally Unsupportive	10.7%
No Support	0 0%

# How did you participate in the neighborhood planning process?

Survey	61.5%
I was not involved	27.9%
Neighborhood planning meeting(s)	24.6%
Neighborhood Association plan discussions	13.9%
Workshop(s)	13.9%
Correspondence with staff	11 5%

# How did you hear about the upcoming meetings?

Letters	64.8%
E-mail	23.8%
Word of mouth	14 8%
I have never heard about any meetings	11.5%
City websites	49%
Postcards	4.9%
Other	4.9%
Phone calls	4.1%
Door-to-door	0.0%

# East Riverside/Oltorf Combined Neighborhood Plan

# In the East Riverside/Oltorf Neighborhood Planning Area, I am a...

Homeowner	54.9%
Renter	29.5%
Non-resident property owner	98%
Business owner	6.6%
Other	5 7%

# \*\*\*\*DRAFT\*\*\* East Riverside/Oltorf Combined Neighborhood Plan

# Appendix G

# NEIGHBORHOOD HOUSING AND COMMUNITY DEVELOPMENT HOUSING AFFORDABILITY IMPACT STATEMENT (AIS)

# City of Austin

**MEMO** 

P.O. Box 1088, Audin, TX 78767 www.cityofaustin orgliousing

# Neighborhood Housing and Community Development Office

PAUL HILGERS, COMMUNITY DEVELOPMENT OFFICER (512) 974-3108, Fax: (512) 974-3112, paulinlgers@ci.austin.tr.us

Date: July 28, 2006

To: Greg Guernsey, Director

Neighborhood Planning and Zoning Department

From: Paul Hilgers, Director

Neighborhood Housing and Community Development

Subject: Affordability Impact Statement - East Riverside/Oltorf Neighborhood Plan

The Neighborhood Housing and Community Development Office finds that the Planning Commission's recommendations for adoption of the proposed East Riverside/Oltorf Neighborhood Plan could have a positive impact on housing affordability. The Neighborhood Planning Team's recommendations could have a positive impact on many sites in the Community preservation Zone, but create impediments on all but one-site located south of East Riverside Drive.

# Community Preservation and Revitalization Zone

The Planning Commission recommends that the proposed East Riverside/Oltorf Neighborhood Plan include language supporting the housing affordability goals of the Community Preservation and Revitalization (CP&R) zone. A portion of the East Riverside Planning Area north of East Riverside Drive lies within the CP&R Zone created by the City Council on April 28, 2005 (Resolution 20050428-043). The Council established the CP&R Zone and related housing affordability goals for both housing development and mixed-use development to mitigate gentrification pressures in certain neighborhoods located east of IH 35. Specifically, the City Council directed City staff to

## East Riverside/Oltorf Combined Neighborhood Plan

Identify strategies for creating housing for families at or below 65% Median Family Income (MFI) (\$46,200 for a family of four).

Applicants for zoning changes in the CP&R Zone can choose to build exclusively market rate housing or could voluntarily participate in S.M.A.R.T. Housing<sup>TM</sup> and provide some homeownership or rental opportunities for 80% MFI households. None of the applicants with pending zoning requests in the CP&R portion of the Riverside Plan have agreed to participate in S.M.A.R.T. Housing<sup>TM</sup>. The net result is that only market rate housing would be constructed in this area that faces gentrification pressures identified previously identified by the City Council. The Planning Commission's recommendation encourages applicants seeking additional entitlements to consider housing affordability goals within the CP&R Zone. The Planning Team's recommendations identifies specific sites within the CP&R Zone where affordability is encouraged.

# Homeownership

NHCD supports the neighborhood's goal for more homeownership opportunities in the planning area. It is important to note that only one S.M.A.R.T. Housing<sup>TM</sup> zoning application to create additional homeownership opportunities in the East Riverside/Oltorf Planning Area is pending. The applicant reports that some neighborhood stakeholders have told him that they will oppose his zoning change request to create homeownership if he develops under the S.M.A.R.T. Housing<sup>TM</sup> Policy, but will support the same zoning change request if he withdraws his S.M.A.R.T. Housing<sup>TM</sup> application. Other neighborhood stakeholders, in a meeting with NHCD, have expressed support for S.M.A.R.T. Housing<sup>TM</sup> on this property.

# Recommendations:

- NHCD supports the Planning Commission recommendations for rezoning of
  existing multi-family development on commercially zoned lots to the
  appropriate MF or MU zoning category as recommended by Neighborhood
  Planning and Zoning Department staff. This is a policy we have consistently
  supported in other neighborhood plans for the policy reduces the likelihood that
  affordable rental housing stock could be lost if a building suffered severe
  damage.
- 2. NHCD supports the Planning Commission recommendation linking residential development entitlements to the City's housing affordability goals established by the City Council for the Community Preservation and Revitalization Zone Adoption of this recommendation in the East Riverside Plan would mitigate the potential impacts of intensifying gentrification pressures in the Community Preservation and Revitalization Zone. NHCD staff hopes to continue dialogue with CP&R Zone applicants and neighborhood stakeholders prior to City Council action on the proposed neighborhood plan.

## East Riverside/Oltorf Combined Neighborhood Plan

 Given the significant number of rental units in this planning units and the age of this housing stock, there are significant redevelopment or remodeling opportunities to create homeownership and rental housing opportunities for housing that is both safe and affordable.

Given the challenges created by the sloping lots and expansive soils in this planning area, NHCD supports the Planning Commission recommendation that the East Riverside/Oltorf Neighborhood Plan contain language similar to the North Hyde Park Neighborhood Plan where existing multi-family could be replaced by new multi-family of the same height and number of units. The proposed affordability goal would be that 10% of the homeownership or rental units serve households at 65% Median Family Income for fifteen (15) years. This could support the planning team's goal of increasing opportunities for homeownership while not increasing the amount of multi-family housing and the City's goal to expand S.M.A.R.T. Housing<sup>TM</sup> opportunities throughout the city.

The Neighborhood Planning Team's recommendation mirrors the North Hyde Park standards on many sites north of East Riverside Drive, but only one site south of East Riverside Drive.

If the Planning Commission's proposed language were not adopted, the Neighborhood Planning Team's proposal and associated zoning changes would create significant impediments to future S.M.A.R.T. Housing™ development since many of the existing multi-family housing could not be replaced except with market-rate housing

In summary, the Planning Commission has recommended several of the elements of the East Riverside/Oltorf Neighborhood Plan that could have a positive impact on housing affordability. The Neighborhood Planning Team's recommendations would provide fewer opportunities for S.M.A.R.T. Housing<sup>TM</sup> redevelopment than the Planning Commission's recommendations, and these opportunities would generally be limited in the portion of the planning area located south of East Riverside Drive

Please contact Gina Copic at (512) 974-3180 if you need additional information.

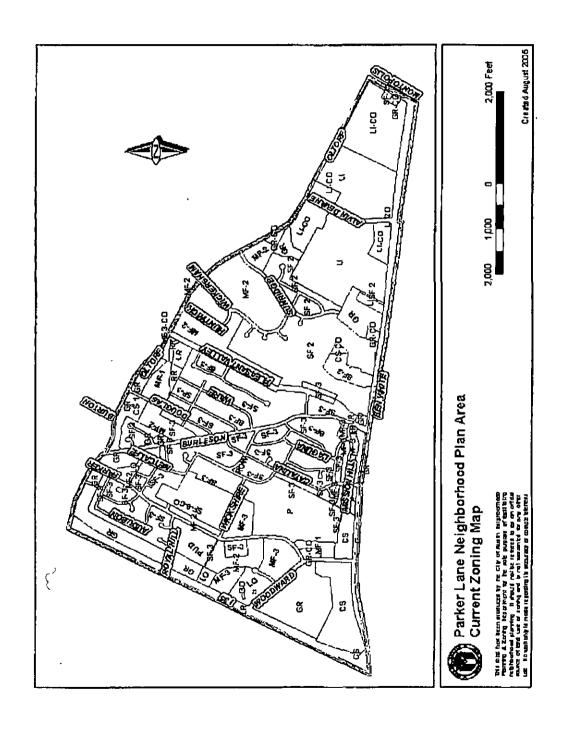
Paul Hilgers, Community Development Officer
Neighborhood Housing and Community Development

cc: Gina Copic, NHCD Greg Guernsey, NPZD Adam Smith, NPZD

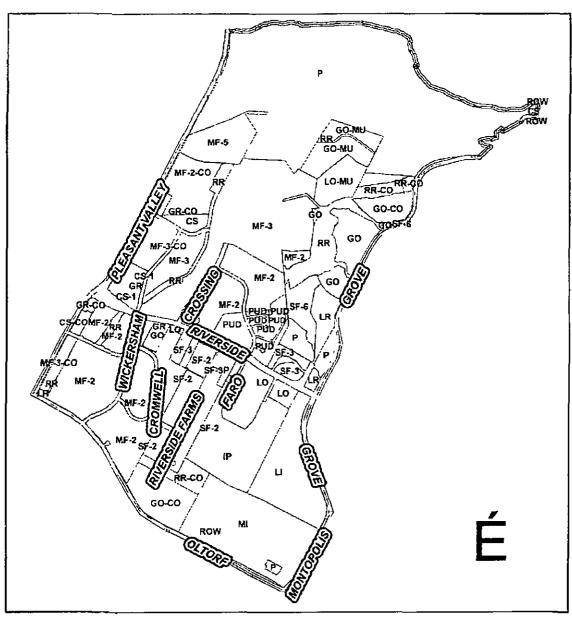
# \* \* \*DRAFT\* \* \* East Riverside/Oltorf Combined Neighborhood Plan

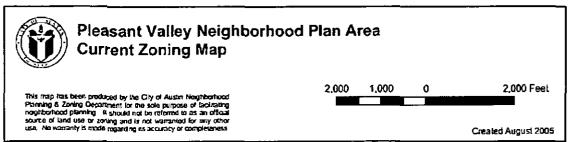
# Appendix H

# **CURRENT ZONING MAPS**

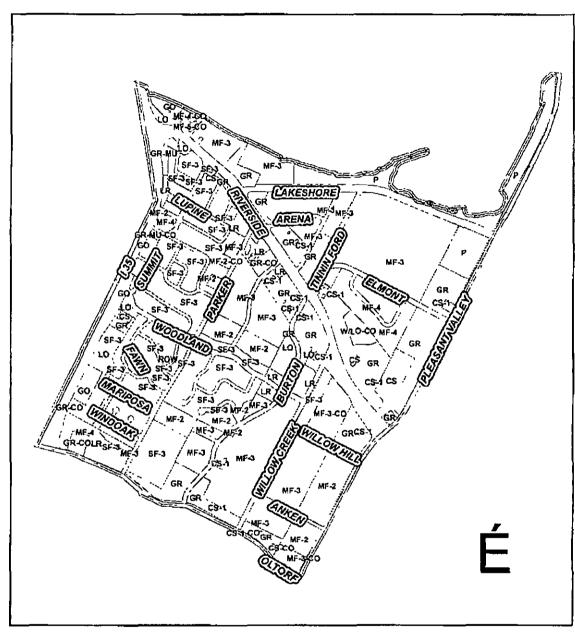


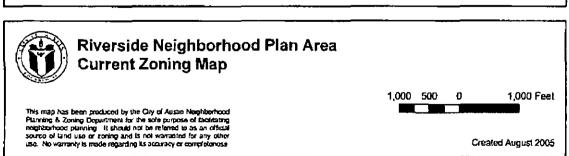
\* \* \*DRAFT\* \* \*
East Riverside/Oltorf Combined Neighborhood Plan





\*\*\*\*DRAFT\*\*\*
East Riverside/Oltorf Combined Neighborhood Plan





# East Riverside/Oltorf Combined Neighborhood Plan

# Appendix I

#### EAST RIVERSIDE/OLTORF INTEREST LIST

James Adcock Margot Carpenter Paul Eighmey Neish Carroll Jennifer & Jonathan Ellis Ron Aitken Sam Ellison Susan Alexander Marge Carson Michele Rogerson Allen T Carvajal Paul Enk Bill Fagelson Susana Almanza Bill Cassis **Bob Falstad** Christopher Cavello Barbara Alpi Nına Alvarez Kevin Chamness Alex Favata Delma Alvarez Rick Chapa Ben Ferrell Tony Flanagan Mohsen Anami Benny Chen Cynthia Anderson Danette Chimenti Henry Flores Robert Flores Lilian Arrington Tony Ciccone Lorraine Atherton Dawn Cizmar Marsh Floyd Steve Clark Mike Ford Thomas Athey Teddie Cline William Forest June & Henry Ault Christine Stephens Kathy Avalos Charlotte Clopton Christie Cochren Barb Fox Barbara Aybar Connie Colten Terry Franz W. Gaines Bagby Brad Baker Woodland II Condos Dan Fredine Steve Frost Peter Barlin W.T. Connelly Patricia Gabella Steve Barney Paul Cook Margaret Garcia Mike Barrero Nancy Costa David Bean Art Coy Alicia Garza Maryam Gharbi Annick Beaudet James Crockett Erik Beguin Cecilia Crossley Mike Gharbi H.C. Bell Karen Gibson Ed Cullen Jim Bennett S Davidson Henry Gilmore Peter Glass Rodney Bennett Peggy & Eddie Dean Lucia Godoy Lionel and Venus Bess Eunice Diaz Donilyn Bishop Gricelda Diaz Monty Goff Gayle Goff Molly Blevins Karin Dicks Carol Bosselman Julia and Charles W Jr Diggs Greta Goldberg **Tames Gomez** Carl Braun Lorilee Dodson Norma Gomez Vaughn Brock John Donisi Antonio & Syndie Gonzales Cathy Brown Joyce Donnelly Tim W. Dore, Esq. Mattie Gonzalez Sheila Brutoco Young Cecil & Margaret Goodwin Josh Bushner Irene Drury **David Butschy** Joe Duncan John Graham Tyra Duncan-Hall Philip Gramberg Janie Bynum Carlos Caello Mike Dunn Shannon Greenan Iohn Greenman Tino Calderon Steve Durhman Robert Edwards Bill Greif Bradley and Irene Carpenter Pat Grigadean Alison Carpenter Mary Eichner

# East Riverside/Oltorf Combined Neighborhood Plan

# EAST RIVERSIDE/OLTORF INTEREST CONTINUED

Chris Grigassy Wayne Gronquist Sophie Gronquist Luis Guevara Gordon Gunn Thomas Gunther Connie Hagar

R. Stephen Harnsberger

Susan Harris Margaret Harrison Alison Hart Roland C. Hayes Jason Hercules Tina Hergotz Curt & Carol Hirsh Kathleen & Toni House

leff Howard Keith Husbands Diane Huska M. Angela Ingram Keith Jackson Bill lackson William Jackson Steven Jackson Garrett Jamison David liles Allen Johnson Brad Joiner

lud lones John M. Joseph Sr. Kimberley Juarez Jay Kaplan Kris Kasper Bryan Kastleman

Kristopher M. Kelley Linda Paulson

Richard Pruitt

ttricia Matthews Jan Perals Eric Peterson etcher Mattox Mac Pike Gordon Placette ercy & Dean Maynord Leon Poteet avid McClinton Alex Power

ly McDermett Don Powers nad McDonald Judy Price McFeeley Shawn Price iannon McGee

an Mather

ike May

Frank Ladd Robert Laguna Linda Land Lesley Landrt Amy Langenkamp Len Layne

> Gil Leal **Judith Lehman** James Lindsay

John Lacaria

Daniel Llanes Jan Long

Amelia Lopez-Phelps

Sam Luian Bennett M.H. Paul Mac Namara Victor Madera David Mahn Tim Mahoney Mark Major Terri Major Chris Maldonado Hope Malkan Stephanie Mankins Karen Marks

Floyd Marsh Eric Marsh Ken Marshall Misty Martin Sergio Martin Retta Martin Cruz Martinez Jon & Rita Mason Marie Masters

Elisa Marrone

James Ryan Pamela McGooby Patrice McGraw Margaret McInroe Scott McIntosh Joe McIntyre Maynard McMahon Charles Medlock Arlene Metcalfe

Pam and John Mitchell

Ioshua Mitchell Rafik Momin Phil Moncada

Al Montova Michael Moran Luis Moreno Christine Morgan Patrick Morgan Tom Mulauex Bill Mullane Peter Murray Harold B. Myers Laura Najera Perry Nite Paul Nolte Shirley Norwood David Oelrich

Shannon Oelrich Steve Ogle Artoush Ohanian Robert Olney MJ Osgood Jeff Pace Tim Packard Sung Park

Jane Kellogg Randy Kemper

Patricia Paloma Kennedy

Gregg Kestranek Ragheb Khazem Haidar Khazen Mike Killebrew B.C. Kim

Bryan King Fred Krebs Steven Kreytak

# East Riverside/Oltorf Combined Neighborhood Plan

# EAST RIVERSIDE/OLTORF INTEREST LIST COTINUED

Cherry Rains Patrick Ramirez Dick Rathgeber Lee Reznicek Sandy Rice Michael Ritchie Paul Robbins Bruce Rodenborn Eddie Rodriguez Randall Roessler Lisa Rogers Jim Rose Gayle Rosenthal Corinne Borde Marilil Rychlik Max Rychlik William Sanson Nimmi Sarda Daniel Sartellana Diana Saunders Iim Schaffrath Eric Schiedler John Schuler Mickey Scott Denise Seal **Teff Sewell** 

Stuart Shapiro

Sara Sharkey

Margaret Shaw

Patrick Shelton

Alan Sherman

Gay Shrader

Carolyn Sharkey

Brenda Shunn Lor Siegel Jan Six David Smith Bryan Smith Robin Smith Phillip South Dwayne Stewart Don Stewart Leigh Stillson Mark Stone Kenneth Strahan John Stratton Jason Stuart Jesse Sublett Lyn Sullivan Gay & Mike Sullivan Larry Sunderland Jane Sward Henry Tang Abigail Tapia Jackie Taylor Jeff Taylor Jim Temple Phyllis Tennie Andy Tewell Pam Thompson Michele Thorley Ron Thrower **Garrett Timmins** Mark Tirpak Rick Torres

Margaret & Peg Treadwell

Mary Trimble Hali Ummel Mike Valescu Barbara Emily Van Niel Ronald Vasey J. Luis Vasquez Charles Vernon Ed Wade Tom Wakely Patricia Wallace Linda Watkins Doc Watson Greg Watson Azam Waugh Stan Weber Traci Wernli Sage White Rick Whitley Kyle Wilkie Marilyn Willhoite Phil Williams Larry Willoughby Marcella Wilson Patricia Wilson Lochen &Steve Wood Lori & Steven Wood David & Dena Woolsey Peter and Pearl Wu Malcolm Yeatts lanice Zett Kyle Zumberge

Tim Trentham

# East Riverside/Oltorf Combined Neighborhood Plan

# Appendix J

## **GLOSSARY OF TERMS**

Base District: A zoning district that establishes regulations governing land use and site development in a specific geographic area. Regulations may include:

- A minimum lot size
- A minimum lot width
- Maximum impervious coverage
- Maximum height allowances
- Required setbacks

Buffer or Buffer Strip: Landscaped areas, open spaces, fences, walls, berms, or any combination of these, used to physically separate or screen one land use or piece of property from another Buffers are often used to block light or noise.

Built Environment: The urban environment consisting of buildings, roads, fixtures, parks, and all other improvements that form the physical <u>character</u> of a city.

Capital Improvement Program (CIP): A community's plan for matching the cost of large-scale improvements—such as fixing roads, water and sewer mains—to anticipated revenues, such as taxes and bonds.

Character: The image and perception of a community as defined by its built environment, landscaping, natural features and open space, types and style of housing, and number and size of roads and sidewalks.

Combining District: A zoning designation, similar to a zoning overlay, that is used to apply additional regulations and restrictions in combination with existing zoning regulations for a geographic area such as a neighborhood. It is adopted by an ordinance passed by the City Council. Combining and overlay districts are designed to achieve special goals such as downtown design, economic redevelopment, and parkland protection. See <a href="Meighborhood Plan Combining District">Neighborhood Plan Combining District</a>

Compatibility Standards: Development regulations established to minimize the effects of commercial, industrial, or intense residential development on nearby residential property. These standards usually include:

- Regulation of building height
- Minimum and maximum building setbacks
- Buffers

## East Riverside/Oltorf Combined Neighborhood Plan

- Building design
- Controls to limit the impact of lighting on adjacent properties

Conditional Overlay: A zoning tool that modifies land use and development regulations to address specific circumstances presented by a particular geographic area or site. It usually imposes further requirements in addition to those required by the <u>base district</u>. A conditional overlay is a restrictive tool in that it can prohibit, or make conditional, specific uses, but it cannot add uses

A conditional overlay may be combined with any base zoning district to:

- · Promote compatibility between competing or potentially incompatible uses
- Ease the transition from one base district to another
- Address special concerns with specific land uses
- Guide development in unique circumstances

# A conditional overlay may:

- Prohibit permitted, conditional, and accessory uses otherwise allowed in a base district
- Make a permitted use a conditional one
- · Decrease the density that may be constructed
- Decrease building heights
- Increase minimum setback requirements
- Decrease the maximum impervious cover
- Restrict access to adjacent roads and require specific design features to minimize the
  effects of traffic

Density: The number of dwelling units (houses, apartments, townhouses, duplexes, etc.), or buildings per unit of land. In Neighborhood Planning, this is often expressed as dwelling units per acre or du/ac.

Downzone: To change the land use of a tract or parcel of land from a greater to less intense usage. An example would be a change in zoning from Light Industrial (LI) to Commercial Services (CS) or Mixed Use (MU). See <u>Zoning</u> for a more complete description of different zoning districts.

Façade: The exterior walls of a building that can be seen by the public.

Flood Zone—100 year: The land along a creek, dry wash, river, lake, seaside, swamp, bay, estuary, or in a low lying area or depression that has a one in one hundred chance of flooding every year.

# East Riverside/Oltorf Combined Neighborhood Plan

Floor Area Ratio (FAR): The total floor area of all buildings or structures on a lot divided by the total area of the lot. FAR is a measure often used to determine the intensity of land use for a zoning district.

FAR= <u>Total Building Floor Area</u>
Total Lot Area

FAR of 0.2= 2000 SF (building size) 10.000 SF lot size

Future Land Use Map (FLUM): The graphical representation of recommendations for future growth patterns in an area. It depicts where different types of development should occur (e.g. parks, schools, houses, offices) by color.

Impervious Cover: Anything that stops rainwater from soaking into the ground, including roads, sidewalks, driveways, parking lots, swimming pools, and buildings

Infill Development: A type of development occurring in established areas of the city. Infill can occur on long-time vacant lots or on pieces of land with dilapidated buildings, or can involve changing the land use of a property from a less to a more intensive one—i.e. from a parking lot to an office building.

Land Development Code (LDC): Rules, regulations, and ordinances that govern how and where certain types of development may occur.

Land Use: The manner in which a parcel of land is used or occupied.

Mixed Use (MU): A type of development that combines residential, commercial, and/or office uses, within a commercial or office zoning district, into one development or building. For example, a mixed-use building could have several floors. On the bottom floor, the space could be dedicated to retail or offices. The remaining two or three floors could be for apartments or condominiums. A Mixed Use Combining District allows residential, commercial, retail, and office uses to be combined in a single development.

Under the Smart Growth Infill Ordinance passed in the Spring of 2000, two types of Mixed Use development are now possible in those neighborhoods with adopted neighborhood plans that include these uses as part of their plans:

- Neighborhood Urban Center allows a variety of residential types (condos, apartments, townhouses) and commercial, office, and retail uses clustered together in a development of less than forty acres
- A Neighborhood Mixed Use Building allows residential uses above ground floor commercial uses.

# East Riverside/Oltorf Combined Neighborhood Plan

Multifamily: A building that is designed to house more than one family. Examples would be a four-plex, condominiums, or apartment building

Neighborhood Plan Combining District: This is a combining district that includes the zoning recommendations in an adopted neighborhood plan. See <u>Combining District</u>.

Neighborhood Design Guidelines: Guidelines developed during the neighborhood planning process that serve as recommendations as to how future residential, commercial, and industrial development should be constructed to be more compatible and better blend into an existing neighborhood.

Neighborhood Planning: A two-phase process by which members of the community develop plans to manage future development in their neighborhoods. The first phase of the process involves establishing goals and objectives and the actions required to address neighborhood issues

The second phase implements the land use and zoning changes recommended in the neighborhood plan in the form of a Neighborhood Plan Combining District.

Nonconforming Use: The use of any land, building or structure that does not conform with current zoning regulations, but was lawful or not required to comply with zoning regulations at the time a zoning district was established. They may be permitted to continue or be given time to come into compliance with the existing zoning ordinance. In addition, specific code requirements address the ability to make major substantial changes to structures designated as nonconforming uses. This is also known as a *Grandfathered Use*.

**Open Space:** An area set aside or reserved for public or private use with very few improvements. Types of open space include.

- Golf Courses
- Agrıcultural Land
- Parks
- Greenbelts
- Nature Preserves

In many cases, land designated as open space lies within the 100-year flood zone, has sensitive environmental features such as wetlands or aquifer recharge features such as caves and fault lines, or has unstable slopes.

Overlay: A set of zoning requirements that is applied to an area that may place further development restrictions on a zoning district. Development in an overlay district must conform to the base district as well as the overlay zoning requirements

## East Riverside/Oltorf Combined Neighborhood Plan

Pedestrian-Scaled: Development designed so a person can comfortably walk from one location to another, encourages strolling, window-shopping, and other pedestrian activities, provides a mix of commercial and civic uses (offices, a mix of different retail types, libraries and other government and social service outlets), and provides visually interesting and useful details such as:

- Public clocks
- Benches
- Public art such as murals and sculptures
- Shade structures such as canopies and covered walkways
- Decorative water fountains
- Drinking fountains
- Textured pavement such as bricks or cobblestones
- Shade trees
- Interesting light poles
- Trash bins
- Transit system maps
- Covered transit stops
- Street-level retail with storefront windows.

Planning: The process of setting development goals and policy, gathering and evaluating information, and developing alternatives for future actions based on the evaluation of the information.

Redevelopment: The conversion of a building or project from an old use to a new one. Examples are the conversions of old warehouses to bars or coffee shops or converting an old industrial complex into a shopping center like the Quarry Market in San Antonio. It is also known as Adaptive Reuse.

Rezone: To change the zoning classification of particular lots or parcels of land.

Setbacks: The minimum distance between the building and any lot line.

Small Lot Amnesty: The ability of a property owner to request a building permit without submitting a subdivision application to construct a single family home that will have sixty-five percent impervious cover on a 2,500 square foot lot. Small lot amnesty is applied when the lot in question is neither a legal nor a grandfathered lot and does not meet the current minimum standards of the base zoning district where it is located. Small lot amnesty is limited to areas with adopted neighborhood plans where it is permitted by the plan.

**Streetscape**: The space between the buildings on either side of a street that defines its <u>character</u>. The elements of a streetscape include:

## East Riverside/Oltorf Combined Neighborhood Plan

- Building Frontage/Facade
- Landscaping (trees, yards, bushes, plantings, etc.)
- Sidewalks
- Street Paving
- Street Furniture (benches, kiosks, trash receptacles, fountains, etc)
- Signs
- Awnings
- Street Lighting

Urban Home: A substandard or nonconforming lot of 3,500 sq. ft or larger. An urban home is required for a substandard corner lot. It is permitted only in areas with adopted neighborhood plans that specifically permit them. To build a house on a lot this size outside of an adopted neighborhood plan area requires a variance.

Watershed: A relatively large area of land that drains water into a river, creek or into an aquifer (an underground reservoir or lake). In Central Texas, water draining into an aquifer usually flows into recharge features such as caves or fractures in the ground.

Zoning: The method used by cities to promote the compatibility of land uses by dividing tracts of land within the city into different districts or zones. Zoning ensures that a factory is not located in the middle of a residential neighborhood or that a bar is not located next to an elementary school.

# \*\*\*DRAFT\*\*\* East Riverside/Oltorf Combined Neighborhood Plan

# Appendix K

# PLAN ADOPTION ORDINANCE