* * *DRAF [* * * Fast Riverside/Oltorf Combined Neighborhood Plan

Appendices

N

Appendix A

RECOMMENDATIONS NOT SUPPORTED BY RESPONSIBLE CITY OF AUSTIN DEPARTMENTS

After the department review process, the following recommendations were not recommended to be implemented by the responsible department (department comments follow each recommendation)

LAND USE ITEMS

Recommendation

Make legal notices for variance, zoning and building permit applications available on the City website by neighborhood planning area

Departmental Comments (WPDR)

Changes to notification requirements should not be made until AMANDA (a unified database that most city departments will use interactively to perform various required activities related to case documentation, notification and review) is deployed Building permit applications do not require a legal notice, however, submittal information is currently accessible through the current City website

Recommendation

Create and maintain an inventory of private and public restrictive covenants (WPDR)

It would require a major staff effort including extensive research of County deed records, and would require additional staff to conduct this research and maintain the inventory Maintenance of the inventory would be difficult because new documents are recorded daily. The City does not enforce private restrictive covenants, and as such, the staff would have limited use of the inventory.

TRANSPORTATION ITEMS

Recommendation

Conduct a study to determine if a crossing guard can be placed at Burleson Road and Ware Road

* * *DRAŀ I * * *

East Riverside/Oltoif Combined Neighborhood Plan

Departmental Comments (PW)

We will keep this location for future pedestrian counts The current pedestrian count is 2 children, which does not warrant a crossing guard

Recommendation

Amend City Code to state that any new development or redevelopment shall have a landscaped buffer between the sidewalk and the road to provide for safety

Departmental Comments (PW)

There are too many variables to consider when deciding on a sidewalk location Utilities, terrain, compliance with Federal and State design standards, and other site specific conditions often decide the sidewalk layout Requiring a specific buffer width would place further restrictions on the design of sidewalks

Departmental Comments (WPDR)

This item is not necessary. The standard location for a sidewalk is 2 feet from the property line, which leaves an unpaved buffer area of 2 to 4 feet between the curb and the sidewalk, depending on the type of road and the width of the sidewalk. Sidewalks are allowed adjacent to the curb only in unusual circumstances such as the need to avoid trees. The buffer area is normally planted with grass, but it can be landscaped. However, landscaping requires the owner to enter into a license agreement with the City to place irrigation facilities within the right-of-way. Landscaping should not be required but is already allowed at the owner's option.

Recommendation

Conduct a traffic study at Summit Drive and Woodland Avenue and make improvements to the intersection so that turning off of Summit onto Woodland Avenue is less dangerous because of poor visibility due to slope (PW)

Departmental Comments (PW)

There have been no reported collisions at this intersection since October 2001 Visibility between westbound traffic on Woodland Avenue and southbound traffic on Summit Drive at Woodland Avenue is at least 320 feet, 200 feet is adequate for stopping sight distance

Alternative action An "intersection ahead" symbol warning sign will be installed on Woodland Avenue in advance of Summit Drive

* * *DRAF I * * * East Riverside/Oltorf Combined Neighborhood Plan

Recommendation

Conduct a traffic calming study along Buileson Road between Oltorf Street and Ben White Blvd and apply an appropriate traffic mitigation strategy to reduce speeding vehicles (the form of traffic calming used in the Shoal Creek Project is preferred by neighborhood stakeholders) (PW)

Departmental Comments (PW)

Burleson Road is classified as an arterial roadway contained in the AMATP Plan The traffic calming program was established to reduce speeding on local residential streets with low traffic levels on which the impediment to mobility caused by traffic calming devices would not be an issue

Recommendation

Investigate the feasibility of closing Burleson Road at Ben White Blvd to increase safety and reduce disruptions to the single-family neighborhoods along Burleson Road (PW)

Departmental Comments (PW)

Burleson Road is classified as an arterial roadway contained in the AMATP Plan We cannot terminate its connection to a freeway. If in future the roadway is removed from the AMATP, this issue can be reconsidered

Recommendation

Install appropriate signage going eastbound on Woodland Avenue to warn drivers of the upcoming 4-way stop at Parker Lane and Woodland Avenue (PW)

Departmental Comments (PW)

Currently, in addition to stop signs on all approaches, there is an advance warning of the stop ahead for eastbound drivers at Slyvan Drive and overhead flashing red lights are visible to eastbound traffic at least 540 feet in advance of the stop signs. There has been only one reported collision at this intersection since October 2001, in which a southbound vehicle struck a westbound vehicle.

Recommendation

Install a landscaped parkway belt between the cast and west bound lanes of Riverside Drive to minimize the visual impact of the roadway (PW)

* * *DRAFT* * * East Riverside/Oltorf Combined Neighborhood Plan

Departmental Comments (PW)

It appears that the neighborhood envisions a wide division between opposing lanes for aesthetic reasons. It would be necessary to purchase right-of-way to accomplish this. This would negatively impact adjacent businesses, and since we must demonstrate a public purpose to acquire right-of-way under threat of condemnation, we might not be able to demonstrate this for a purely aesthetic project. Existing lanes would require reconstruction. Depending on exactly what the neighborhood envisions, the cost would likely be tens to millions of dollars, which would be very hard to justify. Since this is an aesthetic, rather than a capacity or maintenance project, perhaps it should be considered by the Parks and Recreation. Department, which would have to assume responsibility for maintenance of any landscaping that it added.

Recommendation

Restrict truck traffic from accessing Lakeshore Blvd between Riverside Drive and Pleasant Valley Road (PW)

Departmental Comments (PW)

Lakeshore Blvd is classified as an arterial roadway Roadways classified as arterial are intended to serve as the major transportation network to provide for large volumes of traffic, including trucks Truck prohibitions are installed only on non-arterial roadways if a specific problem with truck traffic can be identified and observed If the neighborhood can provide details regarding what the perceived problem is and when it can be observed, we will investigate and might find another solution

Recommendation

Provide a safe trail crossing across Wickshire Lane from Linder Elementary School to Mabel Davis Park (PW)

Departmental Comments (PW)

Mabel Davis Park is surrounded by a tall chain link fence with "Authorized Personnel Only" signs and has no trail or sidewalk opposite the school. There is currently a marked crosswalk across Wickshire Lane at Metcalfe Road that is the safest and most convenient location at which pedestrians can cross from the school to the park.

East Riverside/Oltorf Combined Neighborhood Plan

Recommendation

Reinstall "No Truck" signs along Burleson Road between Oltorf Street and Ben White Blvd (which were removed during I-35/Ben White construction) (PW)

Departmental Comments (PW)

Burleson Road is classified as an arterial roadway Roadways classified as arterial are intended to serve as the major transportation network to provide for large volumes of traffic, including trucks Truck prohibitions are installed only on non-arterial roadways if a specific problem with truck traffic can be identified and observed If the neighborhood can provide details regarding what the perceived problem is and when it can be observed, we will investigate and might find another solution

Recommendation

<

Improve the striping of the existing bike lane along Burleson Road between Oltorf Street and Ben White Blvd and/or investigate installing curbs or other forms of permanent separation between the bike lane and the automobile travel lane to improve safety (PW)

Departmental Comments (PW)

The bike lane on Buileson Road between Oltorf Street and Ben White Blvd has very few impediments There is no parking 24/7 and the sight lines are long and unobstructed The only maintenance that will be required in future years is the re-striping A cost for this regularly scheduled maintenance need not be considered here

Barriers between bike lanes and traffic lanes are used when contra-flow conditions exist (e.g. southbound bike facing northbound cars) This is not a condition on Burleson Road

PARKS, OPEN SPACE AND THE NATURAL ENVIRONMENT ITEMS

Recommendation

Provide the following public amenities at Mabel Davis Park Amphitheater and stage and a fishing dock

Departmental Comments (PARD)

This item (stage and amphitheater) requires funding through a Capital Improvement Project bond, it is not recommended due to restrictions on use of

* * *DRAF F* * * East Riverside/Oltorf Combined Neighborhood Plan

remediation cap This item (fishing dock) requires funding through a Capital Improvement Project bond, the Department recommends that this item not be implemented in an effort to maintain local, informal fishing

Recommendation

Encourage PARD to purchase the undeveloped lot at 1701 Windoak Drive for future neighborhood open space

Departmental Comments (PARD)

PARD understands that the lot is not for sale separate from the rest of the property. The asking price in March '05 was reported to PARD to be \$675,000 for approx 3.5 acres & 5000 square feet of house. The property is best suited for continued residential use.

Recommendation

Revise the Scenic Roadway Ordinance so that issues such as landscaping, roadway size and design, etc are addressed

Departmental Comments (NPZD)

- The Scenic Roadway Ordinance currently only regulates signage Council recently approved a commercial design policy document, now being converted to ordinance language that recommends removing the Scenic Roadway designation, and instead tying sign regulations to the five design roadway types (Transit, Urban, Local, Hill Country and Highway)
- Landscaping should be regulated through the landscaping ordinance applicable to the Riverside Roadway type, which is at this time considered a Transit Roadway
- The Council-approved Austin Area Metropolitan Plan (AMATP) regulates roadway size and design for Riverside

Recommendation

Add a gateway sign at some point along Riverside Drive to welcome visitors to Austin

Departmental Comments (NPZD)

Urban Design staff may be available to assist in developing the site and design criteria for a gateway element such as a sign Funding source for design, construction and maintenance would need to be identified

* * *DRAF I * * * East Riverside/Oltorf Combined Neighborhood Plan

Recommendation

Request that the city acquire the single-family lots in the floodplain at approximately 2407-2408 Princeton Drive and 2413 Douglas Street (there are approximately 20 undeveloped lots) so that the area is protected from .development and maintained as open space

Departmental Comments (WPDR)

Currently the voluntary floodplain home buy-out program is funded for structures which are subject to high hazard of creek flooding. Due to the limitation of funding, the program is offered on a priority order based on the severity of flooding. There are several hundreds of houses that are on the list targeted for future home buyout. As there are no houses on the subject lots, there is no justification of funding for WPDR to purchase these lots. Please contact PARD to see if there is interest to purchase these lots for a park or greenbelt (there is currently a recommendation in the plan to work with property owners and PARD to see about acquiring these properties in order to create a trail system along Country Club Creek)

Recommendation

Encourage PARD to purchase the property at 1605 Old Riverside Drive as a neighborhood open space/pocket park (Neighborhood, PARD)

Departmental Comments (PARD)

The lot belongs to the adjacent lot with a house, which appears to be for sale as one piece. The lot is sloping, too small and too intimately related to the adjacent house for public use. The lot is best used for residential purposes.

Recommendation

Request formal approval from PARD to allow for the construction of Country Club Creek Trail

Departmental Comments (PARD)

The request is premature and out of sequence, refer to Recommendation 103 in the plan regarding the construction of the CCC trail PARD questions whether the Alliance could actually apply for and receive public grant funds

Recommendation

Establish and maintain green islands in public rights-of-way for the beautification of corridors

* * *DRAI-1* * * East Riverside/Oltorf Combined Neighborhood Plan

Departmental Comments (PW)

We have raised medians, which are typically vegetated, specified on new divided arterials We support raised medians only where they are specified in the roadway plan because of the added vehicular capacity that we might obtain with left turn bays that would be included with the median We would not reconstruct a roadway simply to add a median, unless it were called for in the roadway plan and the left turn lanes we could provide with the median greatly enhanced capacity on a congested roadway We have no recommendation in relation to providing green islands for beautification. We oppose use of limited roadway funding to add medians purely for beautification, but would be neutral on medians funded from other sources, provided all applicable roadway design standards are met * * *DRAF1* * * East Riverside/Oltorf Combined Neighborhood Plan

Appendix B

INITIAL SURVEY RESULTS

Total survey replies 250

16,448 surveys sent out (18,276 – 10% for returns and duplicates) Survey response rate ~ 2%

Of the surveys returned that responded to each question

In which neighborhood planning area do you live, own property, work, or operate a business?

Parker Lane	101	41%
Pleasant Valley	50	20%
Riverside + 1	97	39%

What things do you like most about your neighborhood? (Top 10 responses)

1 Central Location	6 Single family homes
2 Easy access to downtown	7 Quiet
3 Affordability	8 Natural areas, green space
4 Character	9 Views
5 Trees	10 Low traffic

What are the most important issues in the neighborhood? (Top 10 responses)

1 Managing new development	6 Preserving the natural environment		
2 Crime – Safety/Security	7 Quality of the neighborhood, cleanliness		
3 Maintaining single family dwellings	8 Revitalization of Riverside, improving current and bring in new businesses		
4 Maintenance and improvements of infrastructure – ioads, need more sidewalks	9 Iraffic		
5 Need park improvements '	10 Code Enforcement		

Are there adequate shops and stores to serve your neighborhood? (*Paper Survey Only*)

Yes 83% No 17%

Are there adequate professional offices to serve your neighborhood? (*Paper Survey Only*)

Yes	69%	No	- 31%

* * *DRAFT* * * East Riverside/Oltorf Combined Neighborhood Plan

New local/neighborhood stores would be acceptable in the following parts of the neighborhood?

Location	- `Count 🗄
Along major roads	102
Along major roads, Along some local streets	26
Along major roads, Anywhere, Along some local streets	2
Along some local streets	21
Anywhere	14
Anywhere, Along some local streets	1

Mixed-use development would be acceptable in the following parts of the neighborhood?

Location - 2 - 11 11 1 1 1 1 1 1 1 1 1 1 1 1 1 1	🗳 Count 🖉
Along major roads	71
Along major roads, Along some local streets	23
Along major roads, Anywhere, Along some local streets	1
Along some local streets	25
Along some local streets, Nowhere	1
Anywhere	28
Nowhere	69

New apartments, townhouses, and/or condominiums would be acceptable in the following parts of the neighborhood?

Location	Count
Along major roads	34
Along major roads, Along some local streets	14
Along major roads, Anywhere, Along some local streets	1
Along major roads, Nowhere	1
Along some local streets	24
Along some local streets, Nowhere	1
Anywhere	36
Anywhere, Along some local streets	1
Nowhere	105

New employment centers (e g office complexes, industrial parks) would be acceptable in the following parts of the neighborhood?

Location () , is the share of the state	⁵ _Count 5
Along major roads	63
Along major roads, Along some local streets	13
Along major roads, Anywhere, Along some local streets	1
Along some local streets	18
Anywhere	11
Nowhere	114

East Riverside/Oltorf Combined Neighborhood Plan

Acceptable locations for businesses in the neighborhood?

	, [,] ⁷ Count
Along major roads	113
Along major roads, Along some local streets	21
Along major roads, Anywhere	1
Along major roads, Anywhere, Along some local streets	2
Along major roads, Nowhere	1
Along some local streets	12
Anywhere	13
Anywhere, Along some local streets	1
Nowhere	60

Do you support lowering the lot size required for single-family homeowners to build one small apartment (e g garage apartment) that is not attached to the main house?

Parker Lane			Pleasan	t Válley 👬 .	Riverside 1	
Agree	27	28%	16	34%	31	34%
Disagree	51	53%	23	49%	38	42%
Neutral	19	20%	8	17%	21	23%

Do you support lowering the lot size for new single-family homes in your neighborhood?

	-Parke	r Lane 🕂 🔭	- 🖓 👘 Pleāsan	t∳Valley <u>≓</u> ≩	C Rive	rside : : : :
Ăgree	27	30%	17	36%	26	30%
Disagree	51	53%	22	47%	40	47%
Neutral	16	17%	8	17%	20	23%

Could you support the corner store infill option in your neighborhood?

	Parke	r Lane 🚽 🛓	- F Pleasan	ťŧValley, *	Rivé	rside
Agree	34	51%	25	56%	36	57%
Disagree	20	30%	11	24%	19	30%
Neutral	13	19%	9	20%	8	13%

Are there any important historic buildings or places that deserve special recognition and preservation?

Mabel Davis Park	Country Club Creek Greenbelt
Mansion across the street from Parker	Riverside Golf Course
Lane United Methodist Church	
1603 & 1605 Taylor Games Street	Old East Riverside Dr
Town Lake hike & bike trail	Longhorn Dam

* * *DRAF I * * *

East Riverside/Oltorf Combined Neighborhood Plan

Which streets in the neighborhood need sidewalks the most? (Top 8 responses)

1 Oltorf	5 Sunridge
2 Parker Lane	6 Riverside Dr
3 Pleasant Valley	7 Summit
3 Woodland	7 Wickersham

Does your neighborhood lack any of the following?

	Parker, Lane	' Pléasant-Valléy	📱 1 Riverside
BikeiLanes	30	26	20
Convenient bus routes,	5	3	5
Trails	29	17	15
Sidewalks	21	13	23
Through streets a transfer	5	1	5

Are any of the following in need of major repair or reconfiguration?

THE REPORT	Parker Lane	Pleasant Valley	Riverside
Bike Lanes	7	3	6
Sidewalks	14	4	10
Bus routes	3	0	3
Street Network	19	12	15
Trails	8	1	4

What Austin Park do you frequent the most?

Iown Lake	50
Zılker	27
Big/Little Stacy	21
Mabel Davis Park	19
Colorado River Park	12
Barton Springs/Creek	3
Riverside Dog Park	2
Моуа	1
Travis Heights	1
Pease Park	1
Emma Long	1
Patterson	1
Lake Travis	1
Auditorium Shores	1

.

If a nearby park, greenbelt, or recreational area was to be developed or improved, what would your priorities be?

1 Safety – patrols, well lit	4 Accessibility, interconnectivity
2 Hike/ bike trails	5 Balance between developed and natural park space
3 Park Clean up, cleanliness	

Are there parts of the neighborhood that experience flooding during heavy rains?

	Parker Lane	- Pleasant	Riverside	
™Nos	73%	76%	68%	
Yes	27%	24%	32%	

Do you wish to prohibit front yard parking in your neighborhood?

		Pleasant	Riverside 4
、No室	26%	43%	34%
Yes	74%	57%	66%

How long have you lived in the neighborhood?

	Parker Lane		Pleasant Valley		· Riverside .	
Less than 1 year 📲 🚘	11	12%	6	14%	5	8%
1-4'years	29	31%	21	49%	31	51%
5-9, years	24	26%	8	19%	10	16%
10-14 years	9	10%	0	0%	4	7%
15-20 years	10	11%	6	14%	6	10%
21 or, more years	10	11%	2	5%	5	8%

What type of housing do you live in?

	Parke	r Lane 🖓	E Pleasan	t Valley 🛒 -	Rive	rsıde
Apartment -	16	17%	23	53%	29	48%
Duplex/Four-plex	5	5%	1	2%	0	0%
House - House - House	60	64%	13	30%	22 +	36%
Townhouse/Gondo	12	13%	5	12%	10	16%
Other	1	1%	1	2%	0	0%

Are you a homeowner or renter?

$\begin{array}{c} \begin{array}{c} \begin{array}{c} \begin{array}{c} \begin{array}{c} \begin{array}{c} \begin{array}{c} \begin{array}{c} $	$\stackrel{\text{\tiny L}}{=} \operatorname{Parker}_{i} \operatorname{Lane}_{\widetilde{y_{i}}}^{\mathbb{N}}$	· Pleasant	Riverside
Ŏwn 🖏 💏 🏦	74	21	29
Rent' 5 1 tu	0	0	0



East Riverside/Oltorf Combined Neighborhood Plan

What is your ethnic background?

	Parker Lane	Pleasant Valley,	Riverside
African-American	2	2	1
Anglo, (58	35	36
Anglo, Asian	0	0	1
Anglo,-Hispânic	3	1	2
Asian	4	1	2
-Hispanic	15	1	8
Multi-racial	1	1	3
	5	2	4



1

Appendix C

DOCUMENTATION OF ENVIRONMENTAL FEATURES

*CITY OF AUSTIN

EIMSDIRECT

PAGE 01

)

)

Pounded by Congress Republic of Texas 1839 Municipal Building Eighth at Colorado PO Box 1088 Austin Texas 78767 Telephone 312/499/2000

MEMORANDUM

TO Randall Gaither Environmental Code Case Reviewer

FROM Make Lyday, Wetland Biologist

DATE September 9, 1993

SUBJECT Wetland Delineation East Of Riverside Farms Road

A site reconnaissance on September 9 1993 confirmed the presence of a wetland located east of Riverside Farms Road and Townview Cove This wetland is characterized by a spring-fad half acre pond and a saturated area below the pond extending several hundred feet

The pond and saturated area below meet all three criteria for classification as a wetland and critical environmental feature jurisdictional under City of Austin's Land Development Code

1) Hydrology is present and apparently perennial at the pond, supplied by a seep discharging on the southeast bank. Although all nearby stream channels were dry on this date (following a drought period), this pond held a ample volume of disar cool water to support a variety of aquatic vegetation and fish populations

The majority of an area extending several hundred feet below the pond's earthen dam was saturated to the surface following a period of extended drought Soils were plastic and wet enough to form ribbons when pressed between the thumb and forefinger This area meets the hydrology requirement because it remains saturated to within one for of the surface for more than two weeks during the growing season

2) Wetland Vegetation is dominant around and in the ponded area <u>Bacopa</u> sp., <u>Elecoharis</u> sp. (Spikerush), <u>Ludwegia octovalvis</u> (Water-Primrose) <u>Polygonum hydropiperoides</u> (Smartweed), <u>Saliy niger</u> (Black Willow) and <u>Elecoharis</u> sp were all found growing around the pond Submersed aquaric plants included <u>Chara</u> sp. <u>Ludwegia</u> sp and <u>Utricularia</u> sp. (Bladderwort) The saturated area below the pond was populated by a lush groundcover of <u>Elecoharis</u> sp. and overstory of <u>Ludwegia</u> <u>octovalvis</u> (Water-Primrose) All dominant species mentioned above in both wetland areas are obligate or facultative wetland plants

3) Watland Soils criteria is met at both the ponded site and the saturated site Ponded sites are exempt from the soils test, and the soil samples taken at the saturated site register a hue, shade and chroma of 10YR 3/1 according to the Munsell Soil Color Charts A chroma of 1 qualifies this soil as hydric

* * *DRAF I * * * East Riverside/Oltorf Combined Neighborhood Plan



<u> City of Austin</u>

Founded by Congress Republic of Texas 1839 Watershed Protection and Development Review Department P O Box 1088 Austin Lexas 78767

July 17, 2006

South River City Citizens (SRCC) Austin Texas

Subject Wetland Assessment at 2100 Parker Lane

Dear SRCC

As requested, I am providing you my environmental assessment of an existing pond-located on a tract of land at the southwest corner of Windo ik and Parker Lane, Austin, Texas I was invited by the landowner (Michael Hamilton) to assess the pond to determine if it meets the criteria as a critical environmental feature (CEF), per City of Austin Land Development Code As you will read the pond is a CEF and may be protected or enhanced during as part of the development permit. I am copying the original email below

From Lyday, Mike Sent Tuesday, October 11, 2005 6 05 PM To michael@midcityhomes com Cc Peacock, Ed, Hiers, Scott Subject Parker Lane and Windoak Pond Assessment, Presubmittal

Michael

Thank you for the opportunity to comment on the City of Austin regulatory status of your pond during the early planning stages of a possible development on the above referenced tract. Scott Hiers and Linvestigated the pond today for the presence of critical environmental features (CEFs) including springs and wetlands. Scott concluded that the source of the water feeding the pond may or may not be a spring source but either way the spring is located more than 150 from your property line. 150 is the standard setback for a CEF therefore, your property would not be subject to any part of a spring CEF setback, even if one were located further up the watershed.

Lidentified a small fringe wetland along the shoreline of the pond near the dam and outfall structure. Although small, this wetland indicates long term saturation and evidence that the pond is providing a valuable water quality service to the Harper's Branch watershed (similar to a constructed water quality pond). Any area that is permanently ponded automatically meets two of the Army Corps technical criteria for a wetland wetland hydrology and hydric soils can be assumed in a ponded environment. The only other criteria is the dominance by wetland vegetation. One 2 X 12 fringe area of the pond near the outfall is dominated by Obligate and/or Facultative Wet vegetation including Water Primose (*Ludwigia octavalvis*) Marsh Aster (*Aster subulatus*), and Flatsedge (Cyperus sp.). Constructed isolated ponds like this one are not regulated by the Army Corps, but are regulated as wetland CEFs by the City of Austin when meeting the technical wetland oriteria.

If this case comes through the City's development review process. I will recommend a continuous setback of 50 from the normal high water mark of the pond (the outfail's elevation). This is the standard setback given to isolated ponds unless additional setback can be added to the stream feeding the pond. In your case, the stream feeding the pond is off

The Gry of Austin is committed to comphance with the Americans with Disabilities Act Reasonable modifications and equal access to communications will be provided upon request.

* * * DRAFT* * * East Riverside/Oltorf Combined Neighborhood Plan



City of Austin

Founded by Congress Republic of Texas 1839 Watershed Protection and Development Review Department P O Box 1088 Austin Texas 78767

your property. Since the significant wetland area is so small some setback flexibility could be considered for example an average 50 setback never to be less than 35. In general, the natural character, water quality function, and wildlife value of the pond will be preserved best coupled with the best tree and native ground cover protection around the pond. In addition, since the pond is man made. City rules allow it to be modified into a water quality wet pond or wet detention pond to fulfill City water quality and/or flood control requirements. If this is requested, enhancement of wetlands by creation of wetland benches may be required and freeboard may be necessary to provide adequate storage for flood detention.

If you have any questions or require additional information please feel free to contact me email or call me at 974 2956

Mike Lyday Senior Environmental Scientist Watershed Protection and Development Review Department

SRCC I hope this letter provides you with the information you needed for your neighborhood planning process. If you have any questions or require additional information please call me at 974-2956.

Sincerely,

Mike Lyday

Mike Lyday Senior Environmental Scientist Watershed Protection and Development Review Department

C Ed Peacock Mehssa Schardt (COA Neighborhood Planning)

> I be City of Austin is committed to compliance with the Americans with Disabilities Act Reasonable modifications and equal access to communications will be provided upon request

* * *DRAF I * * * East Riverside/Oltorf Combined Neighborhood Plan

Appendix D

ADDITIONAL INFORMATION ABOUT THE NEIGHBORHOOD PLAN CONTACT TEAM (NPCT)

<u>Background</u>

In May 1997, the City Council adopted the neighborhood planning process, followed by the neighborhood plan amendment process in March of 2003 The neighborhood plan amendment ordinance states that prior to submittal of the neighborhood plan to City Council, a neighborhood plan contact team shall be established

What is a Neighborhood Plan Contact Team (NPCT)?

A Neighborhood Planning Contact Team is a group of individuals that upholds the vision and goals of their neighborhood plan and is the steward of the plan's recommendations. The NPCT has been designated as the group that will officially respond to plan amendment requests in addition to having some authority to determine when plan amendment applications may be filed.

How is the Neighborhood Planning Contact Team structured?

Members of the NPCT can choose how to structure their Team Two ways NPCTs have been organized in the past are

1) Area-wide Structure

NPCT membership shall be open to anyone who lives, owns property or operates a business within the boundaries of the neighborhood planning area or,

2) District Structure

The neighborhood planning area can be divided into various districts that cover the entire geographic planning area Within each district, a contact team member can be selected to sit on the Contact Team

What are the Roles and Responsibilities of a Neighborhood Plan Contact Team? The NPCT will act as a steward of their neighborhood plan by

1) Working towards the implementation of the plan's recommendations Once the neighborhood plan is adopted by the City Council, the NPCT is responsible for monitoring and prioritizing the plan's

* * *DRAFT* * * East Riverside/Oltorf Combined Neighborhood Plan

recommendations and communicating with implementing departments It will have departmental contact information at its disposal in addition to any details related to specific plan recommendations provided by these contacts during the department review process

2) Taking a position on proposed neighborhood plan amendments

The NPCT will be asked to attend periodic meetings organized by neighborhood planning staff to hear about proposed neighborhood plan amendments The Team is then responsible for submitting a letter to staff prior to the Planning Commission public hearing stating whether they support or do not support the proposed plan amendment

3) Initiating plan amendments

The NPCT has the ability to submit an application to amend a neighborhood plan at any time. The team can also submit an application on behalf of another person who wishes to apply for an amendment out of cycle for a project that would further the goals of the neighborhood plan.

Neighborhood Planning Contact Team Criteria

The neighborhood plan amendment ordinance states that the NPCT shall include at least one representative from each of the following four groups

- Property owners
- Non-property owner residents (i e renters)
- Business owners
- Neighborhood associations

Once the NPCT is established, bylaws shall be prepared to address operating procedures for the group, including membership, meetings, notice requirements, decision-making and voting procedures, and conflict of interest issues Bylaws are self-enforced. Bylaws shall be signed by all NPCT members and submitted to neighborhood planning staff to review for consistency with the ordinance.

Additional Information

The NPCT incurs no liability but makes recommendations to the Planning Commission and the City Council, it does not make legally enforceable decisions As noted above, a NPCT has certain rights to initiate plan amendment cases, however, there are no liability issues with respect to such an action

* * *DRAFT* * * East Riverside/Oltoif Combined Neighborhood Plan

In the event that the persons involved in the creation of a neighborhood plan are unable, or do not wish, to form a NPCT, the status quo will be maintained (i.e. individuals and neighborhood associations will represent their interests and positions when plan amendment cases arise). The rights granted to a NPCT will not be granted to individual neighborhood associations.

The NPCT is not intended to replace existing neighborhood associations How this group fits in with the existing neighborhood association structure is up to the individuals within the area

* * *DRAFT* * * East Riverside/Oltorf Combined Neighborhood Plan

Appendix E

STRENGTHS, OPPORTUNITIES AND CHALLENGES – SUMMARY OF RESULTS FROM WORKSHOP ONE

• Strengths

Single family neighborhoods PUD north of Riverside – Summer, Alexis, Whitney Proximity, location, access – downtown, schools, airport Proximity but still have a feeling of seclusion in the single family neighborhoods Woodlands – continued preservation Golf course Locally owned businesses High-tech employers Transit Views Trees throughout neighborhoods ACC, library Affordable housing

Opportunities

Preserve Single-Family neighborhoods

Parks – enhance existing, link together, connect to Town Lake trail, also add pocket parks

Improved standards for multi-family both for design and maintenance Code enforcement

Trails – connecting Town Lake trail (near Riverside), better trail connections throughout area – possibility of creating trails near creeks, hike and bike trails throughout Colorado River Park

Preserve creeks and springs

Riverside Drive as a redevelopment opportunity (gateway to the city) – village style, mixed use, more neighborhood-serving businesses

Streetscape improvements particularly on Oltorf, Riverside, Pleasant Valley – Trees, shrubs, medians

Provide more owner-occupied housing

Vacant properties

More neighborhood-serving businesses – phaimacy, small glocery stores, small bank

* * *DRAFT* * * East Riverside/Oltorf Combined Neighborhood Plan

Ben White – improve appearance – gateway to city Opportunities for new condos along Lakeshore Blvd Bike lanes along Parker and/or Burton and any other way to connect to the trail Old movie theatre site on Pleasant Valley

• Challenges

Riverside – visual blight, sea of parking, poor gateway to the city Signage on Riverside and Oltorf Poor quality multi-family Too much multi-family Corridors are backed up Burleson as cut-through Southern part of Parker Lane – row of poorly maintained duplexes Mission Hill To increase owner-occupancy Improve bike and pedestrian infrastructure Lack of parks Public safety, crime

East Riverside/Oltorf Combined Neighborhood Plan

Appendix F

FINAL SURVEY RESULTS

Total Survey Replies 122

What should the Neighborhood Planning Area be named?

The East Riverside/Oltorf Neighborhood Plan	47 5%
The River Park Neighborhood Plan	20 5%
The Riverside/Oltorf Neighborhood Plan	19 7%
The Colorado River Park Neighborhood Plan	6 6%

What do you think are the most important issues in the combined East Riverside/Oltorf Neighborhood Planning Area?

,		·/
1	Preserve the natural character of and access to the Iown Lake Waterfront	60 7%
2	Encourage pedestrian and bike friendly neighborhoods	57 4%
3	Improve the appearance of retail corridors and preserve downtown views	56 6%
4	Preserve and enhance the character of existing residential neighborhoods	54 1%
5	Identify and protect all critical environmental features	45 1%
6	Eliminate the gaps in the Town Lake hike and bike trail system	41 0%
7	Protect creek areas from development	39 3%
8	Create lively, inviting, attractive and safe commercial and office street	38 5%
	environments	}
8	Preserve, maintain and enhance existing parks	38 5%
10	Create opportunities for small neighborhood parks	361%
11	Maintain and improve the appearance of creek areas and the water quality of	35 2%
	crueks	
12	Eliminate traffic hazards and improve the efficiency of the transportation network	32.0%
13	Improve access to and awareness of existing parks, trails and open space	31 1%
14	Facilitate and piomote better code enforcement	27 9%
15	Support and enhance public transportation	26 2%
16	Preserve the 18-hole Riverside Golf Course as a golf course	25 4%
16	Promote options for owner-occupied housing	25 4%
18	Minimize the negative effects between different land uses and differing intensity of	24 6%
	use	
19	Encourage urban design tools for single-family neighborhoods that preserve,	23 8%
	complement and enhance existing characteristics	
20	Improve connectivity for non-automobile traffic across major roadways	23 0%
20	Make street changes so that vehicular traffic has less impact on local	23 0%
	neighborhoods	
22	Promote multifamily designs that relate well to the surrounding environment, have	22.1%
	a variety of building forms, have a thoughtful parking scheme, provide public open	

East Riverside/Oltorf Combined Neighborhood Plan

	space and include a variety of appropriate landscape options	
23	Expand public notification for proposed development/zoning changes	20 5%
24	Establish a trail system along Country Club Creek	18 9%
25	Promote the redevelopment of under-utilized properties	18 0%
26	Promote mixed-use development in appropriate locations	15 6%
27	Ensure communication between the City and the public when implementing future roadway extensions	14 8%
28	Create convenient and accessible parking areas that do not dominate the environment	12 3%
28	Offer diverse housing types to serve all community needs	12 3%
30	Offer a balance of land use/zoning opportunities for both commercial and office development	7 4%

Rate your level of support for the plan based on how well the items/issues listed above represent your concerns

46 7%
26 2%
107%
0.0%

How did you participate in the neighborhood planning process?

Survey	61 5%
I was not involved	27 9%
Neighborhood planning meeting(s)	24 6%
Neighborhood Association plan discussions	13 9%
Workshop(s)	13 9%
Correspondence with staff	11 5%

How did you hear about the upcoming meetings?

Letters	64 8%
E-mail	23 8%
Word of mouth	14 8%
I have never heard about any meetings	11 5%
City websites	4 9%
Postcards	4 9%
Other	4 9%
Phone calls	41%
Door-to-door	0.0%

* * *DRAFT* * * East Riverside/Oltorf Combined Neighborhood Plan

In the East Riverside/Oltorf Neighborhood Planning Area, I am a

Homeowner	54 9%
Renter	29 5%
Non-resident property owner	9 8%
Business owner	66%
Other	57%

* * *DRAF I * * * East Riverside/Oltorf Combined Neighborhood Plan

Appendix G

NEIGHBORHOOD HOUSING AND COMMUNITY DEVELOPMENT HOUSING AFFORDABILITY IMPACT STATEMENT (AIS)



City of Austin

MEMO

PO Box 1088, Austin, FX 78767 www.cityofaustin.org/housing

Neighborhood Housing and Community Development Office PAUL HILGERS, COMMUNITY DEVELOPMENT OFFICER (512) 974-3108, 1 ax (512) 974-3112, paulhilgers@ci austin tx us

Date July 28, 2006

- ToGreg Guernsey, DirectorNeighborhood Planning and Zoning Department
- From Paul Hilgers, Director Neighborhood Housing and Community Development

Subject Affordability Impact Statement - East Riverside/Oltorf Neighborhood Plan

The Neighborhood Housing and Community Development Office finds that the Planning Commission's recommendations for adoption of the proposed East Riverside/Oltorf Neighborhood Plan could have a positive impact on housing affordability The Neighborhood Planning Team's recommendations could have a positive impact on many sites in the Community preservation Zone, but create impediments on all but one-site located south of East Riverside Drive

Community Preservation and Revitalization Zone

The Planning Commission recommends that the proposed East Riverside/Oltorf Neighborhood Plan include language supporting the housing affordability goals of the Community Preservation and Revitalization (CP&R) zone – A portion of the East Riverside Planning Area north of East Riverside Drive lies within the CP&R Zone created by the City Council on April 28, 2005 (Resolution 20050428-043) The Council established the CP&R Zone and related housing affordability goals for both housing development and mixed-use development to mitigate gentrification pressures in certain neighborhoods located east of IH 35 Specifically, the City Council directed City staff to

East Riverside/Oltorf Combined Neighborhood Plan

Identify strategies for creating housing for families at or below 65% Median Family Income (MFI) (\$46,200 for a family of four)

Applicants for zoning changes in the CP&R Zone can choose to build exclusively market rate housing or could voluntarily participate in S M A R T. Housing[™] and provide some homeownership or rental opportunities for 80% MFI households. None of the applicants with pending zoning requests in the CP&R portion of the Riverside Plan have agreed to participate in S M A R T. Housing[™]. The net result is that only market rate housing would be constructed in this area that faces gentrification pressures identified previously identified by the City Council. The Planning Commission's recommendation encourages applicants seeking additional entitlements to consider housing affordability goals within the CP&R Zone. The Planning Team's recommendations identifies specific sites within the CP&R Zone where affordability is encouraged.

Homeownership

NHCD supports the neighborhood's goal for more homeownership opportunities in the planning area. It is important to note that only one S M A R T. Housing[™] zoning application to create additional homeownership opportunities in the East Riverside/Oltorf Planning Area is pending. <u>The applicant reports that some</u> neighborhood stakeholders have told him that they will oppose his zoning change request to create homeownership if he develops under the S M A R T. Housing[™] Policy, but will support the same zoning change request if he withdraws his S M A R T. Housing[™] application. Other neighborhood stakeholders, in a meeting with NHCD, have expressed support for S M A R T. Housing[™] on this property.

Recommendations

- 1 NHCD supports the Planning Commission recommendations for rezoning of existing multi-family development on commercially zoned lots to the appropriate MF or MU zoning category as recommended by Neighborhood Planning and Zoning Department staff. This is a policy we have consistently supported in other neighborhood plans for the policy reduces the likelihood that affordable rental housing stock could be lost if a building suffered severe damage.
- 2 NHCD supports the Planning Commission recommendation linking residential development entitlements to the City's housing affoidability goals established by the City Council for the Community Preservation and Revitalization Zone Adoption of this recommendation in the East Riverside Plan would mitigate the potential impacts of intensifying gentrification pressures in the Community Preservation and Revitalization Zone NHCD staff hopes to continue dialogue with CP&R Zone applicants and neighborhood stakeholders prior to City Council action on the proposed neighborhood plan

* * *DRAF1* * * East Riverside/Oltorf Combined Neighborhood Plan

3 Given the significant number of rental units in this planning units and the age of this housing stock, there are significant redevelopment or remodeling opportunities to create homeownership and rental housing opportunities for housing that is both safe and affordable

Given the challenges created by the sloping lots and expansive soils in this planning area, NHCD supports the Planning Commission recommendation that the East Riverside/Oltorf Neighborhood Plan contain language similar to the North Hyde Park Neighborhood Plan where existing multi-family could be replaced by new multi-family of the same height and number of units. The proposed affordability goal would be that 10% of the homeownership or rental units serve households at 65% Median Family Income for fifteen (15) years. This could support the planning team's goal of increasing opportunities for homeownership while not increasing the amount of multi-family housing and the City's goal to expand S M A R T. Housing[™] opportunities throughout the city.

The Neighborhood Planning Team's recommendation mirrors the North Hyde Park standards on many sites north of East Riverside Drive, but only one site south of East Riverside Drive

If the Planning Commission's proposed language were not adopted, the Neighborhood Planning Team's proposal and associated zoning changes would create significant impediments to future S M A R T. Housing[™] development since many of the existing multi-family housing could not be replaced except with market-rate housing

In summary, the Planning Commission has recommended several of the elements of the East Riverside/Oltorf Neighborhood Plan that could have a positive impact on housing affordability. The Neighborhood Planning Team's recommendations would provide fewer opportunities for S M A R T. Housing^{IM} redevelopment than the Planning Commission's recommendations, and these opportunities would generally be limited in the portion of the planning area located south of East Riverside Drive

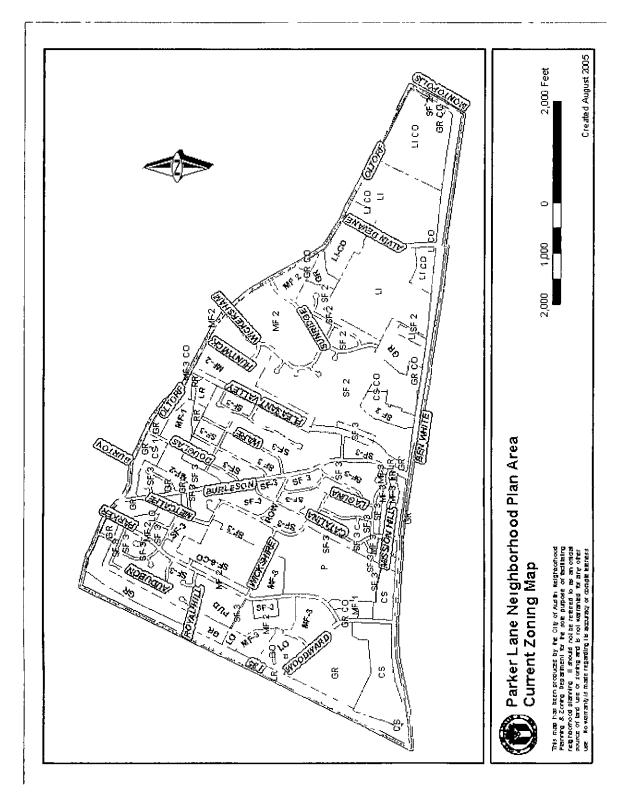
Please contact Gina Copic at (512) 974-3180 if you need additional information

Paul Hilgers, Community Development Officer Neighborhood Housing and Community Development

cc Gina Copic, NHCD Greg Guernsey, NPZD Adam Smith, NPZD

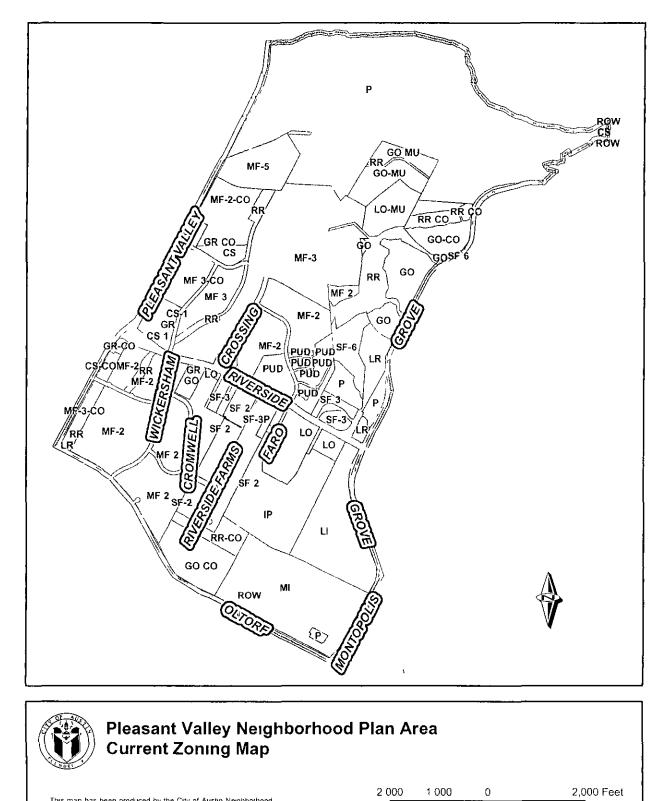
Appendix H

CURRENT ZONING MAPS



The City of Austin is committed to compliance with the American with Disabilities Act Reasonable modifications and equal access to communications will be provided upon request

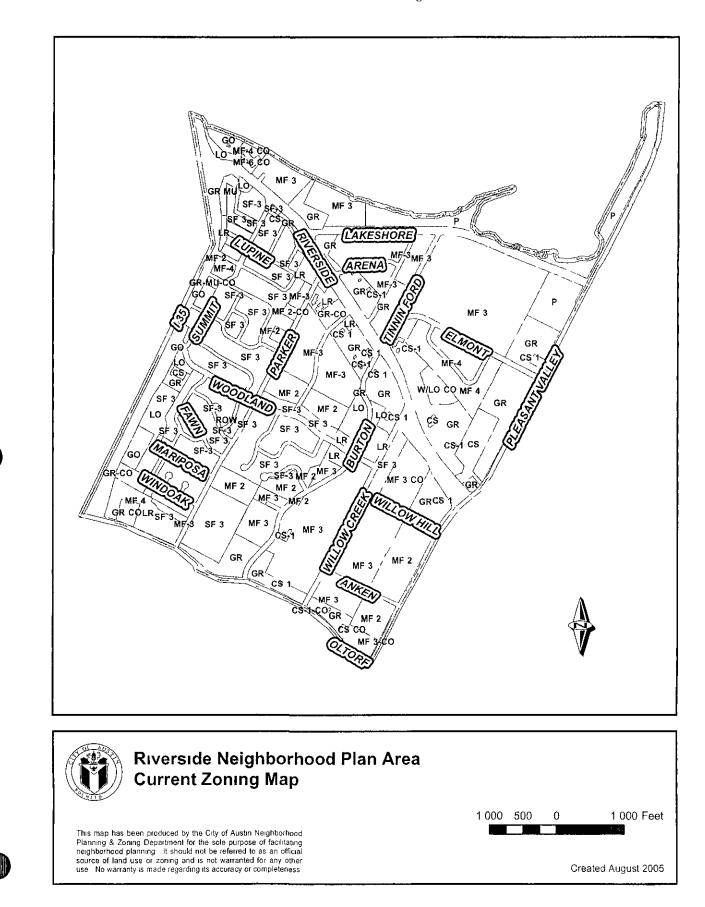
** *DRAFT*** East Riverside/Oltorf Combined Neighborhood Plan



This map has been produced by the City of Austin Neighborhood Planning & Zoning Department for the sole purpose of facilitating neighborhood planning. It should not be referred to as an official source of land use or zoning and is not warranted for any other use. No warranty is made regarding its accuracy or completeness.



* * *DRAFT* * * East Riverside/Oltorf Combined Neighborhood Plan



DRAFI East Riverside/Oltoif Combined Neighborhood Plan

Appendix I

EAST RIVERSIDE/OLTORF INTEREST LIST

James Adcock Ron Aitken Susan Alexander Michele Rogerson Allen Susana Almanza Baibara Alpi Nina Alvarez Delma Alvarez Mohsen Anami Cynthia Anderson Lilian Arrington Lorraine Atherton **Thomas Athey** June & Henry Ault Kathy Avalos Barbara Aybar W Gaines Bagby **Biad Baker** Peter Barlin Steve Barney Mike Battero David Bean Annick Beaudet Erik Beguin H C Bell lim Bennett Rodney Bennett Lionel and Venus Bess Donilyn Bishop Molly Blevins Carol Bosselman Carl Braun Vaughn Brock Cathy Brown Sheila Brutoco Young Josh Bushner David Butschy Janie Bynum Carlos Caello Lino Calderon Bradley and Irene Carpenter Alison Carpentei

Margot Carpenter Neish Carroll Marge Carson I Carvajal Bill Cassis Christopher Cavello Kevin Chamness **Rick Chapa** Benny Chen Danette Chimenti **Fony Ciccone** Dawn Cızmar Steve Clark Teddie Cline **Charlotte Clopton** Christie Cochren Connie Colten Woodland II Condos W1 Connelly Paul Cook Nancy Costa Art Coy James Crockett Cecilia Crossley Ed Cullen S Davidson Peggy & Eddie Dcan Eunice Diaz Gricelda Diaz Karın Dıcks Julia and Charles W. Ji Diggs Lorilee Dodson John Donisi Joyce Donnelly Tim W. Dore, Esq. Itene Druty Joe Duncan Iyra Duncan-Hall Mike Dunn Steve Durhman **Robert Edwards** Mary Eichnei

Paul Lighmey Jennifer & Jonathan Ellis Sam Ellison Paul Enk **Bill Fagelson Bob Falstad** Alex Favata Ben Ferrell **Tony Flanagan** Henry Flores **Robert Flores** Marsh Floyd Mike Ford William Forest **Christine Stephens** Barb Fox **Terry Franz** Dan Fredine Steve I rost Patricia Gabella Margaret Garcia Alıcıa Garza Marvam Gharbi Mike Gharbi Karen Gibson Henry Gilmore Peter Glass Lucia Godoy Monty Goff Gayle Goff Greta Goldberg **James** Gomez Norma Gomez Antonio & Syndie Gonzales Mattie Gonzalez Cecil & Margaret Goodwin John Graham Philip Gramberg Shannon Greenan John Greenman **Bill Greif** Pat Grigadean

DRAF1 East Riverside/Oltorf Combined Neighborhood Plan EAST RIVERSIDE/OLTORF INTEREST CONTINUED

Chris Grigassy Wayne Gronquist Sophie Gronquist Luis Guevara Gordon Gunn **Fhomas** Gunther Connie Hagar R Stephen Harnsberger Susan Harris Margaret Harrison Alison Hart Roland C Hayes Jason Hercules **Ina Hergotz** Curt & Carol Hirsh Kathleen & Toni House leff Howard Keith Husbands Diane Huska M Angela Ingram Keith Jackson Bill Jackson William Jackson Steven Jackson Garrett Jamison David Iiles Allen Johnson Brad Joiner Jud Jones John M Joseph Sr Kimberley Juarez Jay Kaplan Kris Kasper Bryan Kastleman Kristopher M Kelley Jane Kellogg Randy Kemper Patricia Paloma Kennedy Gregg Kestranek Ragheb Khazem Haidar Khazen Mike Killebrew BC Kim Bryan King Fred Krebs Steven Kreytak

John Lacaria I rank Ladd **Robert Laguna** Linda Land Lesley Landrt Amy Langenkamp Len Layne Gil Leal Judith Lehman James Lindsay Daniel Llanes Jan Long Amelia Lopez-Phelps Sam Lujan Bennett M H Paul Mac Namara Victor Madera David Mahn **Fim Mahoney** Mark Major Terri Major Chris Maldonado Hope Malkan Stephanie Mankins Karen Marks Elisa Marrone Floyd Marsh **Eric Marsh** Ken Marshall Misty Martin Sergio Maitin Retta Martin Cruz Martinez Jon & Rita Mason Marie Masters **Jean Mather** Patricia Matthews Fletcher Mattox Mike May Percy & Dean Maynord David McClinton **Ray McDermett** Thad McDonald 1 McFeeley Shannon McGee

James Ryan Pamela McGooby Patrice McGraw Margaret McInroe Scott McIntosh Joe McIntyre Maynard McMahon Charles Medlock Arlene Metcalfe Pam and John Mitchell Joshua Mitchell Rafik Momin Phil Moncada Al Montova Michael Moran Luis Moreno Christine Morgan Patrick Morgan Iom Mulauex **Bill Mullane** Peter Murray Harold B Myers Laura Najera Perry Nite Paul Nolte Shirley Norwood David Oelrich Shannon Oelrich Steve Ogle Artoush Ohanian Robert Olney MJ Osgood leff Pace Lim Packard Sung Park Linda Paulson Jan Perals Eric Peterson Mac Pike Gordon Placette Leon Poteet Alex Power Don Powers Judy Price Shawn Price Richard Pruitt

* * *DRAF1** * East Riverside/Oltorf Combined Neighborhood Plan EAST RIVERSIDE/OLTORF INTEREST LIST COTINUED

Cherry Rains Patrick Ramirez **Dick Rathgeber** Lee Reznicek Sandy Rice Michael Ritchie Paul Robbins Bruce Rodenborn **Eddie Rodriguez** Randall Roessler Lisa Rogers Jim Rose Gayle Rosenthal **Corinne Borde** Marilil Rychlik Max Rychlik William Sanson Nımmı Sarda Daniel Saitellana Diana Saunders Jim Schaffrath Eric Schiedler **John Schuler** Mickey Scott Denise Seal Jeff Sewell Stuart Shapiro Carolyn Sharkey Sara Sharkey Margaret Shaw Patrick Shelton Alan Sherman Gay Shrader

Brenda Shunn Loi Siegel Jan Six David Smith Bryan Smith Robin Smith Phillip South Dwayne Stewart Don Stewart Leigh Stillson Mark Stone Kenneth Strahan John Stratton **Jason Stuart** Jesse Sublett Lyn Sullivan Gay & Mike Sullivan Larry Sunderland Jane Sward Henry Tang Abigail Tapia Jackie Taylor Jeff Laylor Jim Temple Phyllis Lennie Andy Tewell Pam Ihompson Michele Thorley Ron Ihrower Garrett Fimmins Mark Inpak **Rick** I orres Margaret & Peg Treadwell Tim Lientham Mary Irmble Halı Ummel Mike Valescu Baibara Emily Van Niel Ronald Vasey J Luis Vasquez Charles Vernon Ed Wade Tom Wakely Patricia Wallace Linda Watkins Doc Watson Greg Watson Azam Waugh Stan Weber Traci Wernli Sage White **Rick Whitley** Kyle Wilkie Marilyn Willhoite Phil Williams Larry Willoughby Marcella Wilson Patricia Wilson Lochen &Steve Wood Lon & Steven Wood David & Dena Woolsey Peter and Pearl Wu Malcolm Yeatts Janice Zctt Kylc Zumberge

* * *DRAF I * * *

East Riverside/Oltorf Combined Neighborhood Plan

Appendix J

GLOSSARY OF TERMS

Base District A zoning district that establishes regulations governing land use and site development in a specific geographic area Regulations may include

- A minimum lot size
- A minimum lot width
- Maximum impervious coverage
- Maximum height allowances
- Required setbacks

Buffer or Buffer Strip Landscaped areas, open spaces, fences, walls, berms, or any combination of these, used to physically separate or screen one land usc or piece of property from another Buffers are often used to block light or noise

Built Environment The urban environment consisting of buildings, roads, fixtures, parks, and all other improvements that form the physical <u>character</u> of a city

Capital Improvement Program (CIP) A community's plan for matching the cost of large-scale improvements—such as fixing roads, water and sewer mains—to anticipated revenues, such as taxes and bonds

Character The image and perception of a community as defined by its built environment, landscaping, natural features and open space, types and style of housing, and number and size of roads and sidewalks

Combining District A zoning designation, similar to a zoning overlay, that is used to apply additional regulations and restrictions in combination with existing zoning regulations for a geographic area such as a neighborhood. It is adopted by an ordinance passed by the City Council Combining and overlay districts are designed to achieve special goals such as downtown design, economic redevelopment, and parkland protection. See <u>Neighborhood Plan</u> <u>Combining District</u>

Compatibility Standards Development regulations established to minimize the effects of commercial, industrial, or intense residential development on nearby residential property These standards usually include

- Regulation of building height
- Minimum and maximum building setbacks
- Buffers

East Riverside/Oltorf Combined Neighborhood Plan

- Building design
- Controls to limit the impact of lighting on adjacent properties

Conditional Overlay A zoning tool that modifies land use and development regulations to address specific circumstances presented by a particular geographic area or site. It usually imposes further requirements in addition to those required by the <u>base district</u>. A conditional overlay is a restrictive tool in that it can prohibit, or make conditional, specific uses, but it cannot add uses

A conditional overlay may be combined with any base zoning district to

- Promote compatibility between competing or potentially incompatible uses
- Ease the transition from one <u>base district</u> to another
- Address special concerns with specific land uses
- Guide development in unique circumstances

A conditional overlay may

- Prohibit permitted, conditional, and accessory uses otherwise allowed in a base district
- Make a permitted use a conditional onc
- Decrease the density that may be constructed
- Decrease building heights
- Increase minimum setback requirements
- Decrease the maximum impervious cover
- Restrict access to adjacent roads and require specific design features to minimize the effects of traffic

Density The number of dwelling units (houses, apartments, townhouses, duplexes, etc.), or buildings per unit of land. In Neighborhood Planning, this is often expressed as dwelling units per acre or du/ac

Downzone To change the land use of a tract or parcel of land from a greater to less intense usage An example would be a change in zoning from Light Industrial (LI) to Commercial Services (CS) or Mixed Use (MU) See <u>Zoning</u> for a more complete description of different zoning districts

Façade The exterior walls of a building that can be seen by the public

Flood Zone—100 year The land along a creek, dry wash, river, lake, seaside, swamp, bay, estuary, or in a low lying area or depression that has a one in one hundred chance of flooding every year

East Riverside/Oltorf Combined Neighborhood Plan

Floor Area Ratio (FAR) The total floor area of all buildings or structures on a lot divided by the total area of the lot FAR is a measure often used to determine the intensity of land use for a zoning district

FAR=Iotal Building Floor AreaTotal Lot AreaIAR of 0 2=2000 SF (building size)10,000 SF lot size

Future Land Use Map (FLUM) The graphical representation of recommendations for future growth patterns in an area. It depicts where different types of development should occur (e.g. parks, schools, houses, offices) by color

Impervious Cover Anything that stops rainwater from soaking into the ground, including roads, sidewalks, driveways, parking lots, swimming pools, and buildings

Infill Development A type of development occurring in established areas of the city Infill can occur on long-time vacant lots or on pieces of land with dilapidated buildings, or can involve changing the land use of a property from a less to a more intensive one—i e from a parking lot to an office building

Land Development Code (LDC) Rules, regulations, and ordinances that govern how and where certain types of development may occur

Land Use The manner in which a parcel of land is used or occupied

Mixed Use (MU) A type of development that combines residential, commercial, and/or office uses, within a commercial or office zoning district, into one development or building. For example, a mixed-use building could have several floors. On the bottom floor, the space could be dedicated to retail or offices. The remaining two or three floors could be for apartments or condominiums. A *Mixed Use Combining District* allows residential, commercial, retail, and office uses to be combined in a single development.

Under the Smart Growth Infill Ordinance passed in the Spring of 2000, two types of Mixed Use development are now possible in those neighborhoods with adopted neighborhood plans that include these uses as part of their plans

- Neighborhood Urban Center allows a variety of residential types (condos, apartments, townhouses) and commercial, office, and retail uses clustered together in a development of less than forty acres
- A Neighborhood Mixed Use Building allows residential uses above ground floor
 commercial uses

East Riverside/Oltorf Combined Neighborhood Plan

Multifamily A building that is designed to house more than one family. Lxamples would be a four-plex, condominiums, or apartment building

Neighborhood Plan Combining District This is a combining district that includes the zoning recommendations in an adopted neighborhood plan. See <u>Combining District</u>

Neighborhood Design Guidelines Guidelines developed during the neighborhood planning process that serve as recommendations as to how future residential, commercial, and industrial development should be constructed to be more compatible and better blend into an existing neighborhood

Neighborhood Planning A two-phase process by which members of the community develop plans to manage future development in their neighborhoods. The first phase of the process involves establishing goals and objectives and the actions required to address neighborhood issues.

The second phase implements the land use and zoning changes recommended in the neighborhood plan in the form of a <u>Neighborhood Plan Combining District</u>

Nonconforming Use The use of any land, building or structure that does not conform with current zoning regulations, but was lawful or not required to comply with zoning regulations at the time a zoning district was established. They may be permitted to continue or be given time to come into compliance with the existing zoning ordinance. In addition, specific code requirements address the ability to make major substantial changes to structures designated as nonconforming uses. This is also known as a *Graudfathered Use*.

Open Space An area set aside or reserved for public or private use with very few improvements Types of open space include

- Golf Courses
- Agricultural Land
- Parks
- Greenbelts
- Nature Preserves

In many cases, land designated as open space lies within the 100-year flood zone, has sensitive environmental features such as wetlands or aquifer recharge features such as caves and fault lines, or has unstable slopes

Overlay A set of zoning requirements that is applied to an area that may place further development restrictions on a zoning district. Development in an overlay district must conform to the base district as well as the overlay zoning requirements.

East Riverside/Oltorf Combined Neighborhood Plan

Pedestrian-Scaled Development designed so a person can comfortably walk from one location to another, encourages strolling, window-shopping, and other pedestrian activities, provides a mix of commercial and civic uses (offices, a mix of different retail types, libraries and other government and social service outlets), and provides visually interesting and useful details such as

- Public clocks
- Benches
- Public art such as murals and sculptures
- Shade structures such as canopies and covered walkways
- Decorative water fountains
- Drinking fountains
- Textured pavement such as bricks or cobblestones
- Shade trees
- Interesting light poles
- I tash bins
- Transit system maps
- Covered transit stops
- Street-level retail with storefront windows

Planning The process of setting development goals and policy, gathering and evaluating information, and developing alternatives for future actions based on the evaluation of the information

Redevelopment The conversion of a building or project from an old use to a new one Examples are the conversions of old warehouses to bars or coffee shops or converting an old industrial complex into a shopping center like the Quarry Market in San Antonio. It is also known as *Adaptive Reuse*

Rezone To change the zoning classification of particular lots or parcels of land

Setbacks The minimum distance between the building and any lot line

Small Lot Amnesty The ability of a property owner to request a building permit without submitting a subdivision application to construct a single family home that will have sixty-five percent impervious cover on a 2,500 square foot lot. Small lot amnesty is applied when the lot in question is neither a legal nor a grandfathered lot and does not meet the current minimum standards of the base zoning district where it is located. Small lot amnesty is limited to areas with adopted neighborhood plans where it is permitted by the plan.

Streetscape The space between the buildings on either side of a street that defines its <u>character</u>. The clements of a streetscape include

East Riverside/Oltorf Combined Neighborhood Plan

- Building Frontage/Facade
- Landscaping (trees, yards, bushes, plantings, etc.)
- Sidewalks
- Street Paving
- Street Furniture (benches, kiosks, trash receptacles, fountains, ctc)
- Signs
- Awnings
- Street Lighting

Urban Home A substandard or nonconforming lot of 3,500 sq ft or larger. An urban home is required for a substandard corner lot. It is permitted only in areas with adopted neighborhood plans that specifically permit them. To build a house on a lot this size outside of an adopted neighborhood plan area requires a variance.

Watershed A relatively large area of land that drains water into a river, creek or into an aquifer (an underground reservoir or lake). In Central Texas, water draining into an aquifer usually flows into recharge features such as caves or fractures in the ground.

Zoning The method used by cities to promote the compatibility of land uses by dividing tracts of land within the city into different districts or zones. Zoning ensures that a factory is not located in the middle of a residential neighborhood or that a bar is not located next to an elementary school

* * *DRAF1* * * East Riverside/Oltorf Combined Neighborhood Plan

Appendix K

PLAN ADOPTION ORDINANCE

I

1. 2.50° + 1.4 ° +