









Neighborhood Meeting 2021 PRESEASON MEETING

AGENDA

- Schedule
- General Timeline
- Parking & Mobility Overview
- Austin Police Department
- Capital Metro
- Corridor Program Office
- Communications





COORDINATION

- Corridor Program Office
- Austin Center for Events
- Austin Police Department Special Events
- Austin Fire Department Special Events
- Austin Transportation Department Special Events
- Capital Metro
- Transportation Network Companies (Rideshare)
- Micro/Active Mobility
- Redline Parkway Initiative
- The Domain
- Private Developers
- Austin FC Consultants
- Pavemint



SITE PLAN



SCHEDULE

DATE	OPPONENT/EVENT	TIME (CDT)	τv
Sat., June 12	Q2 Stadium Event Preview (STM)	2:00pm	
Wed., June 16	USWNT v Nigeria	8:00pm	ESPN (National)
Sat., June 19	SAN JOSE EARTHQUAKES	8:00pm	UniMás (National)
Sati, Julie 15	Presented by Q2	о.оории	Omivias (National)
Sun., June 27	COLUMBUS CREW SC	7:00pm	FS1 (National)
Thurs., July 1	PORTLAND TIMBERS	8:30pm	Regional TBD
Wed., July 7	LOS ANGELES FC	8:00pm	Regional TBD
Thu., July 22	SEATTLE SOUNDERS	8:30pm	ESPN (National)
Thu., July 29	Gold Cup Semi-Final	6:30pm	TBD
Sat., July 31	COLORADO RAPIDS	8:00pm	Regional TBD
Wed Aug 4	HOUSTON DYNAMO	8:00pm	Regional TBD
Wed., Aug. 4	Heineken Rivalry Week	олоории	negional TDD
Wed., Aug. 18	VANCOUVER WHITECAPS FC	8:00pm	Regional TBD
Sat., Aug. 21	PORTLAND TIMBERS	8:00pm	Regional TBD
Sun., Aug. 29	FC DALLAS	7:00pm	FS1 (National)
Wed., Sept. 15	LOS ANGELES FC	8:00pm	Regional TBD
Sat., Sept. 18	SAN JOSE EARTHQUAKES	8:00pm	Regional TBD
Sun., Sept. 26	LA GALAXY	TBD	ESPN (National)
Sat., Oct. 2	REAL SALT LAKE	2:30pm	UniMás (National)
Sat., Oct. 16	MINNESOTA UNITED FC	8:00pm	Regional TBD
Sun., Oct. 24	HOUSTON DYNAMO	3:00pm	ESPN (National)
Wed., Nov. 3	SPORTING KANSAS CITY	8:00pm	Regional TBD



GENERALTIMELINE

STANDARD 8PM		From Match Start
Broadmoor Shuttle Begins	4:30 AM	15.5 hours
Kramer Shuttle Begins	8:00 AM	12 hours
Ticket HQ Opens (Staff Entry)	8:00 AM	12 hours
Verde Store Opens	10:00 AM	10 hours
TCP Set Up Begins	12:00 PM	8 hours
TCP Set Up Completed	1:00 PM	7 hours
Pre Event Food Deliveries (Loading Dock)	2:00 PM	6 hours
UT PRC Shuttles Staged	2:00 PM	6 hours
UT PRC Lot Opens	2:30 PM	5.5 hours
Onsite Lots Cleared	3:00 PM	5 hours
TCP Managed	4:00 PM	4 hours
Parking Lots Open	4:00 PM	4 hours
Command Post Opens	4:00 PM	4 hours
Activations Open	4:00 PM	4 hours
Beer Hall Opens	4:00 PM	4 hours
Austin FC Players Arrive (100')	6:20 PM	100 minutes
Visiting Bus Arrives (90')	6:30 PM	1.5 hours
Gates Open	6:30 PM	1.5 hours
Match Start	8:00 PM	
CapMetro 803s Line West Road	9:00 PM	Halftime
Staff Shuttles Line up on West Road	9:00 PM	Halftime
End of Match	10:00 PM	2 hours
Suites Close	10:30 PM	2.5 hours
Lexus Club Closes	10:30 PM	2.5 hours
Field Club Closes	11:00 PM	3 hours
CMC Closes	TBD	
Beer Hall Closes	TBD	
TCP Pickup Begins	11:30 PM	3.5 hours
Final Kramer Shuttle	12:00 AM	4 hours
Final Broadmoor Shuttle	12:00 AM	4 hours
TCP Pickup Completed	12:30 AM	4.5 hours
Final UT PRC Shuttle	4:00 AM	6 hours

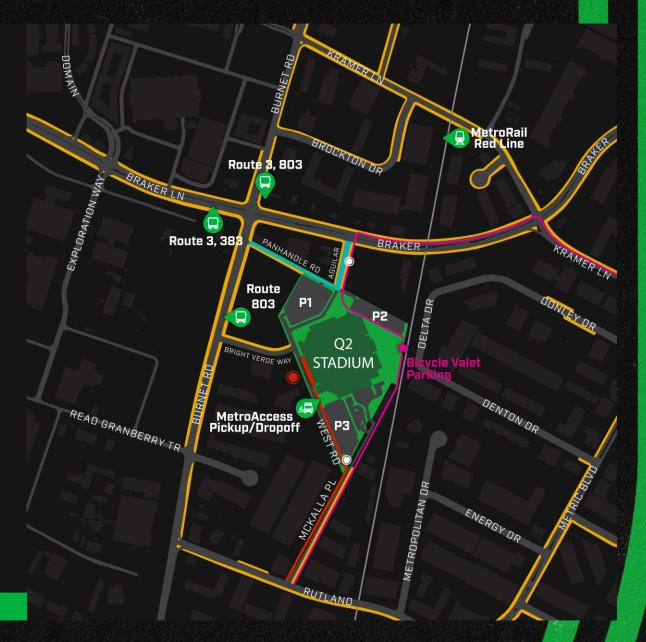
https://www.austinfc.com/stadium/q2stadiummobility

MOBILITY OPTIONS

GETTING TO Q2 STADIUM

- CapMetro Transit Service
- Walking Routes
- Bicycle and Micromobility Route
- Bicycle and Micromobility Parking
- Private Shuttle Drop Off Area
- Rideshare, Taxi,
- Limousine, and Dropoff Zone
 (No End of Event Pick Up)
- Micro Mobility Drop
- P1 North Lot
- P2 East Lot
- P3 Southwest Lot







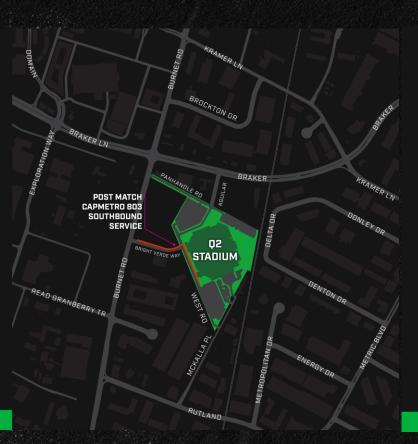
MOBILITY OVERVIEW

CAPMETRO BUS PICKUP LEAVING Q2 STADIUM

CapMetro 803 Southbound service is available along Bright Verde Way and West Road. Loading will begin at the front bus on Bright Verde Way nearest to Burnet Road.







RIDESHARE PICKUP LEAVING Q2 STADIUM

 Rideshare pick up is located
 North at Brockton Drive or South at Rutland.



Ω2

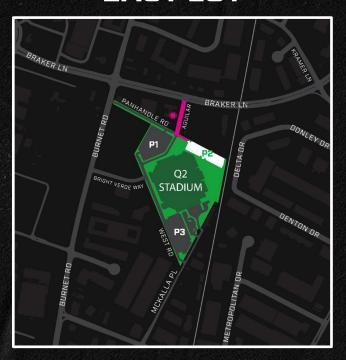


MOBILITY OVERVIEW

NORTH LOT



EAST LOT



SOUTHWEST LOT





APD

- APD Officers will be at major intersections surrounding the stadium; controlling pedestrian and vehicular traffic
- Unified Command Post will have access to cameras at main thoroughfares and can observe pedestrian and vehicular travel, and make changes if necessary
- Officers will be dedicated to the neighborhoods to assist with any parking or stadium related issues
- Q2, APD, EMS and AFD have all collaborated in routine and emergency planning at Q2 Stadium.
- Officers working the stadium will have direct communication with sector patrol area should additional APD resources be needed





Austin FC Service Plan

Public Meeting June 8, 2021

Soccer Is Easier to Serve with Transit

- Matches last 115 minutes
- Defined end time

Estimated Ridership

	15% Transit Mode Split
	Gameday Transit Riders
MetroRapid 803	1,200
Route 3	500
Route 383	500
MetroRail	1,000

Note:

These are one-way trips /
For Example, total Rapid ridership
equals 2,400

Route 3 riders may use MetroRapid

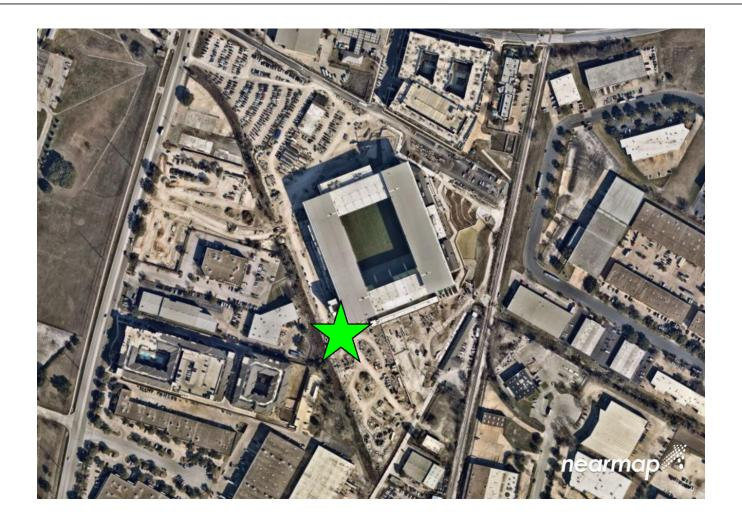


MetroAccess



MetroAccess Pickup & Drop Off Location

 Dedicated location at southwest entrance to Q2 Stadium



MetroRapid & MetroBus

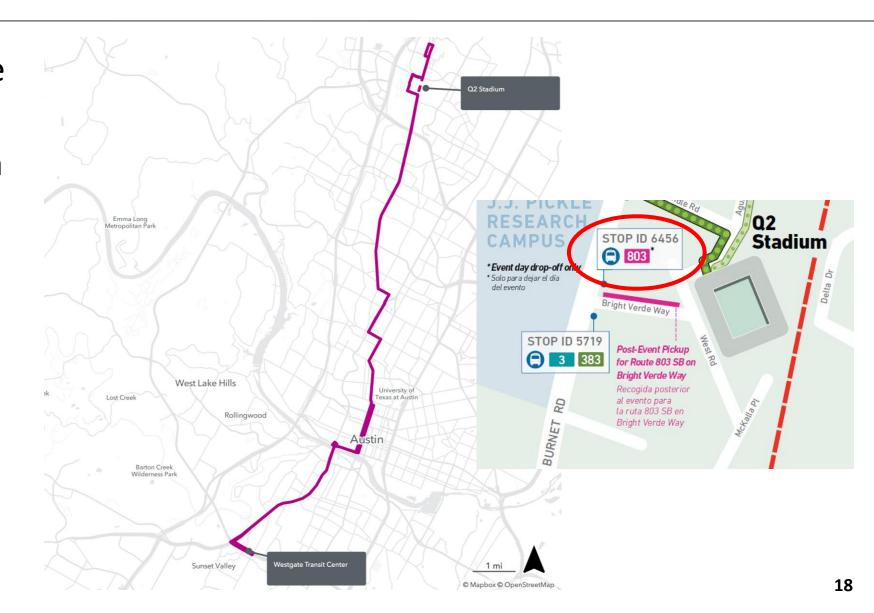


Bus Stops near Q2 Stadium



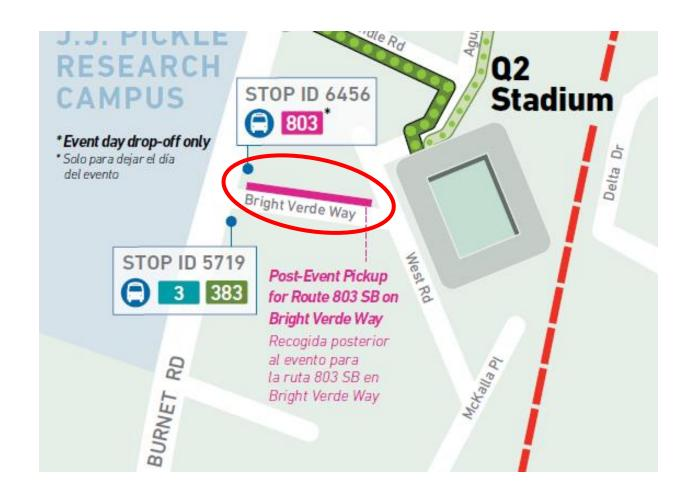
MetroRapid 803 – Pre-Event

- Minimum 10-minute frequency
- Northbound trips on detour
- Drop off at temporary stop on Burnet (ID 6456)



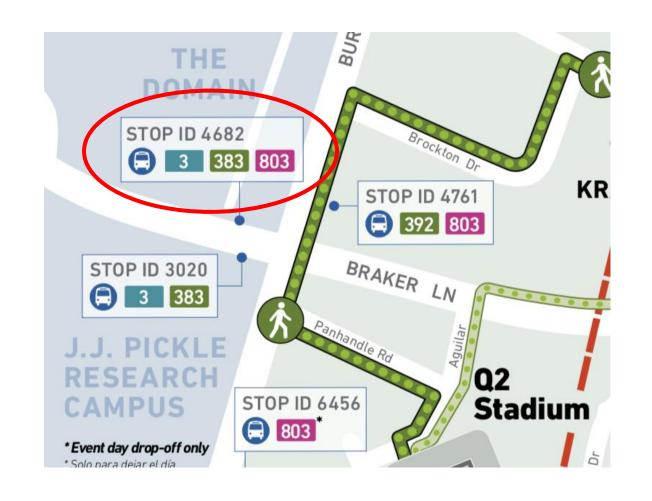
MetroRapid 803 – Post Event

- Southbound
 MetroRapid vehicles
 will line up on Bright
 Verde Way
- Depart when full



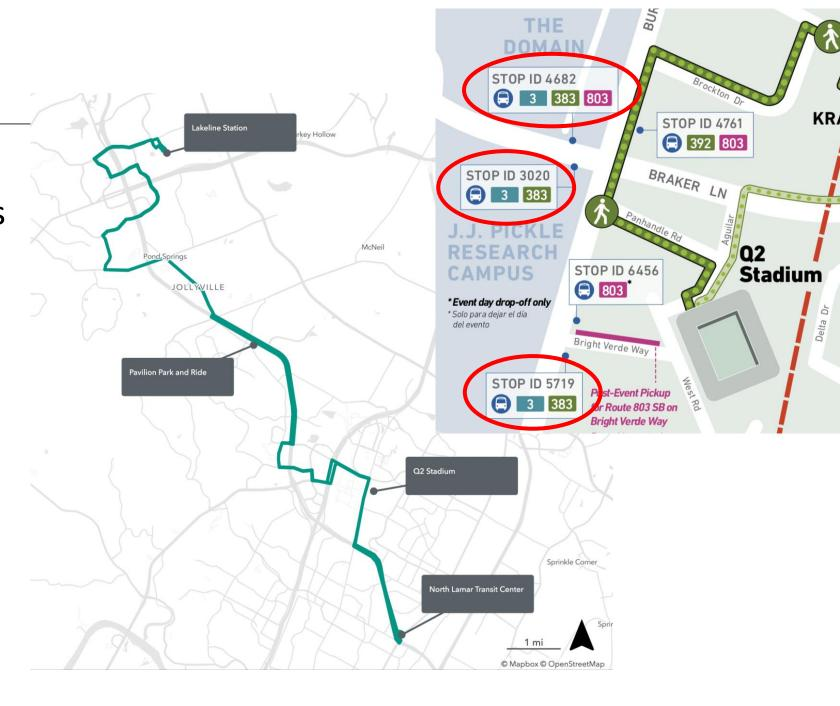
What If Someone Wants to Leave Early?

- Minimum 10-minute frequency
- Southbound MetroRapid Station on northwest corner Braker/Burnet (ID 4682)



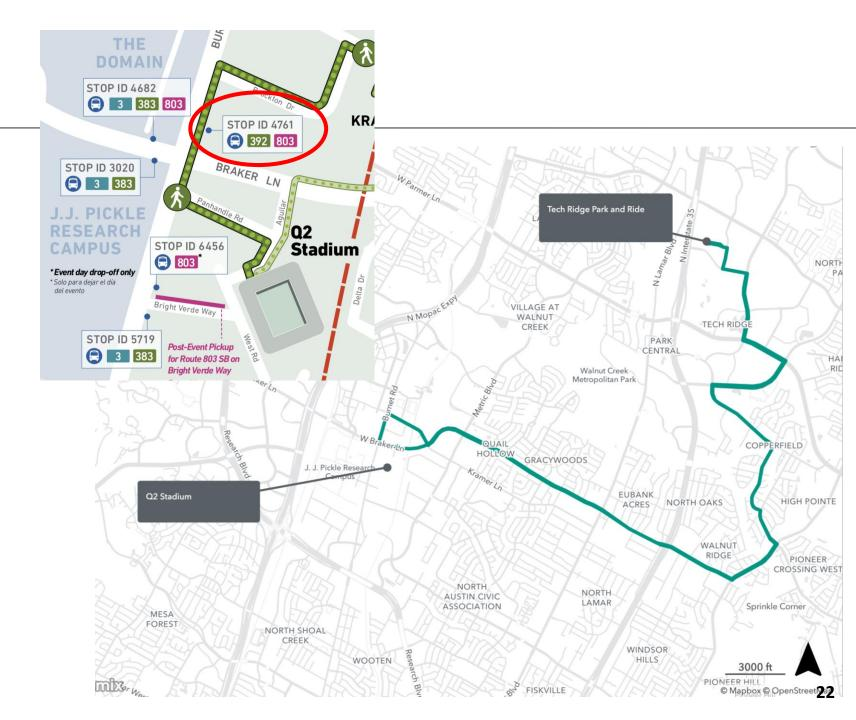
Route 383

- Increase frequency to every 15 minutes from every 30 minutes between NLTC & Pavilion P&R
- Buses pick-up and drop-off on Burnet
 & Braker



Route 392

- Increase frequency to every 20 minutes from every 40 minutes
- Drop off and Pick up at northwest corner of Burnet



MetroRail



Additional MetroRail Service

- Regular rail service prior to event
- Additional trains begin departing 30 minutes after event is over



Weekdays – Event Day

WEEKDAYS Días entre semana

Weekday •	Southb	ound																				Día	s entre s	semana	• hacia	el sur
Leander	5:41	6:09	6:41	7:08	7:34	8:06	8:27	9:11	_	_	_	_	_	2:35	3:19	4:28	5:36	6:07	6:40	7:12	_	_	_	_	_	_
Lakeline	5:58	6:26	6:58	7:25	7:51	8:23	8:44	9:28	10:30	11:20	_	1:18	2:19	2:52	3:36	4:45	5:53	6:26	6:59	7:31	_	_	_	_	_	_
Howard	6:09	6:37	7:09	7:36	8:02	8:34	8:57	9:39	10:41	11:31	12:29	1:29	2:30	3:03	3:49	4:56	6:04	6:37	7:10	7:42	_	_	_	_	_	_
Kramer	6:15	6:43	7:15	7:42	8:08	8:40	9:03	9:45	10:47	11:37	12:35	1:35	2:36	3:09	3:55	5:02	6:10	6:43	7:16	7:48	10:15	10:35	10:55	11:15	11:35	12:05
Crestview	6:23	6:51	7:23	7:50	8:16	8:48	9:11	9:53	10:55	11:45	12:43	1:43	2:44	3:17	4:03	5:10	6:18	_	_	_	10:22	10:42	11:02	11:22	11:42	12:12
Highland	6:25	6:53	7:25	7:52	8:18	8:50	9:13	9:55	10:57	11:47	12:45	1:45	2:46	3:19	4:05	5:12	6:20	_	_	_	10:25	10:45	11:05	11:25	11:45	12:15
MLK	6:32	7:00	7:32	8:00	8:25	8:57	9:20	10:02	11:04	11:54	12:52	1:52	2:53	3:26	4:12	5:19	6:27	_	_	_	10:32	10:52	11:12	11:32	11:52	12:22
Plaza Saltillo	6:39	7:07	7:39	8:07	8:32	9:04	9:26	10:09	11:11	12:01	12:59	1:59	3:00	3:32	4:19	5:25	6:33	_	_	_	10:39	10:59	11:19	11:39	11:59	12:29
Downtown	6:43	7:11	7:43	8:11	8:36	9:08	9:30	10:13	11:15	12:05	1:03	2:03	3:04	3:36	4:23	5:29	6:37	_	_	_	10:42	11:02	11:22	11:42	12:02	12:32

Weekday •	Northb	ound																		Día	as entre s	semana	• hacia e	l norte
Downtown	6:57	7:22	7:50	8:23	8:46	9:17	9:52	10:20	11:22	12:20	1:20	2:09	3:16	4:02	4:35	5:09	5:43	6:17	6:49	7:20	_	_	_	_
Plaza Saltillo	7:01	7:26	7:54	8:27	8:50	9:21	9:56	10:24	11:26	12:24	1:24	2:13	3:20	4:06	4:39	5:13	5:47	6:21	6:53	7:24	_	_	_	_
MLK	7:09	7:35	8:00	8:34	8:57	9:28	10:02	10:30	11:32	12:30	1:30	2:19	3:26	4:12	4:45	5:19	5:53	6:27	6:59	7:30	_	_	_	_
Highland	7:16	7:42	8:07	8:41	9:04	9:35	10:09	10:37	11:39	12:37	1:37	2:26	3:33	4:19	4:52	5:26	6:00	6:34	7:06	7:37	_	_	_	_
Crestview	7:18	7:44	8:09	8:43	9:06	9:37	10:11	10:39	11:41	12:39	1:39	2:28	3:35	4:21	4:54	5:28	6:02	6:36	7:08	7:39	_	_	_	_
Kramer	7:30	7:54	8:24	8:51	9:14	9:45	10:19	10:47	11:49	12:47	1:47	2:36	3:43	4:29	5:02	5:36	6:10	6:44	7:16	7:47	10:15	10:45	11:15	11:45
Howard	7:40	8:00	8:34	8:57	_	9:51	_	10:53	11:55	12:53	1:53	2:42	3:49	4:35	5:08	5:42	6:17	6:50	7:22	7:53	10:22	10:52	11:22	11:52
Lakeline	7:54	_	8:47	9:08	_	10:02	_	11:04	_	1:04	2:05	2:55	4:01	4:48	5:19	5:56	6:29	7:02	7:34	8:04	10:37	11:07	11:37	12:07
Leander	8:11	_	9:04	_	_	_	_	_	_	_	2:22	3:12	4:18	5:05	5:36	6:13	6:46	7:19	7:51	8:21	10:54	11:24	11:54	12:24

BOLD NUMERALS INDICATE PM TIMES
 NÚMEROS OSCUROS INDICAN TIEMPOS PM



Saturday – Event Day



SATURDAY sábado

Saturday • 9	Southb	ound																						sábado	• hacia	el sur
Leander	_	10:20	10:55	11:30	12:05	12:40	1:15	1:50	2:25	3:00	3:35	4:10	_	_	5:03	5:30	6:00	6:30	7:00	7:30	_	_	_	_	_	_
Lakeline	_	10:37	11:12	11:47	12:22	12:57	1:32	2:07	2:42	3:17	3:52	4:27	_	5:00	5:20	5:47	6:17	6:47	7:17	7:47	_	_	_	_	_	_
Howard	10:15	10:50	11:25	12:00	12:35	1:10	1:45	2:20	2:55	3:30	4:05	4:40	5:00	5:13	5:33	6:00	6:30	7:00	7:30	8:00	_	_	_	_	_	_
Kramer	10:22	10:57	11:32	12:07	12:42	1:17	1:52	2:27	3:02	3:37	4:12	4:47	5:07	5:20	5:40	6:07	6:37	7:07	7:37	8:07	10:15	10:35	10:55	11:15	11:35	12:05
Crestview	10:29	11:04	11:39	12:14	12:49	1:24	1:59	2:34	3:09	3:44	4:19	4:54	_	_	_	_	_	_	_	_	10:22	10:42	11:02	11:22	11:42	12:12
Highland	10:32	11:07	11:42	12:17	12:52	1:27	2:02	2:37	3:12	3:47	4:22	4:57	_	_	_	_	_	_	_	_	10:25	10:45	11:05	11:25	11:45	12:15
MLK	10:39	11:14	11:49	12:24	12:59	1:34	2:09	2:44	3:19	3:54	4:29	5:04	_	_	_	_	_	_	_	_	10:32	10:52	11:12	11:32	11:52	12:22
Plaza Saltillo	10:46	11:21	11:56	12:31	1:06	1:41	2:16	2:51	3:26	4:01	4:36	5:11	_	_	_	_	_	_	_	_	10:39	10:59	11:19	11:39	11:59	12:29
Downtown	10:49	11:24	11:59	12:34	1:09	1:44	2:19	2:54	3:29	4:04	4:39	5:14	_	_	_	_	_	_	_	_	10:42	11:02	11:22	11:42	12:02	12:32

Saturday • I	Northb	Saturday • Northbound sábado • hacia el n															norte										
Downtown	9:53	10:28	11:03	11:38	12:13	12:48	1:23	1:58	2:33	3:08	3:43	4:18	5:00	5:20	5:40	6:00	6:20	6:40	7:00	7:20	7:40	_	_	_	_	11:53	12:28
Plaza Saltillo	9:56	10:31	11:06	11:41	12:16	12:51	1:26	2:01	2:36	3:11	3:46	4:21	5:03	5:23	5:43	6:03	6:23	6:43	7:03	7:23	7:43	_	_	_	_	11:56	12:31
MLK	10:03	10:38	11:13	11:48	12:23	12:58	1:33	2:08	2:43	3:18	3:53	4:28	5:10	5:30	5:50	6:10	6:30	6:50	7:10	7:30	7:50	_	_	_	_	12:03	12:38
Highland	10:10	10:45	11:20	11:55	12:30	1:05	1:40	2:15	2:50	3:25	4:00	4:35	5:17	5:37	5:57	6:17	6:37	6:57	7:17	7:37	7:57	_	_	_	_	12:10	12:45
Crestview	10:13	10:48	11:23	11:58	12:33	1:08	1:43	2:18	2:53	3:28	4:03	4:38	5:20	5:40	6:00	6:20	6:40	7:00	7:20	7:40	8:00	_	_	_	_	12:13	12:48
Kramer	10:20	10:55	11:30	12:05	12:40	1:15	1:50	2:25	3:00	3:35	4:10	4:45	5:27	5:47	6:07	6:27	6:47	7:07	7:27	7:47	8:07	10:15	10:45	11:15	11:45	12:20	12:55
Howard	10:27	11:02	11:37	12:12	12:47	1:22	1:57	2:32	3:07	3:42	4:17	4:52	_	_	_	_	_	_	_	_	_	10:22	10:52	11:22	11:52	12:27	1:02
Lakeline	10:42	11:17	11:52	12:27	1:02	1:37	2:12	2:47	3:22	3:57	4:32	_	_	_	_	_	_	_	_	_	_	10:37	11:07	11:37	12:07	12:42	1:17
Leander	10:59	11:34	12:09	12:44	1:19	1:54	2:29	3:04	3:39	4:14	_	_	_	_	_	_	_	_	_	_	_	10:54	11:24	11:54	12:24	12:59	1:34







BURNET ROAD CORRIDOR

City of Austin

Presenter: Rebecca Hickey

1. North Lamar Boulevard (US HWY. 183 TO HOWARD LN.) Austin Texas gov/North Lamar

AustinTexas.gov/NorthLamar NorthLamar@AustinTexas.gov

2. Burnet Road

(KOENIG LN. TO MOPAC EXPY.) AustinTexas.gov/Burnet Burnet@AustinTexas.gov

3. East Riverside Drive

(N. LAMAR BLVD. TO US HWY. 183) AustinTexas.gov/AirportBlvd AirportCorridor@AustinTexas.gov

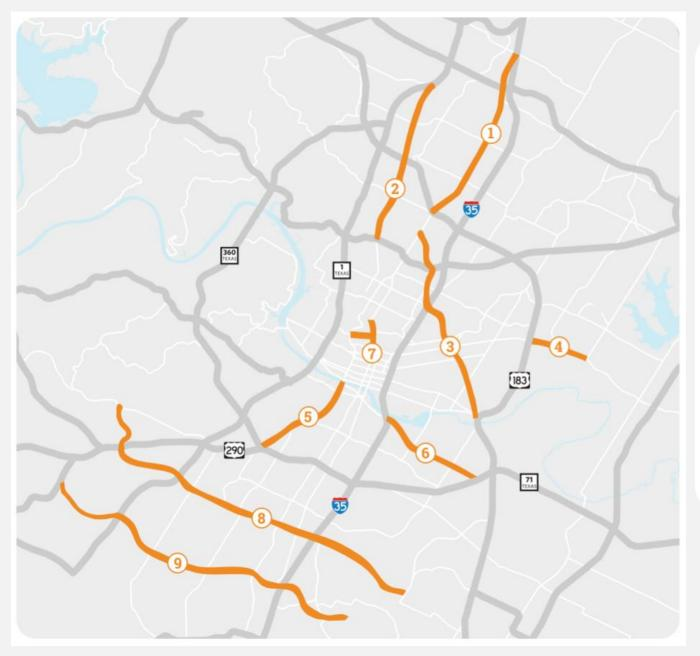
4. East Riverside Drive

(US HWY. 183 TO DECKER LN.) AustinTexas.gov/EMLK EMLK@AustinTexas.gov

5. East Riverside Drive

(RIVERSIDE DR. TO BEN WHITE BLVD./US HWY. 290 WEST) AustinTexas.gov/SouthLamar SouthLamar@AustinTexas.gov

2016 Mobility Bond provides \$482 million for improvements to Austin corridors.



6. East Riverside Drive

(I-35 TO SH 71)

AustinTexas.gov/Riverside RiversideCorridor@AustinTexas.go

7. Guadalupe Street

(MLK JR. BLVD. TO W. 29TH ST.)

AustinTexas.gov/GuadalupeStreet GuadalupeStreet@AustinTexas.gov

8. William Cannon Drive

(SOUTHWEST PKWY. TO MCKINNEY FALLS PKWY.)

AustinTexas.gov/WilliamCannon WilliamCannon@AustinTexas.go

9. Slaughter Lane

(FM 1826 TO VERTEX BLVD.)

AustinTexas.gov/SlaughterLane SlaughterLane@AustinTexas.gov

Each corridor has a dedicated team. Visit the websites for more information and contact your corridor team at the emails above.



CORRIDOR CONSTRUCTION

At, and near, the Burnet Road/Braker Lane

Bicycle & Pedestrian Improvements:

- **Timeline:** Late February June 2021
- Address gaps in sidewalk network
- Expand ramps at the intersection
- Ensure ADA compliance and connections

Roadway Improvements (Bright Verde Way to MoPac Expressway):

- **Estimated timeline:** Beginning in 2023
- Upgrading drainage to a closed system
- Adding left-turn lanes at the intersections
- Upgrading traffic signals



SIDEWALK IMPROVEMENTS



INSTALLATION ON





AustinTexas.gov/Burnet

THANK YOU

Rebecca Hickey



512-974-9714



Burnet@AustinTexas.gov



COMMUNICATIONS

24/7

• neighbors@austinfc.com

EVENT DAY

• Phone: (512) 855-1930

• Text: 35-ASK-VERDE (35-275-83733)

• 311

MISC

- (e)Mailing List
- Preseason Mailer

WEBSITES

- https://www.austinfc.com/stadium
- www.austintexas.gov/Q2Stadium
- www.austintexas.gov/ace

