

#### **TEMPO 2015** AIPP Project

Site-specific, short-term artwork or time-based performances in designated areas of Austin, including parkland spaces, libraries, streets and bridges, right-of-way, and other sites to be determined.

#### Artist Information Meeting March 26, 2015





Art in Public Places | Cultural Arts Division | Economic Development Department

www.austincreates.com



## **TEMPO 2015**



## **Artist Information Meeting**

## <u>Welcome</u>

Anna Bradley, Art in Public Places Coordinator

## **Opportunity Overview**

Program History Project Summary & Eligibility Intent and Goals Budget and Insurance Artwork Opportunities Schedule

## **Application Process**

Letter of Interest with narrative of proposal; Sketches or renderings with site location; Materials list; Proposed budget; Exhibition schedule; Portfolio; Resume; References. 2013/14 was the second iteration of the temporary public art program. The first year was in conjunction with Texas Biennial in 2009. A total of 18 temporary project have been funded through AIPP.

Art in Public Places (AIPP), working with Parks and Recreation Department (PARD), pre-selected 29 parks for artwork interventions. The TEMPO program specifically stayed out of down town parks to focused on areas that had previously not had any public art opportunities.

AIPP launched a Request for Proposals from April to June, 2013. Each artist or team submitted a letter of interest/conceptual narrative, proposed artwork sketches or renderings, exact site location, duration of the project, materials, budges, 10 images of past work, a resume and references.

The AIPP Panel convened working group to serve as the Selection Panel. That panel recommend **11 projects** out of 42 proposals. A complete list of the awarded projects can be found at <u>www.austintexas.gov/tempo</u>. AIPP commissioned videographer David Lovas to create short videos for each project. The opening reception for the exhibition was held at Plaza Saltillo under artist **Jessica Braun's** canopy of brightly colored pennant flags entitled **Festoon**, which coincided with the first weekend of the East Austin Studio Tours, 2013.



The closing reception for the exhibition was held in Gaines Creek Park at sunset with artist **Autumn Ewalt's** 1000 programed L.E.D. lights depicting fire flies' mating rituals entitled *i see you/you see me* in May of

2014.



The City of Austin's Art in Public Places (AIPP) program of the Cultural Arts Division, Economic Development Department, seeks proposals from professional visual artists or artist teams to design, fabricate, and install site-specific, short-term artwork or time-based performances in designated areas of Austin, including parkland spaces, libraries, streets and bridges, right-of-way, and other sites to be determined.

The intent for the temporary public art is to cultivate curiosity, spark imagination, and engage the community in a meaningful dialogue about public art and foster work by local artists and cultivate tourism.

The City of Austin requests proposals from professional artists and designers who live and work in **Williamson, Travis, Bastrop, Caldwell, Hays, Burnet, and Blanco** counties are eligible to apply. Multiple commissions will be awarded. The budget for artwork ranges from \$3,000 to \$10,000 for each commissioned art work.



Giant Mushroom Forest Bill Davenport 2009 Styrofoam, metal lath, concrete, paint Auditorium Shores \$6,000.00 Public Art Network Year in Review 2010 Award Recipient The goal of the Art in Public Places Program is to commission works of art and art projects of redeeming quality that advance the public's understanding of visual art and enhance the aesthetic quality of public places.

Temporary public art plays an important role in attracting new and emerging artist to participate in the city's public art program, enriches the civic dialogue, engages public space in a unique way and cultivate tourism around the artist in Austin.

The TEMPO program allows the artist to explore a range of themes suitable for the outdoor environment and provide the opportunity for innovative, thoughtprovoking artwork that impacts the way people experience their environment.



Homeland Security Ken Little 2009 Wooden fence posts, paint Butler Park \$6,000.00

- > Expose citizens to contemporary artworks by local artists;
- Foster engagement between artist, artwork and the community;
- Link artists with resources and city assistance to develop skills and experience;
- Facilitate public discussion, civic dialogue, and collaborative partnering for programming;
- Promote new interest and increased participation in, and focus on, public art;
- > Cultivate tourism activity around the arts in Austin.

#### <u>Budget</u>

The funds for this project are derived from the Hotel Occupancy Tax.

#### A minimum amount of \$3000 and a maximum amount of \$10,000 is available for each public art project.

Though multiple commissions will be awarded, there is no set number of commissions.

The selected artist(s) will be responsible for:

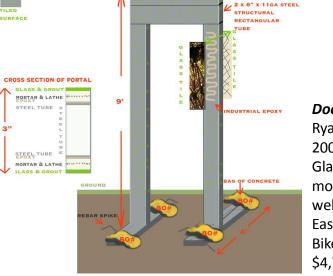
- Budget
- Site location
- o Exhibition Schedule
- o Design
- o Fabrication
- o Installation
- o Permitting
- o Travel
- o Insurance
- Landscaping
- Site Restoration

#### **Insurance**

Insurance that will be required of all commissioned artists includes **general liability and auto liability** 

- approximate cost of both for 3-D installed work: \$400-\$600;
- approximate cost for both for time-based work/performance: \$400-\$500

If any subcontractors are hired by a commissioned artist, these coverage's, as well as workers' compensation insurance, will also be required of the subcontractors. More detailed information on City of Austin insurance requirements can be found online at: http://austintexas.gov/department/aipp-resources.



Door/Not Door Ryah Christensen 2009 Glass and ceramic mosaic, concrete on welded steel structure East Side Hike and Bike Trail \$4,735.00

#### **TEMPO Budget Example**

A sample budget sheet can be found online at: <u>http://austintexas.gov/department/aipp-resources</u>.

STUDIO OVERHEAD:	SITE PREPARATION:
Studio rental for fabrication time	Landscaping, irrigation
Other expense	Excavation
	Electrical modification
FABRICATION COSTS:	Test drilling
Total materials	Water work
Total labor	Mechanical devices
	Site restoration
PROFESSIONAL SERVICES:	
If applicable, drawings must be signed and sealed by a	LIGHTING:
professional registered to practice in the State of Texas.	Designer fee
Architect (CAD/services)	Fixtures
Structural Engineer	Bulbs
Electrical Engineer	
Other	SITE RESTORATION:
	Landscaping
INSTALLATION COSTS:	Tool rental
Labor	
Scaffolding	OTHER RELATED COSTS:
Equipment	Other
Traffic barriers	
Storage facility rentals	
Other	CONTINGENCY:
	(typically 5 – 10 % of the project budget) Amount
TRANSPORTATION:	
Materials to fabrication site	ARTIST'S FEE:
Artwork to installation site	
Other	(typically 15 - 20 % of the project budget) Amount
INSURANCE:	GRAND TOTAL:

Amount

General liability, auto, workers comp (Approx. \$500) Amount

#### TEMPO Artwork Opportunities: Overview and Evaluation Criteria

- Artists may select from a pre-approved list of Cityowned sites listed below or other City-owned sites, as approved by City staff. A preliminary list of suggested sites is listed; however each proposal must be approved by each department for concept, placement, duration, safety, durability, and materials.
- Artwork must not impede traffic, pedestrian right of way, safety, line of sight, normal business operations, or any other potentially hazardous conditions.
- The majority of the **artwork proposals are intended for exterior environments**, with the exception of an interior airport location, and must be low maintenance, durable, and safe for a public setting.
- **Each proposal should respond to the site** and, if applicable, respond to the department's mission and goals.
- Artists will be responsible for any installation and removal after the artwork has been de-installed or lifespan concluded. The artist is also responsible for site restoration and repair of premises or artwork during exhibition.
- Site-specific, short-term artwork or time based performances may be installed according to the timeline indicated by the artist(s) within the exhibition dates, and the concept should take various factors into consideration, including durability of materials, appropriateness to the site, safety, neighborhood, and stakeholder input, etc.
- Dates of exhibition, installation, or time-based piece will be in the timeframe of **July to December 2015**.



#### **Bait Box**, Buster Graybill 2009 Cast bronze, welded steel, paint and decal East Side Hike and Bike Trail Near Boat Launch 8,000.00

Public Art Network Year in Review 2010 Award Recipient

#### **Evaluation Criteria:**

- Artistic merit;
- Responsiveness to the physical and cultural context of the site;
- Ability to foster engagement and/or interaction by those encountering the work;
- Attention to safety and appropriate choice of materials;
- Completeness of application.

### Manchaca Library

5500 Manchaca Rd Austin, TX 78745



The library is a cornerstone of the Civic Center at **Stassney and Manchaca**. Beyond books, the library is a gathering place with public art that celebrates South Austin and enhances the pedestrian environment.

One of the goals of public art for this site is to encourage the community to reimagine what public space could look like, leading to programming and more permanent changes.

More information on the South Austin Combined Neighborhood Plan can be found at <u>ftp://ftp.ci.austin.tx.us/npzd/Austingo/SACNP\_FINAL.pdf</u>, (see p. 81-86 and 131).

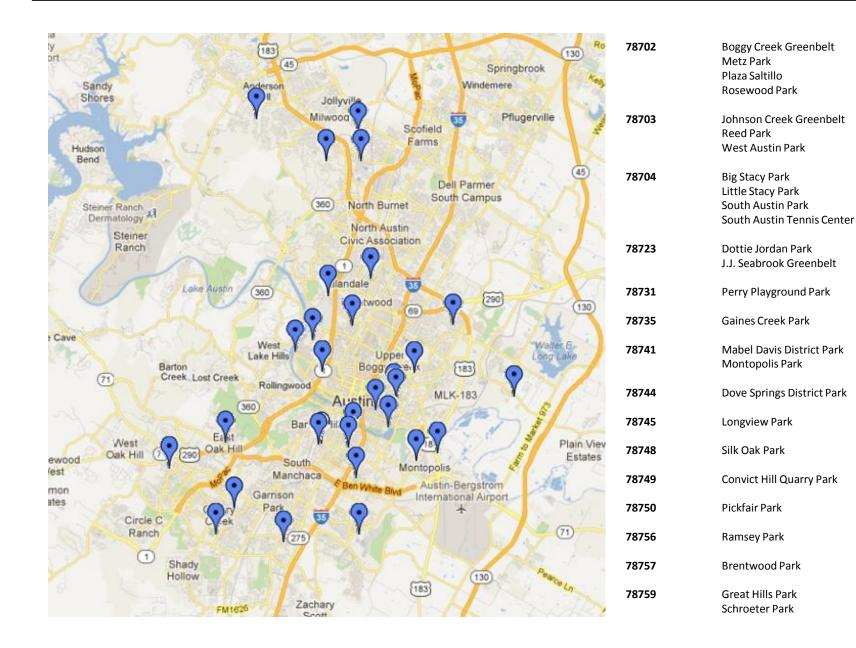


#### **Austin Animal Center**

7201 Levander Loop Bldg A Austin, TX 78721 Austin Animal Center runs the largest no-kill animal shelter in the United States, providing shelter to more than 18,000 animals each year and animal protection services to all of Austin and Travis County. The Austin Animal Center is an openintake facility where lost and surrendered animals from all of Travis County in need of shelter are accepted regardless of age, health, species or breed. The goal of the Austin Animal Center is to place all adoptable animals in forever homes.



#### **TEMPO Artwork Opportunities: Parklands**



## **Brentwood Park**

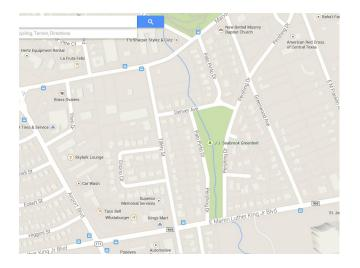
6710 Arroyo Seco Austin, TX 78757



## J.J. Seabrook Greenbelt

Austin, TX 78723






## **Austin-Bergstrom International Airport**

3600 Presidential Blvd Austin, TX 78719

• Ticketing level, above baggage claim





## **Austin-Bergstrom International Airport**

3600 Presidential Blvd Austin, TX 78719






## **Colony Park**

208 acres slated for a Master Plan development, just north of Loyola Lane between Johnny Morris Road and Decker Lane

http://austintexas.gov/department/colony-park

The City of Austin is partnering with community members in and around the Colony Park neighborhood to plant the seeds of change for a more complete community in this part of Austin. By working together, we can create an overall vision for 208 acres of publicly-owned Texas blackland prairie and 93 acres of parkland, transforming it into a community complete with vibrant opportunities to live, shop, work and play.



## **Household Hazardous Waste Facilities**

2514 Business Center Drive, Austin TX 78744





Austin Resource Recovery provides a wide range of services designed to transform waste into resources while keeping our community clean. Our goal is to reach Zero Waste by 2040, which means reducing the amount of trash sent to landfills by 90 percent.

#### http://austintexas.gov/zerowaste


## **City of Austin FM 812 Landfill**

10108 FM 812, Austin TX 78719



#### TEMPO Artwork Opportunities: Watershed Department rain gauges

The City of Austin has a number of gauges that measure the water level of Austin's creeks. Watershed Protection Department protects lives, property and the environment of our community by reducing the impact of flood, erosion and water pollution. <u>http://www.austintexas.gov/department/watershed-protection</u>



A typical rain gauge

The City has a complete list of rain gauge locations at <u>http://www.austintexas.gov/fews/rainfall.cfm</u>. Links to creek level data collected from each gauge can also be found.

ad Easter Mana	ing System - Internet Explorer					
	ng System - Internet Explorer			* Watershed Protection	AustinT 🔆 Flood Early Warning System	×   _
<i>y</i>	Favorites Tools Help		~	K Watershearrotecourry	Ausuin K Plood Lany Warning System	X ♀ Convert →
					» »	
Constant Co	ntact Login (2) 🤌 Advantage 3 Search 🤌 City					🔹 📑 🖶 🔹 Page 🔹 Safety 👻 To
	AUSTINTEXAS.GOV AIRPORT	LIBRARY AUSTI	IN ENERGY AUSTIN	WATER CONVENTION	CENTER VISITORS BUREAU	OPEN GOVERNMENT
	ouctintoyoo	201/	🕅 Pay Online 🏾 🕼	Services 🔞 Calend	lar 🚯 Media Center 📵 Departr	ments 👩 311
	austintexas*	JOV				
	Rainfall Totals					
	The City of Austin has a numb	er of gauges that	measure rainfall the	ouahout town. The ch	hart on this page shows the raw	data from
	these gauges, listed alphabetic	cally by watershee	d. New data may co	me in as frequently a	s every five minutes. You may vi	
	data by refreshing your Interne	et browser. You m	ay also view this in	formation on an intera	active rainfall map.	
	Disclaimer					
	This report contains row data t	for flood worning a	sureacos and has n	of been checked for a		
	This report contains raw data f	or flood warning p	purposes and has n	of been checked for a	Iccuracy.	
	Last updated: 03/26/2015 10:3	30 AM				
				k Watershed		
	Alert ID Location	15 Min. 30 Min. (in) (in)	1 Hour 3 Hours 6 Hours (in) (in) (in)		12 Months (in) Additional Information	Gauge Status
	1140 Oak Hill Volunteer Fire Station			(in) 0 0.08 0.08	25.35	
	1140 Oak Hill Volunteer Fire Station L 1300 Hwy 71 West	s 0 0	0 0			
			Bear Cree	k Watershed		
	Alert ID Location	15 Min. 30 Min.	1 Hour 3 Hours 6 Hours	12 Hours 24 Hours (in)	12 Months (in) Additional Information	Gauge Status
	2600 Goldenwood West	(11) (11)	(11) (11) (11)	(in)		
	2600 Goldenwood West	0 0	0 0 0.0 Blunn Cree	8 0.16 0.16 <b>k Watershed</b>	40.47	
		15 Min. 30 Min.	1 Hour 3 Hours 6 Hours			
	Alert ID Location	(in) (in)	(in) (in) (in)	Hours 24 Hours (in) (in)	12 Months (in) Additional Information	Gauge Status
	810 St. Edwards Dr	0 0	0 0 0.0			
	830 Internal Revenue Service	0 0		0	33.39	
		15 Min 30 Min	1 Hour 3 Hours 6 Hours	. 12		
	Alert ID Location	(in) (in)	(in) (in) (in)	' Hours 24 Hours (in) (in)	12 Months (in) Additional Information	Gauge Status
	3400 Webberville Rd	0 0	0 0	0.08 0.08	40.24	
	3410 Manor Rd	0 0	0 0	0 0.04 0.04	43.19	
			Brushy Cree	ek Watershed		
	Alert ID Location		1 Hour 3 Hours 6 Hours (in) (in) (in)	nours 24 nours (III)	12 Months (in) Additional Information	Gauge Status
	1850 Avery Ranch Pond	(, (,		(in) 0 0 0	24.49	
				Watershed	24.40	the second s
	Alert ID Location	15 Min. 30 Min.	1 Hour 3 Hours 6 Hours	12 12 24 Hours (in)	12 Months (in) Additional Information	Gauge Status
	Aleft ID Location	(in) (in)	(in) (in) (in)	(in)	12 Months (in) Additional Information	Gauge status
	3600 Canyon Vista	0 0	0 0	0 0 0	37.28	

## **Austin Convention Center**

500 E. Cesar Chavez Street Austin, TX 78701




Corner of Trinity and Cesar Chavez Street



**Cesar Chaves Street** 





Corner of Trinity and E. 4<sup>th</sup> Street

## **Channel Austin**

1143 Northwestern Ave 78702 channelaustin.org channelAustin is a 501 (c)(3) nonprofit corporation and community television station dedicated to building community through media: providing avenues for self expression, presenting diverse points of view, promoting the principles of democracy and an informed electorate, and nurturing artistic visions. channelAustin's mission is multidimensional and strives to provide the community with access to the tools, training, transmission and programming needed to join in the channelAustin mission: Building community through media and channeling everything Austin. Filmmakers such as Robert Rodriguez and Richard Linklater got their start here at channelAustin. The stories created by the community reaches a global audience through Internet streaming and 3 channels through 3 video or cable providers.



## **Old Bakery & Emporium**

1006 Congress Ave Austin, TX 78701



The **Old Bakery & Emporium** is a historic building located in Downtown Austin. The Bakery operates as a Consignment Shop, Visitor Information Center, Art Gallery exhibiting local artists 50 or better and houses a museum, the Lundberg-Maerki Historical Collection. Mission:

- Offer people fifty years and older the opportunities to supplement their incomes and develop a second career.
- Offer people of all ages opportunities for meaningful volunteer service.
- Encourage the knowledge, appreciation, and perpetuation of heritage handcraft skills.
- Foster a positive image of the older adult as a gifted, contributing member of the community.





#### Main wall at Congress and 10<sup>th</sup> Street

3<sup>rd</sup> floor side entrance

March 14, 2015 Request for Proposal (RFP) released

March 26 & April 9, 2015 Artist Information Meetings

April 10, 2015 2-4 pm AIPP Open Office Hours

**April 24, 2015** Deadline for RFP submission

**April 29, 2015** Selection Panel review of submissions and recommendation of finalists

May 4, 2015 Approval of recommended artist(s) by AIPP Panel

May 18, 2015 Approval of recommended artist(s) by Arts Commission

May 19, 2015 Recommended artist(s) announced May 21 - 26, 2015 Artist(s) under contract

June 1, 2015 Artist(s) Final Design approval by AIPP Panel – round #1

June 15, 2015 Artist(s) Final Design approval by Arts Commission– round #1

July 6, 2015 Artist(s) Final Design approval by AIPP Panel – round #2

July 20, 2015 Artist(s) Final Design approval by Arts Commission – round #2

July - December 2015 Fabrication, Installation and Exhibition

January 2016 De installation, site restoration and close of contracts

#### Deadline: Friday, April 24, 2015, 5:00 pm

Applicants must submit all materials through: http://www.publicartist.org/AustinAIPP

> For technical assistance with your application, please contact <u>info@publicartist.org</u> or 210-701-0775 9:00 am – 5:00 pm.

PublicArtist.org demo webinar can be viewed at: <u>http://austintx.swagit.com/play/0424201</u> <u>3-838/#1</u>

# AV TRACES

#### Austin Art in Public Places

The City of Austin's Art in Public Places (AIPP) program acquires and maintains works of art for City facilities through commissions, donations and loans for the cultural enrichment of the Austin community. AIPP is a program of the Cultural Arts Division within the City of Austin's Economic Development Department.



In 1985, the City of Austin became the first municipality in Texas to make a commitment to include works of art in construction projects. By ordinance, 2% of eligible capital improvement project budgets are allocated to commission or purchase art for that site. The AIPP Collection is found at sites such as the airport, convention center, libraries, parks, police stations, recreation centers, and streetscapes, enhancing public spaces for all residents and visitors to our City.

#### **Open Calls**

Republic Square Park Phase II Improvements, Austin, TX - \$105,000 - Deadline: 5/21/2015 TEMPO-Temporary Art in Austin, TX - \$3,000 - Deadline: 4/24/2015

Phone: 512-974-7700
Fax: 512-974-6379
Email
Website
Mailing Address:
City of Austin
Economic Development Department

#### publicartist.org

#### Deadline: Friday, April 24, 2015, 5:00 pm

Additional files to submitted must include:

- ✓ Estimated budget
- Site plan showing exact location of proposed artwork
- Sketches, renderings or CAD images of proposed artwork
- Materials list and Exhibition dates within exhibition schedule

ublic Artist   Tools for Public Artists and Public Arts Administrators - I	nternet Explorer			_10  ×
S v Attp://www.publicartist.org/artist/app_basic.cfm?id=4669&CFID=	3590784&CFTO 🔎 🐓 🚺 🏉 🗶 🤺 F	. 🦟 F., 🚺 A., 💈	1 🌟 Z 🥔 A. 🌟 O. 🕺 C. 👂	A ★ ↔
e Edit View Favorites Tools Help			🛛 🗙 🥰 Con	vert 👻 🛃 Select
🧭 Constant Contact Login (2) 🗿 Advantage 3 Search 🎒 City of Austin Pr	roject Repor 🧧 City of Austin Project Repor	»	👌 • 🔊 - 🖃 🖶 • Page • Safety	- Tools - 🔞 - ×
Image Fil	Browse		Image 8 of 10 Required	
Titl		Date		
Locatio Dimension		Media Budget		
Dimension		Budget		
			^	
			$\sim$	
Image Fil	Browse		Image 9 of 10 Required	
Titl	e	Date		
Locatio	n	Media		
Dimension	15	Budget		
Company	n			
			0	
Image Fil	e Browse		Image 10 or 10 Required	
Additional Requirements Estimated Budget		Required PDFF	orm Form not found.	
Materials list and Exhibition dates within exhibition schedu		Required Text	unin Porniniocrosna.	
Site plan of exact proposed artwork location		Required PDFF		
Sketches, renderings or CAD images of proposed artwork	· · · · · · · ·	Required PDF F	orm Form not found.	
Save Application				
	FAQ   Tips   Vid	eos   Contact   Abou	t   Pricing   Privacy   Terms of Service	
				🔍 100% 🔫

## **QUESTIONS?**

## Contact: Anna Bradley, AIPP Coordinator at anna.bradley@austintexas.gov

#### 512-974-7841

A record of the information meeting and a FAQ sheet will be posted on AIPP's website at: www.austincreates.com