# WELCOME

Beverly S. Sheffield Northwest District Park Vision Plan

Community Meeting #2 – Proposed Site Concepts

June 15, 2021





## PollEv.com/austinparks512, or

### Text AUSTINPARKS512 to 22333

When Questions are activated, respond at PollEv.com/austinparks512, or Text AUSTINPARKS512 to 22333 once to join









This session is being recorded and will be posted on the project website.



We ask all participants to please keep your mics muted during the presentation.



We want to hear from you! Go to pollev.com/AustinParks512 to answer our questions during the presentation.



Should you have questions/comments, please use the chat feature to share.




The meeting facilitator will provide an opportunity for you to share your questions & comments.

### **Zoom Housekeeping**





- Project Team
- Park Vision Plan
- Survey #2 -What We Heard
- Proposed Site Concepts
- Poll Everywhere
- Next Steps
- Comments & Questions
- How to Stay Involved









### **In Today's Meeting:**

#### **Darcy Nuffer**

Landscape Architect / Project Contact City of Austin Parks and Recreation Department

#### **Drew Carman**

Director of Park Planning and Design/ Project Manager RVi Planning and Landscape Architecture

#### **Nhasala Manandhar**

Designer RVi Planning and Landscape Architecture

#### **Other Team Members:**

Rifeline - Public Involvement Consultant

**Hicks & Company -** Environmental Consultants

Jose I. Guerra, Inc. - Civil Engineering Consultants

**Cotera + Reed Architects -** Architectural Consultants

**Altura Solutions** - Accessibility Consultant







The Austin Parks and Recreation
Department is working with the
community to create a new vision for
Beverly S. Sheffield Northwest District
Park

The purpose of the Vision Plan for this 31 Acre park is to:

- Engage the community in creating a vision of the park's future.
- Create a plan to guide phased implementation of the vision.



### **Project Introduction**





- Limitations on certain types of improvements within floodplain
- Access points and circulation
- Limited sense of arrival
- Fragmented park areas
- Accessibility
- Pond water quality
- Trail network connectivity



### **Site Constraints**

















**Online Survey #2 Results** 





### Enhance and preserve park natural amenities

- Preserve and enhance shade within the park
- Improve and maintain the duck pond
- Add more native habitat areas

### Enhance and increase recreational amenities (active and passive)

- •Support walkers and bikers with adequate trail networks
- Add seating for passive recreational opportunities
- •Incorporate more open-ended active uses of the park
- •Support existing active recreation uses (baseball, tennis, pickleball, pool)

### Increase park connectivity and park identity


- Better connect the park to the neighborhood and nearby recreational amenities
- Enhance signage and wayfinding
- Create opportunities to learn about the park and its history
- Balance park amenities with other City infrastructure needs
- •Coordinate dam rehabilitation requirements with community needs
- Provide space within the vision plan for pool modernization
- Plan for sewer line replacement project

# Proposed Planning Values-Including input from Small Group Meetings and Survey #1





What word summarizes the importance of Sheffield Northwest Park?

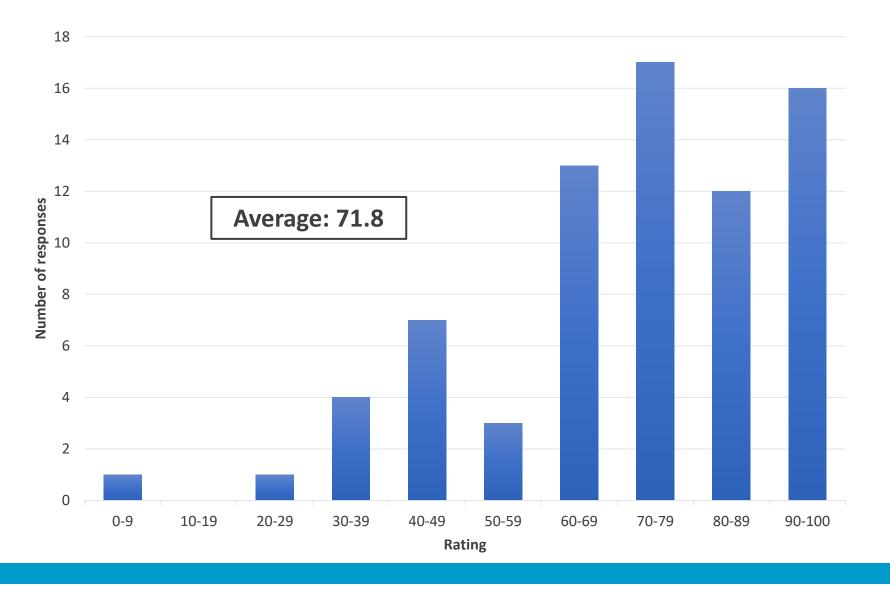


Online Survey #2 Results – One Word Summarizing Importance of the Park





Please rate how well you agree with the following statement: The values shared capture my vision for the planning process.



Online Survey #2 Results – Values Capturing Community's Vision for the Planning Process





Remove impervious cover. Add trees and wildflowers.

Update the playground.

Improve lighting and restroom facilities.

Provide dedicated spaces for gatherings, pedestrians, cyclists and dogs.

Develop unutilized areas within the park.

Include a new footbridge to the park and update the existing one.

Online Survey #2 Results – What is currently missing from the proposed planning values?





Enhance and preserve park natural amenities	<ul> <li>Preserve and enhance shade within the park</li> <li>Improve and maintain the duck pond</li> <li>Add more native habitat areas (trees and grasses/wildflowers)</li> <li>Remove impervious cover</li> </ul>	Α
Enhance and increase recreational amenities (active and passive)	<ul> <li>Support walkers and bikers with adequate trail networks</li> <li>Add seating for passive recreational opportunities</li> <li>Incorporate more environmental/nature active uses of the park</li> <li>Support existing active recreation uses (baseball, tennis, pickleball, pool)</li> <li>Provide dedicated spaces for gatherings, pedestrians, cyclists and dogs</li> <li>Develop unutilized areas of park</li> <li>Improve lighting</li> <li>Improve playground and restroom facilities</li> </ul>	В
Increase park connectivity and park identity	<ul> <li>Better connect the park to the neighborhood and nearby recreational amenities</li> <li>Enhance signage and wayfinding</li> <li>Create opportunities to learn about the park and its history</li> <li>Update existing footbridge to park</li> <li>Build a new footbridge to park</li> </ul>	С
Balance park amenities with other	Coordinate dam rehabilitation requirements with community needs	

Balance park amenities with other City infrastructure needs

- Provide space within the vision plan for pool modernization
- Plan for sewer line replacement project

 $\Box$ 

Final Planning Values to Guide the Vision Plan – Including input from Community Meeting #1 (May 4, 2021) and Survey #2.





#### **Needs Assessment Matrix**

Amenity (Alphabetical Order)	Planning Value
Baseball Facility/Bldg Improvements	B,C
Entry Sequence, Signage or Features	С
lmproved/Expanded Trails	B,C
Kids 'Bike Playground' (Pump Track)	В
MSE Wall Remo∨al	A,B,C,D
Native Habitat - Riparian & Ephemeral Channels	A,B,C,D
Native Habitat - Native Grass & Wildflower	A,B,C
Native Habitat - Woodlands	A,B,C
Native Tree Plantings - Design Based	A, B
Open Lawn	B,C
Park Signage (Directional)	С
Park Signage (Interpretive)	B,C
Parking Removal and Circulation Modifications	B,D
Pedestrian Bridge Connection to Shoal Creek Blvd	С
Pedestrian Bridge Improvements (deck)	B,C
Picnic Opportunities	В
Playscape (Ages 2-5)	B,C
Playscape (Ages 5-12)	B,C
Playscape Swingset	В
Pond Improvements	A, B,C, D
Public Art	B,C
Restroom (Servicing Greater Park Area)	B,D
Restroom (Servicing Playscape)	B,D
Shade Structures	В







#### LEGEND

- 1. ENTRY MONUMENT; VEHICULAR OR PEDESTRIAN
- 2 OVERLO
- 3. PLAYFIELD/ EVENT LAWN
- 4. RETAINING WALL WITH BERM
- 5. POND
- 6. DOGTROT RESTROOM OR PAVILION
- 7. PLAYSCAPE AREA
- 8. BASEKETBALL COURT, RELOCATED
- 9. BOARDWALK
- 10. ENHANCED PEDESTRIAN ARRIVAL
- 11. DECOMPOSED GRANITE TRAIL
- 12. GRAND STAIRS
- 13. COMMUNITY ORCHARD
- 14. SHADE CANOPY
- 15. ACCESSIBLE ROUTE
- 16. PEDESTRIAN BRIDGE
- 17. BIKE PLAYGROUND
- 18. OPEN PLAY
- 19. BLOCK WALL SECTION
- 20. RAIN GARDEN











#### **How Planning Values and Needs Assessments are Met**

- Pond
- Natural elements
- Trails
- Active recreation
- Parking
- Playground
- Passive recreation
- Activities/concessions
- Infrastructure investments
- Park connections, signage and wayfinding
- Major expenditures



CONCEPT A





LEGEND

PLAYFIELD/ EVENT LAWN
 RETAINING WALL WITH BERM

DOGTROT RESTROOM OR PAVILION
 PLAYSCAPE AREA

10. ENHANCED PEDESTRIAN ARR 11. DECOMPOSED GRANITE TRAI 12. GRAND STAIRS

13. COMMUNITY ORCHARI

17. BIKE PLAYGROUND 18. OPEN PLAY 19. BLOCK WALL SECTION



#### LEGEND

- 1. ENTRY MONUMENT; VEHICULAR OR PEDESTRIAN
- 2. CONCESSION PLAZA/ OVERLOOK
- EVENT LAWN
- 4. POND PAVILION
- 5. POND
- GREAT LAWN
- 7. PLAYSCAPE AND PICINIC AREA
- 8. NEW SHADE STRUCTURES
- 9. FOOD TRUCK COURT
- 10. ENCHANCED PEDESTRIAN ARRIVAL
- 11. ROCKY PICNIC 'NATURE PLAY' AREA
- 12. GRAND OVERLOOK /STAGE AND
  - AMPHETHEATRE
- 13.ARRIVAL OVERLOOK, STAIRS AND ACCESS
- 14. CREEK ACCESS
- 15. SHOAL CREEK TRAIL
- 16. WILDFLOWER GARDEN
- 10. WILDI LOWER GARDEN
- 17. MAIN LOOP TRAIL-PAVED (TYP)
- 18. DECOMPOSED GRANITE CONNECTOR TRAIL (TYP)
- 19. SMALL PLAY AREA













### **How Planning Values and Needs Assessments are Met**

- Pond
- Natural elements
- Trails
- Active recreation
- Parking
- Playground
- Passive recreation
- Activities/concessions
- Infrastructure investments
- Park connections, signage and wayfinding
- Major expenditures



CONCEPT B



- ENTRY MONUMENT: VEHICULAR OR PEDESTRIAN
- CONCESSION PLAZA/ OVERLODAY
- EVENT LAWN
- 4. POND PAVILION
- 6. GREAT LAWN
- PLAYSCAPE AND PICINIC AREA
   NEW SHADE STRUCTURES
- 9 FOOD TRUCK COURT
- 9. FOOD INDEX COURT
- 11. ROCKY PICNIC 'NATURE PLAY' AREA
- 12. GRAND OVERLOOK /STAGE AND
- AMPHETHEATRE 13 ARRIVAL OVERLOOK STAIRS AND
- ACCESS 14. CREEK ACCESS
- 15. SHOAL CREEK TRAIL
- 16. WILDFLOWER GARDEN
- 17. MAIN LOOP TRAIL-PAVED (TYP)

  18. DECOMPOSED GRANITE CONNECTOR TRAIL (TYP)

  19. SMALL PLAYAREA





# PollEv.com/austinparks512, or

### Text AUSTINPARKS512 to 22333

When Questions are activated, respond at PollEv.com/austinparks512, or Text AUSTINPARKS512 to 22333 once to join







### Enhance and preserve park natural amenities





CONCEPT

CONCEPTA

PollEv.com/austinparks512, or





## Enhance and increase **recreational amenities** (active and passive)





CONCEPT

CONCEPT A

PollEv.com/austinparks512, or





### Increase park connectivity and park identity





CONCEPT

PollEv.com/austinparks512, or





### Balance park amenities with other City infrastructure needs





CONCEPT

PollEv.com/austinparks512, or





### Do you prefer a more **organic** circulation concept or a more **organized** circulation concept?





PollEv.com/austinparks512, or





### Do you prefer engaging the **pond** from an **overlook** or by a low-profile **boardwalk?**





PollEv.com/austinparks512, or





### Do you prefer multiple smaller sized pavilions throughout the park, or one large centralized pavilion?





PollEv.com/austinparks512, or





### Do you prefer:

vehicular based circulations(drop offs, dedicated park roads)



OR

more of a **pedestrian-based** circulation (pedestrian paths, less pass-through park roads)?



PollEv.com/austinparks512, or





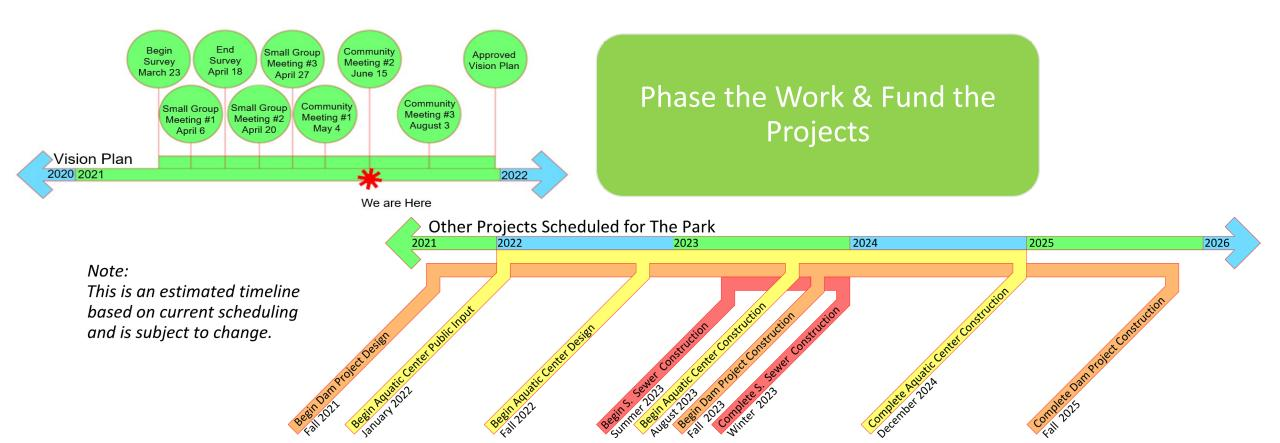
### Is there a planned amenity at the park that we are missing in this matrix?

Amenity (Alphabetical Order)	Planning Value
Baseball Facility/Bldg Improvements	B,C
Entry Sequence, Signage or Features	С
Improved/Expanded Trails	B,C
Kids 'Bike Playground' (Pump Track)	В
MSE Wall Removal	A,B,C,D
Native Habitat - Riparian & Ephemeral Channels	A,B,C,D
Native Habitat - Native Grass & Wildflower	A,B,C
Native Habitat - Woodlands	A,B,C
Nati∨e Tree Plantings - Design Based	A, B
Open Lawn	B,C
Park Signage (Directional)	С
Park Signage (Interpretive)	B,C
Parking Removal and Circulation Modifications	B,D
Pedestrian Bridge Connection to Shoal Creek Blvd	С
Pedestrian Bridge Improvements (deck)	B,C
Picnic Opportunities	В
Playscape (Ages 2-5)	B,C
Playscape (Ages 5-12)	B,C
Playscape Swingset	В
Pond Improvements	A, B,C, D
Public Art	B,C
Restroom (Servicing Greater Park Area)	B,D
Restroom (Servicing Playscape)	B,D
Shade Structures	В

PollEv.com/austinparks512, or















Comments & Questions - Use the chat or raise your hand feature to ask questions and provide comments.





# One More Community Meeting

• August 3, 2021 – Review the Draft Vision Plan

### Speak Up Austin!

 Share your stories about the Park online: https://www.speakupaustin.org/sheffieldnwpark

### Contact the City

- Park Vision Plan Darcy Nuffer darcy.nuffer@austintexas.gov
- Aquatic Center Renovation **Patrick Beyer** patrick.beyer@austintexas.gov
- Dam Renovation Project **Annabell Ulary** annabell.ulary@austintexas.gov



