

98°03'45" ZONE AE / (EL 722)

3015000 FT Lake Travis

FLOOD HAZARD INFORMATION

FEATURES

SEE FIS REPORT FOR DETAILED LEGEND AND INDEX MAP FOR FIRM PANEL LAYOUT THE INFORMATION DEPICTED ON THIS MAP AND SUPPORTING DOCUMENTATION ARE ALSO AVAILABLE IN DIGITAL FORMAT AT HTTP://MSC.FEMA.GOV

			the current FIRM Index. These may b
SPECIAL FLOOD HAZARD AREAS		Without Base Flood Elevation (BFE) Zone A,V, A99 With BFE or Depth Zone AE, AO, AH, VE, AR Regulatory Floodway	above. For community and countywide map d To determine if flood insurance is ava Flood Insurance Program at 1-800-638 Base map information shown on this F NFHL dated 2014, and CAPCOG date
		0.2% Annual Chance Flood Hazard, Areas of 1% annual chance flood with average depth less than one foot or with drainage areas of less than one square mile <i>Zone X</i> Future Conditions 1% Annual Chance Flood Hazard <i>Zone X</i>	
OTHER AREAS OF Flood Hazard		Area with Reduced Flood Risk due to Levee See Notes. <i>Zone X</i> Area with Flood Risk due to Levee <i>Zone D</i>	
OTHER AREAS	NO SCREEN	Area of Minimal Flood Hazard Zone X Area of Undetermined Flood Hazard Zone D	
GENERAL STRUCTURES		Channel, Culvert, or Storm Sewer Levee, Dike, or Floodwall	
		Cross Sections with 1% Annual Chance Water Surface Elevation Coastal Transect Coastal Transect Baseline Profile Baseline Hydrographic Feature Base Flood Elevation Line (BFE)	
OTHER		Limit of Study	

Jurisdiction Boundary

NOTES TO USERS

For information and questions about this Flood Insurance Rate Map (FIRM), available products associated with this FIRM, including historic versions, the current map date for each FIRM panel, how to order products, or the National Flood Insurance Program (NFIP) in general, please call the FEMA Map Information eXchange at 1-877-FEMA-MAP (1-877-336-2627) or visit the FEMA Flood Map Service Center website at http://msc.fema.gov. Available products may include previously issued Letters of Map Change, a Flood Insurance Study Report, and/or digital versions of this map. Maps of these predivate and he externed or obtained directly from the website digital versions of this map. Many of these products can be ordered or obtained directly from the website.

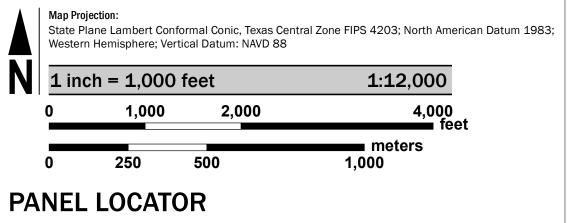
Communities annexing land on adjacent FIRM panels must obtain a current copy of the adjacent panel as well as be ordered directly from the Flood Map Service Center at the number listed

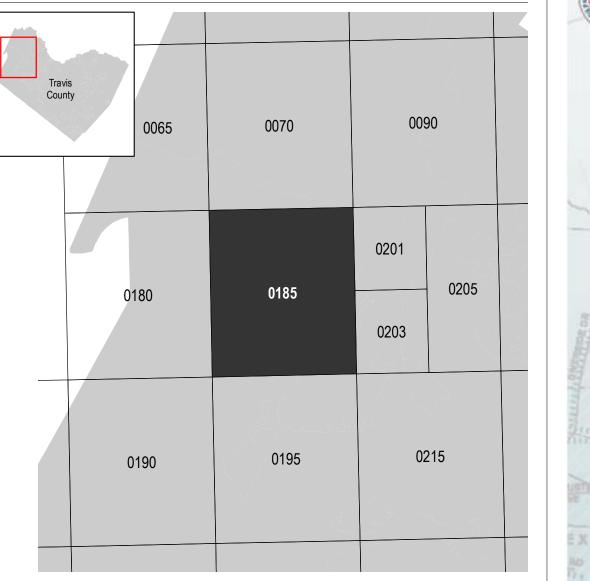
dates refer to the Flood Insurance Study Report for this jurisdiction.

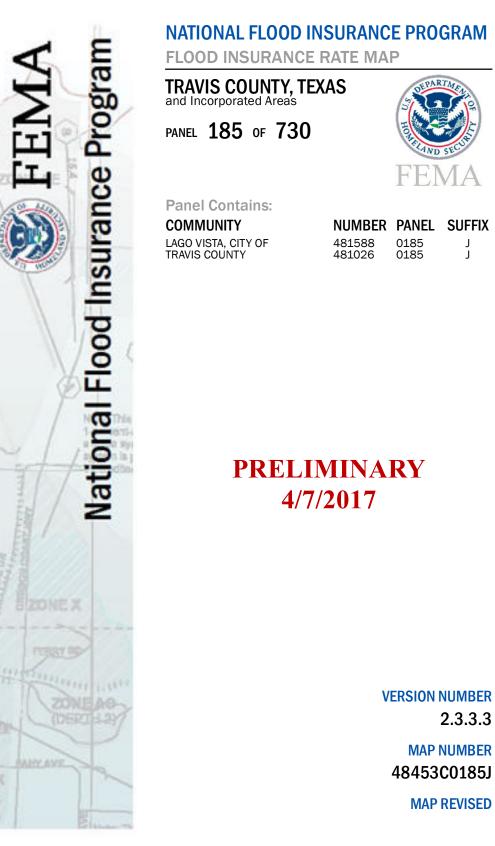
vailable in this community, contact your Insurance agent or call the National 638-6620.

s FIRM was derived from digital data obtained from City of Austin dated 2016, ated 2014 and 2016.

SCALE







FEMA

J

2.3.3.3

MAP NUMBER 48453C0185J

MAP REVISED

0185 0185