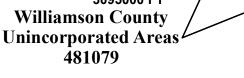


3090000 FT

97°48'45"



NOTES TO USERS

obtained directly from the website.

For information and questions about this Flood Insurance Rate Map (FIRM), available products associated with this FIRM, including historic versions, the current map date for each FIRM panel, how to order products,

or the National Flood Insurance Program (NFIP) in general, please call the FEMA Map Information eXchange

at 1-877-FEMA-MAP (1-877-336-2627) or visit the FEMA Flood Map Service Center website at

http://msc.fema.gov. Available products may include previously issued Letters of Map Change, a Flood

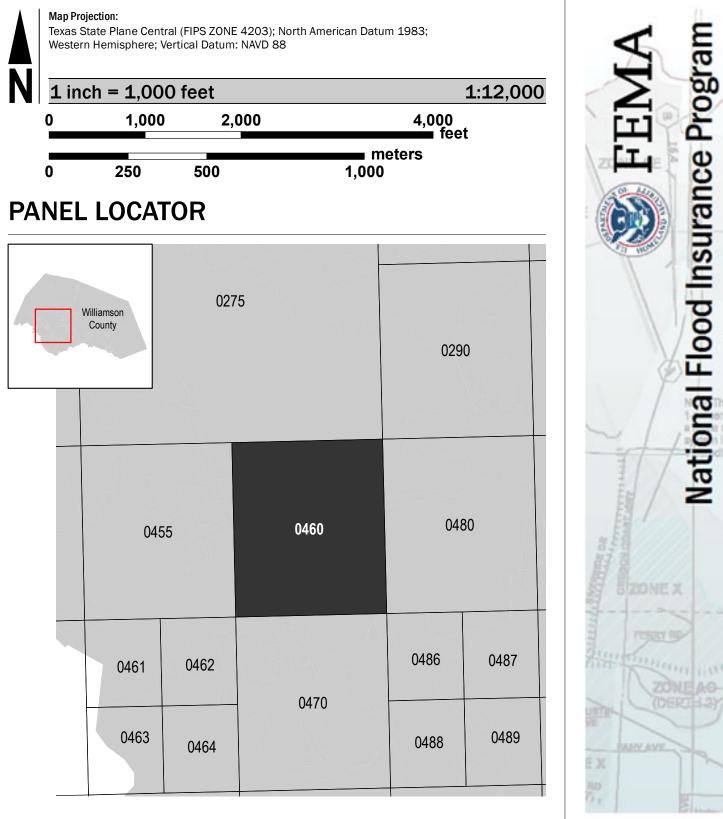
Insurance Study Report, and/or digital versions of this map. Many of these products can be ordered or

FLOOD HAZARD INFORMATION

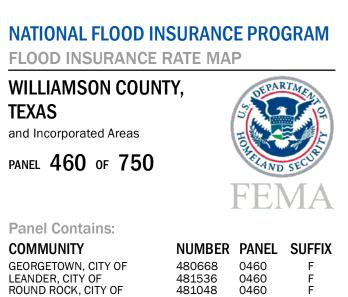
SEE FIS REPORT FOR DETAILED LEGEND AND INDEX MAP FOR FIRM PANEL LAYOUT THE INFORMATION DEPICTED ON THIS MAP AND SUPPORTING **DOCUMENTATION ARE ALSO AVAILABLE IN DIGITAL FORMAT AT** HTTP://MSC.FEMA.GOV

SPECIAL FLOOD		Without Base Flood Elevation (BFE) Zone A, V, A99 With BFE or Depth Zone AE, AO, AH, VE, AR	Communities annexing land on adjacent FIRM panels must obtain a current copy of the adjacent panel as well as the current FIRM Index. These may be ordered directly from the Map Service Center at the number listed above.
HAZARD AREAS		Regulatory Floodway	For community and countywide map dates refer to the Flood Insurance Study report for this jurisdiction. To determine if flood insurance is available in this community, contact your Insurance agent or call the National
		0.2% Annual Chance Flood Hazard, Areas	Flood Insurance Program at 1-800-638-6620.
		of 1% annual chance flood with average depth less than one foot or with drainage areas of less than one square mile <i>Zone X</i>	Base map information shown on this FIRM was derived from digital data obtained from the Williamson County Geographic Information Systems (GIS) Department dated 2016.
		Future Conditions 1% Annual Chance Flood Hazard Zone X	
OTHER AREAS OF FLOOD HAZARD		Area with Reduced Flood Risk due to Levee See Notes <i>Zone X</i>	
OTHER	NO SCREEN	Areas of Minimal Flood Hazard Zone X	
AREAS		Area of Undetermined Flood Hazard Zone D	
GENERAL STRUCTURES		Channel, Culvert or Storm Sewer	
		Levee, Dike or Floodwall	
	E 18.2	Cross Sections with 1% Annual Chance	
	<u> </u>	Water Surface Elevation (BFE)	
	(8)	Coastal Transect	
		Coastal Transect Baseline	
		Profile Baseline	
		Hydrographic Feature	
	<u>≁ 513</u> ≁	Base Flood Elevation Line (BFE)	
OTHER		Limit of Study	
FEATURES		Jurisdiction Boundary	

SCALE



FLOOD INSURANCE RATE MAP WILLIAMSON COUNTY, TEXAS and Incorporated Areas PANEL 460 OF 750 **Panel Contains:** COMMUNITY GEORGETOWN, CITY OF LEANDER, CITY OF ROUND ROCK, CITY OF WILLIAMSON COUNTY



0460

0460

481079

PRELIMINARY 1/30/2017

> **VERSION NUMBER** 2.3.3.3 MAP NUMBER 48491C0460F MAP REVISED

481048