Castlink TAG and PALS meetings #2 presentation September 11th and 25th 2019



EastLink is part of Austin's urban trails system in Austin that feeds into the 30-mile "Big Loop" pathway (LEFT), including the Walnut Creek Greenway trails, the Shoal Creek Trail and the Butler Trail. It is 5-mile trail that connects public parks and open spaces, from Edward Rendon, Sr Park at Festival Beach on Lady Bird Lake, northward to Bartholomew Park at East 51st Street (CENTER). RIGHT: Can you identify this location?

today's agenda

- 1. INTRODUCTIONS & WELCOME (Ladye Anne Wofford, Austin Parks Foundation and Kerry Tate, Mueller Foundation)
- 2. UPDATE ON THE INTERPRETIVE PLACEMAKING PLAN (Jana McCann, McCann Adams Studio)
- 3. UPDATE ON COMMUNITY ENGAGEMENT (Meredith Powell and Miriam Conner, Public City)
- 4. DEVELOPING A WAYFINDING PLAN (Leslie Wolke, MapWell Studio)
- 5. EVOLVING THE INTERPRETIVE FRAMEWORK (Erin McClelland, Erin McClelland Museum Services)
- 6. INTERACTIVE SESSIONS, Theme 1 & Theme 2 (Erin McClelland, EMMS)
- 7. SHARING SESSIONS, NEXT STEPS (PALS, all)



community engagement goals

Reach a broad diversity of potential Trail users: age, race, ability, user-type, background and experience.

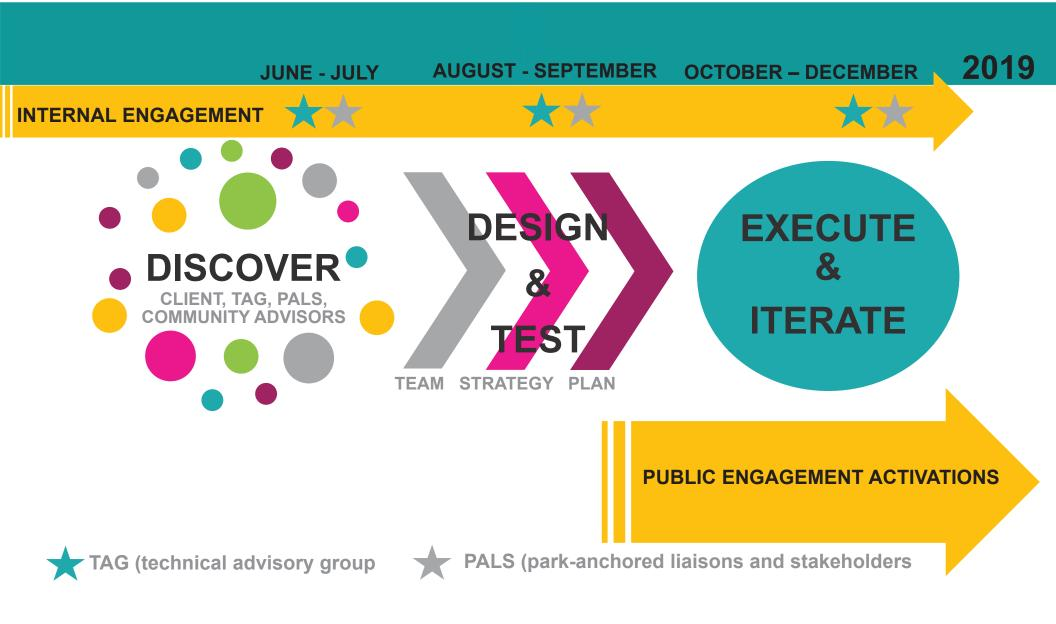
Ensure that the engagement is existing community and asset-based.

Stay rooted in history, which is foundational to both the community and the placemaking design.

Maintain both an informed and curious approach.



ABOVE: Kid's Adopt-a-Garden" at the south edge of Metz Park, looking south toward Fidencio Duran's mural on the wall of the former Holly Power Plant. Much of the former power plant area is now being transformed into parkland, thanks to the efforts of East Austin community activists.



the PALS and the community engagement efforts so far...

June 20: 12p-1pm at Doris Miller Auditorium, Rosewood Park inside the Notes for Notes recording studio

June 20: 6-7pm at Doris Miller Auditorium, Rosewood Park inside the Notes for Notes recording studio


June 30: 3-4pm at Batch on Manor Rd

July 10: 6-8pm at Millennium Youth Complex to present/discuss Lower Boggy Creek Trail improvements (produced by City of Austin)

July 12: 12-1pm at Sustainable Food Center

July 12: 5-6pm at Sustainable Food Center

July 12: 6-8pm at "Upper Boggy Bash", celebrating Trail improvements on Boggy Creek Trail (produced by City of Austin)



the PALS: Park-Anchored Liaisons and Stakeholders

Northern Segment "C":

Shaleiah Fox, Windsor Park Neighborhood Association Mohan Roa, Community Leader Stephanie Lang, 5th Generation East Austinite Jeanette Swensen, Windsor Park Neighborhood Association Nadia Kahn, Windsor Park Neighborhood Association Rebecca Campbell, Austin Film Society

Central Segment "B" PALS:

Neal Whetstone, District 1 Council Office Caleb Pritchard, District 1 Council Office Volma Overton III, E 12th St Merchants Assn Linda Guerrero, Community Leader Kelly Hasandras, City of Austin Totally Cool, Totally Art Margaret Levy, Conley-Guerrero Sr Activity Center Ray Price, Notes for Notes Jessica Wilson, Friends of Boggy Creek Jane and Gilbert Rivera, Community Leaders Sari Albornoz, Sustainable Food Center Sarah Marshall, City of Austin PARD Raasin Macintosh, Raasin in the Sun Joe Deshotel, Community Leader

Southern Segment "A" PALS

Beth Carroll, The Trail Foundation Jesus Mendoza, E César Chávez St Merchants Assn Jenn Massing, Parque Zaragoza Gavino Fernandez, Jr, Community Leader Jose Valazquez, Community Leader SolAna Renteria, Community Leader Ryan Eaker, Camacho Recreation Center Nine Francois, Long-time resident David Chincanchan, District 3 Council Office Felipe Garza, District 3 Arts Commissioner



"At-Large" Resources:

Sue Lambe, City of Austin AIPP Frank Wick, City of Austin AIPP Carl Settles, E4 Youth Ashley Greenstein, City of Austin ATD Smart Trips Lonny Stern, Capital Metro Transit Adventures Cara Bertron, Zoning Historic Preservation Christopher Stanton, Ghisallo Cycling Initiative kYmberly Keeton, Austin History Center Halana Kaleel, City of Austin Public Health Allison Ross, State Representative Eddie Rodriguez Amanda Jasso, City of Austin Equity Office Kellee Coleman, City of Austin Equity Office Commission on Seniors: Committee on Transit, Housing and Public Space

overarching findings, so far...

- + Go where the communities already are and work with trusted leaders and partners.
- + Engage across generations with the many senior and youth programs along the Trail.
- + Use "arts-based" engagement using these programs and other assets along the trail to recognize and bolster the rich cultural histories.
- + Actively explore the Trail (and its "spurs") to understand its potential to help tell the many stories along it.
- + Collecting histories of the communities along the Trail is crucial yet there are a lot of different efforts underway.
- + Food production and the edible landscape is anchored in both the past and present.
- + "Safe space" means different things to different communities, and must be addressed.
- + There is "engagement fatigue": multiple public projects are being planned and constructed.
- + No one size fits all: communities along the trail can be disparate, even within legacy families.
- + There are some negative connotations with the word "link".

community engagement team: Public City



MEREDITH POWELL PROJECT DIRECTOR MIRIAM CONNER ENGAGEMENT LEAD SAMUEL FRANCO ENGAGEMENT LEAD

SHENINA DELFIN UT AUSTIN URBAN STUDIES

community engagement team

The creative team will continue to grow throughout the implem entation of the plan as the activations evolve and artists and partners are finalized. These additional team mem bers are critical to the success of the proposed 0 urH istory 0 urTrailactivations and bring an unsurpassed levelof historical and creative expertise to the team.



PublicCity

community engagement team



RAASIN MCINTOSH RAASIN IN THE SUN FOUNDER/DIRECTOR



RAY PRICE/ SYX SYNCE NOTES FOR NOTES AUSTIN PROGRAM DIRECTOR



TK TUNCHEZ FRIDA FRIDAYS/LAS OFRENDAS FOUNDER



the engagement plan: a mix of traditional and non-traditional

The engagem entstrategy consists of both traditional and non-traditional methods, meetings, activations and events to ensure we reach different community mem bers with different perspectives in a way that works best for them to the extent possible.

W ith historic them es as the fram ework for our engagem entwork, were designed multiple activations to deeply root the community in the pastwhile considering and shaping the trails future.

G iven historic them es, our overarching findings and the established engagem ent goals, were proposing a series of experiences that focus on (1) shared and guided explorations of the trailand (2) history-based, forward boking community artist led dem onstration project.

Underlying allofourwork will be a comm im ent to creating /understanding what it takes for the tail to provide a sense of bebnging /ownership for the communities abng the tail (past and present) and a safe space for all. We make address how the future of the tailcan honor and reflect the past and what will it take for some one to ŽIake the Trail.

traditional methods: the TAG & the PALS

Technical Advisory Group (TAG) Meetings:

The Technical Advisory G roup consists of technical experts that serve to advise the Project Team **B** approach and efforts. The TAG shares invaluable insights and expertise ensuring the planning efforts are **inform ed** and in plem entable.

Park Anchored Liaisons and Stakeholders (PALS Meetings):

Public C ity began communications with potential Park-Anchored Liaisons and Stakeholders (PALS) on 6/5/2019 to serve as engagem entadvisors throughout the project scope. The listwas devised from the project team and continues to grow through the engagem entprocess.



The City of Austin Equity O ffice recently hosted a 2-hour training for our Project Team and PALS advisors.

non-traditional methods: trail activations

With cultural themes for our placemaking engagement work, we are planning two Trail activations – to root the community in its history while considering and shaping the Trail's future.

These are:

"Explore the Trail", a 2-part, shared and guided exploration of the trail, planned for November 3 and November 9th; and

"Our History, Our Trail", a historybased, forward-looking, community artist-led demonstration project, planned for **November 23 or 24 -** to coincide with the annual EAST - East Austin Studio Tour. This project will spring from the oral histories that are currently being gathered.



2 trail-based activations: "explore the trail" and " the pillars project: our history, our trail"



W e willdesign, curate and produce two interactive C om m unity Rides / W aks to explore and experience the trail. The key historic them es addressed willbe Activism and Culture. Both activations will include a shared m ealprovided free of charge.

The purpose of the activations are to build community know ledge /experience with the Trail, both from the historic perspective as wellas from the current assets abng it, and to gain insights on needs and desires to develop better spaces abng it.

W e need to understand from participants: How can the history translate to the future? W hatm akes you feelsafe? W hatm akes you feellke you bebng? W hatm akes you want to take the Trail?

"explore the trail" partners

GHISALLO CYCLING INITIATIVE

Educating and developing both youth and seniorriders into cycling experts who integrate cycling into theirdaily lives.



The SmartTrips Austin program is designed to help Austinites find transportation solutions that work for your everyday trips.

Support Partners (in developm ent):

- Cam acho Youth Cycling Team , based at the Lonaine ŽG randm a Cam acho Activity Center;
- Golden Rollers, based at Conley-Guenero Senior Activity Center
- E CesarChavez, E 12th Stand M anorRd M exchantAssociations
- Sustainable Food Center (SFC)
- AISD
- EastAustin Youth League
- CapitalM etro



The Golden Rollers - sponsored by the Ghisallo Cycling Initiative - are a group of about 50 seniors who ride bikes and trikes regularly.

trail-based activations: "explore the trail"-Sun Nov 3rd @ 1pm – 4pm



Denise Bunton and her family enjoy the 2010 Juneteenth celebration in Rosewood Park. Farm here are, from left to right, Denise, Jordan, Aubrey, Alliyah, and Angel Bunton.



The city purchased the 17-acre Bertram-Huppert: farm sometime between 1835 and 1929. The parcel included what are now the Boggy Creek greenbelt and Rosewood Park. Lifelong resident Willie Simmons remembers raiding peach and plant trees along Nile Street and playing in Boggy Creek in his youth, when the area was still quite rural. The greenbelt remains a defining feature of Rosewood, paralleling Boggy Creek from northeast to southwest through the neighborhood. This is a portion of the trail in the greenbelt.

Activism: The History of Environmental Justice, Health and the Edible Landscape

Bebw are some of the stops discussed in collaboration with EMMS/MAS and will be determ ined and developed further through Community Guides. (Willyou be one?)

- MetzNeighborhoodPark
- CesarChavez Street
- Parque Zaragoza
- Boggy C reek G reenbelt
- Austin Public (television recording studio)

trail-based activations: "explore the trail"-Sat Nov 9th @ 10am – 2pm



Culture: The History of Art, Recreation and Economic Empowerment

Bebw are some of the stops discussed in collaboration with EMMS/MAS and will be determ ined and developed further through Community Guides. (Will you be one?)

- Barthobm ew Park and Pool
- Austin Film Society
- M anor Rd M erchants D istrict
- Downs Ballfields
- E.12th StBusiness District
- Rosewood Park (Doris Miller Auditorium Notes for Notes recording studio)

"the pillars project: our history, our trail" activation



Collected oralhistories from community m embers along the Trailwillbe the foundation for this engagem entactivation, paired with an arts-based demonstration project on the Trails future. The demonstration project may develop through multiple media options such as film, music, sound, visual, writing or experiential. We hope to realize this community-driven artelem entinate November 2019.

The purpose of this activation is to inform the interpretive fram ework and placem aking design through community history, activating Trailassets and connecting the surrounding communities to existing programs along the Trail.

our history partners

Lead Partners: E4 Youth in collaboration with City of Austin Parks and Recreation Department Historic Preservation and Heritage Tourism and Raasin in the Sun



Bridging the Gap Into the Creative Economy

W e believe that creative youth, particularly those from underserved communities are a drastically underutilized resource. W e work with partners to invest cultural capital into these communities and deliver collective impact.

E4 Youth uses the arts, sciences and technology to help youth find and pursue pathways to successful careers in the creative economy through hands-on training, active mentorship, and exposure to realworld opportunities.



Serving community through beautification projects that unite residents and reduce neighborhood deterioration.

Support Partners (in developm ent): Notes for Notes, Totally Cool, Totally Art, Raasin in the Sun, Austin Film Society, City of Austin Art in Public Places (artworks may require approvals), Community Artists



activations - "our history, our trail"



Led by E4 Youth and our O ralH istory Experts, wellestablish the EastLink Living Archive as the foundation of an ongoing effort to collect and the share stories of EastAustin residents along the trail as wellas trailusers in the future. The archive will start with 15-20 orallistory interviews (audio atminimum).

E4 Youth willbuild a team of 4-5 POC creative youth and their creative industry mentors to record and docum ent the oralhistories including video, audio and transcription. The youth team will schedule the interviews, coordinate site boations and technical equipmentneeds providing invaluable realworld creative production experience.

O ur Team so orallistory experts will establish the interview ee selection criteria and the interview questions, and will lead the interview s them selves to dem onstrate to the youth how to conduct orallistory interview s and to ensure the utmost excellence for the interview ee experience.

activations: "the pillars project: our history, our trail"

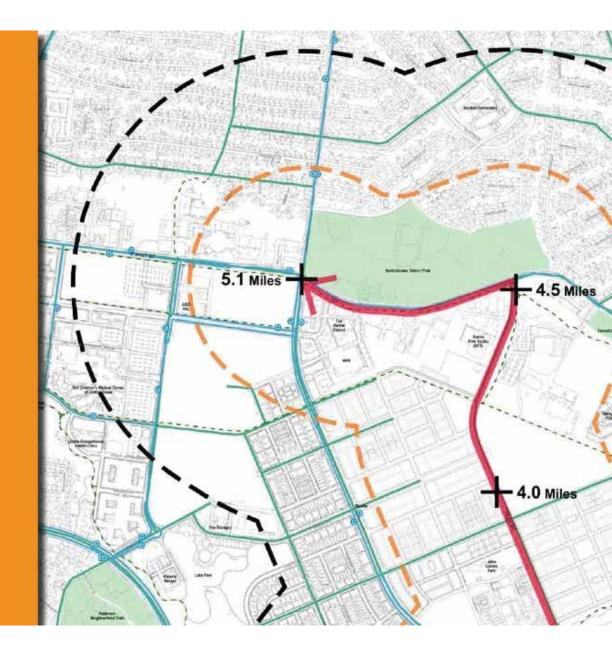


Location for Potential Community Art Project: Pleasant Valley Bridge Žpillars**a** abng the Boggy Creek Greenbelt Wellthen commission community artists to reflect on the collected histories and create a demonstration projector experience that boks forward with the community while addressing the same four questions:

- How can the history translate to the future?
- W hatm akes you feelsafe?
- W hatm akes you feelike you bebng?
- W hatmakes you want to take the trail?

EastLink Wayfinding

Wayfinding 101 Proposed process Journey types System logic Message hierarchy Major wayfinding elements












Cues include streetscape, landscape, pavement, lighting infrastructure, trail design & more

> Pfluger Bridge Circle Ten Eyck Landscape Architects







Successful wayfinding strategies start with the people who traverse and experience that space

What kind of journeys do you typically take commute, exercise, explore, learn?



Which destinations are most important to you and what do you call them?



What information do you need to navigate and explore with confidence?



Wayfinding for EastLink will knit directional guidance, placemaking, and interpretive content together

Identify the trail itself and welcome everyone to its paths & routes



Connect trail-travelers to the destinations they care about

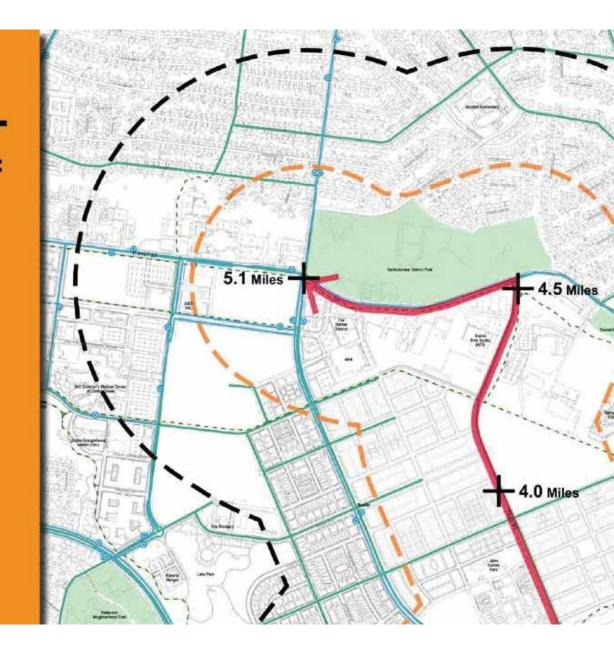


Celebrate the history and future of the trail's neighborhoods



Proposed process for EastLink Wayfinding

- Draft a preliminary plan including: journey types system logic message hierarchy major wayfinding elements preliminary destinations preliminary programming
- 2. Utilize public engagement sessions and activations to inform and detail plan
- 3. Produce implementation plan and design system



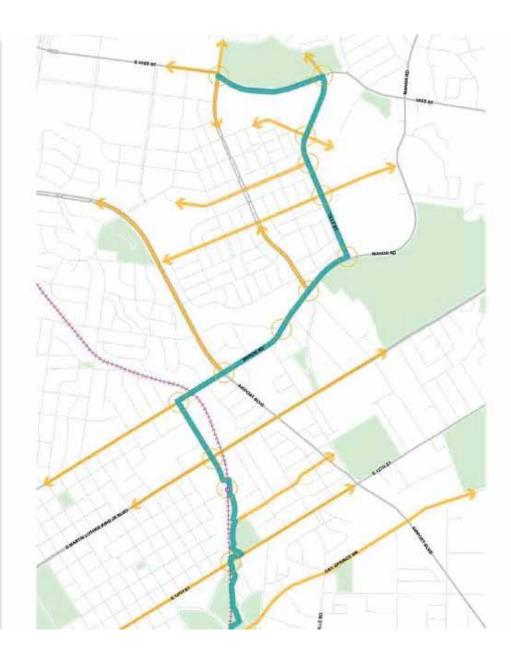
Journey Types for EastLink Wayfinding

- Health & fitness outings
- Leisure activities
- Walking/wheeling tours
- **Active transportation**
- Commuting and directed journeys (work, school, shopping, etc.)
- **Urban exploring**



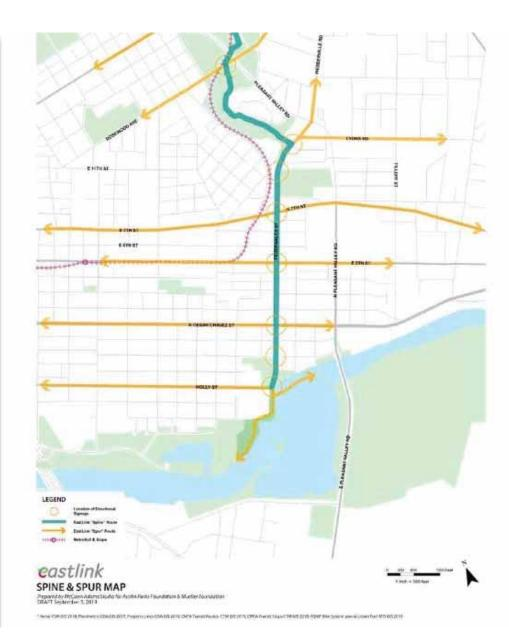
System Logic for EastLink Wayfinding

- A Spine & Spurs system:
- Spine: the main EastLink route
- Spurs: offshoots that lead to destinations and interpretive journeys that are important to the communities



System Logic for EastLink Wayfinding

- A Spine & Spurs system:
- Spine: the main EastLink route
- Spurs: offshoots that lead to destinations and interpretive journeys that are important to the communities



Message Hierarchy for EastLink Wayfinding

Orientation:

Where am I? Boggy Creek Greenbelt Which direction am I going? Toward Lady Bird Lake

Navigation:

What's the next "landmark"? Parque Zaragoza

Context:

What's around me? Campbell Elementary School



Preliminary Elements for EastLink Wayfinding

A sign system based on the materials and installation methods of the Austin Urban Trails system

- for ease of fabrication, installation and updates
- adjusted for EastLink characteristics, brand, and messaging











Preliminary Elements for EastLink Wayfinding

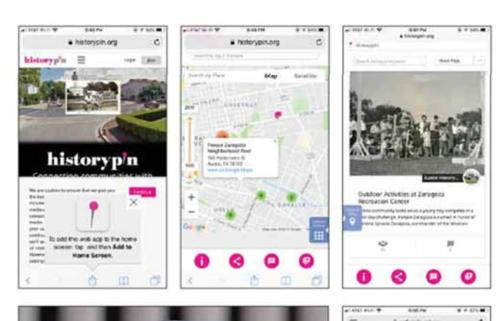
- A system of branded paving/ground elements to help travelers follow the Spine with confidence
- ground-level wayfinding cues work well for walkers and wheelers
- paving reinforces safety and consistency as trail transforms to various conditions
- provides opportunities to weave placemaking and interpretive elements into one "fabric"



Preliminary Elements for EastLink Wayfinding

Web-based, mobile-optimized trip planning and navigation tool(s)

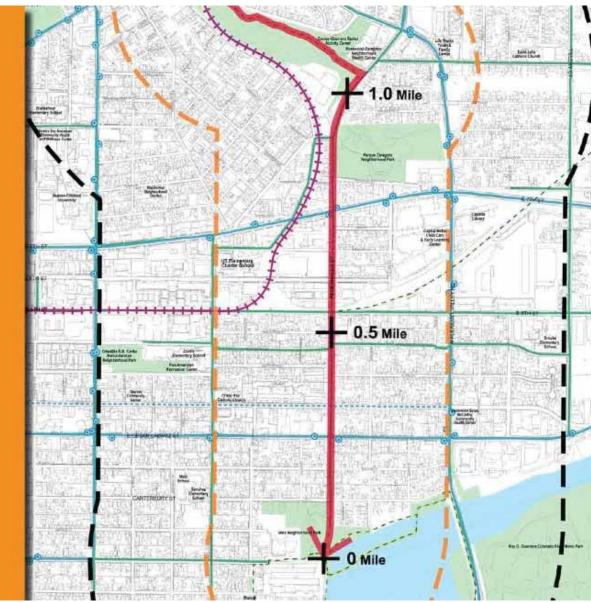
- Encourages usage of the trail by answering the question: can I get there via EastLink?
- Offers EastLink-based tours and playfinding activities
- Provides a deeper interpretive experience, on and off the trail
- "Lower-tech" strategy: no need for a stand-alone app; focus on seeding existing apps/sites with EastLink content





Next Steps

- Collect and refine preliminary destinations (on Spine & Spurs)
- **Develop preliminary programming**
- Further the concepts of the family of wayfinding elements
- Co-create with public engagement activities in the neighborhoods:
- Which places are important to you?
- What stories do you want to tell?
- How can the wayfinding and playfinding elements support and celebrate EastLink?



interpretive theme development - the process

- Survey of available resources
- Look for common threads
- Look for what's unique
- Keep the human element at the forefront





eastlink -

Interpretive Theme Development – DRAFT Theme #1 – Recreation and Culture

 Outdoor recreation, socializing, and cultural events have been key to East Austin residents' community heritage and identity building.

Associated storylines: Development of Rosewood Park and Parque Zaragoza



Photograph of members of the Comite Patriotico Mexicano, the group who planned Patriotic activities for Parque Zaragosa

Seated left to right are Macrino Ortiz, Ignacio Arriaga, Frank Morales and Ignacio Acosta. Standing left to right are Pedro Cortez, Severino Guerra and Frank Prado. (Austin History Center, PICA 20328, c.1930)



Interpretive Theme Development – DRAFT Theme #1 – Recreation and Culture

 Outdoor recreation, socializing, and cultural events have been key to East Austin residents' community heritage and identity building.

Associated storyline: Organized sports (e.g., baseball at Parque Zaragoza; Downs Field; baseball at Rosewood)



Children playing baseball in Rosewood Park (Austin Parks and Recreation Department, n.d.)



Interpretive Theme Development – DRAFT Theme #1 – Recreation and Culture

 Outdoor recreation, socializing, and cultural events have been key to East Austin residents' community heritage and identity building.

Associated storylines: Neighborhood pools and community gardens



Swimming Pool at Bartholomew Park (Austin History Center, PICA 37843, n.d.)



Interpretive Theme Development – DRAFT Theme #1 – Recreation and Culture

 Outdoor recreation, socializing, and cultural events have been key to East Austin residents' community heritage and identity building.

Associated storylines: Continued connections to the outdoors



Mueller Southwest Greenway's trail with sculptures, *Pollen Grain* and *Wigwam*, by artist, Chris Levack (RVi, c. 2010)




Interactive Discussion

Interpretive Theme Development – DRAFT Theme #2: Environmental Justice and Activism

 East Austin communities of color used activism and grassroots organizing to challenge institutional racism and achieve meaningful change.

Associated storyline: Segregation and geographic isolation



East Avenue before the development of I-35 (Texas Department of Transportation, c.1950)

eastlink -

Interpretive Theme Development – DRAFT Theme #2: Environmental Justice and Activism

 East Austin communities of color used activism and grassroots organizing to challenge institutional racism and achieve meaningful change.

Associated storyline: Strong social bonds (e.g., business districts, mutual support and social welfare organizations)



NAACP Membership Headquarters on East 11th Street (Austin History Center, ND-56-A022-02, 1956)



Interpretive Theme Development – DRAFT Theme #2: Environmental Justice and Activism

 East Austin communities of color used activism and grassroots organizing to challenge institutional racism and achieve meaningful change.

Associated storyline: Community activism challenged environmental racism (e.g., Jesse Segovia, Jorge Guerra, Edward Rendon, Susana Alamanza and PODER)



Holly Street Power Plant (Austin History Center, PICA 14290, n.d.)

Interpretive Theme Development – DRAFT Theme #2: Environmental Justice and Activism

 East Austin communities of color used activism and grassroots organizing to challenge institutional racism and achieve meaningful change.

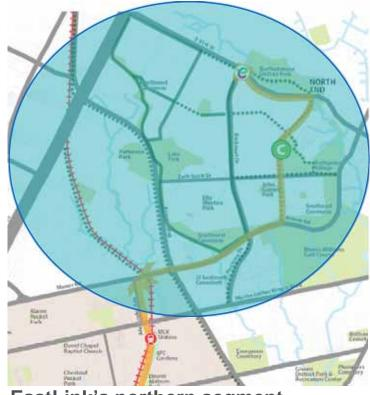
Associated storyline: Grassroots organizing to achieve equal access to facilities and amenities (e.g., 1st branch library, Parque Comal, Pan-Am Recreation Center)



Carver Branch Library (Austin History Center, PICA 13997, post-1933)

Interpretive Theme Development – Next Steps

- Known gaps: Delwood, Mueller, Windsor Park, University Hills
- Revise and refine
- Test with community
- erin@erinmcclelland.net



EastLink's northern segment – north of Manor Road to East 51st Street (Excerpt from Trail Plan, MAS, 2014)

Interactive Discussion



Thank You, Park Anchored Liaisons and Stakeholders (PALS)

