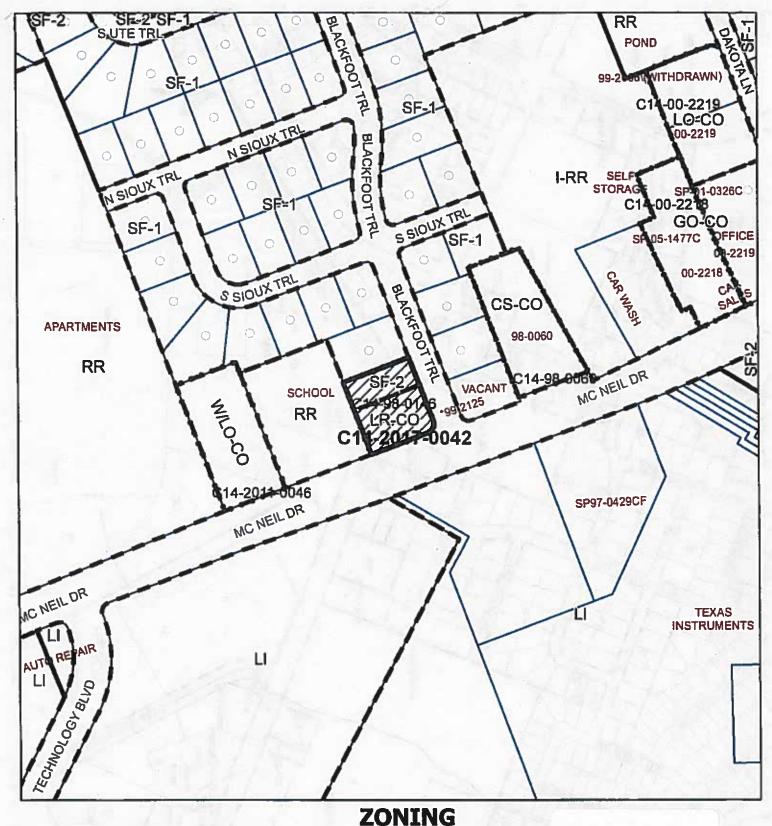
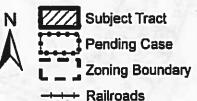
	ORDINANCI	E <b>NO.</b>	
PROPERTY LATERAL FROM DISTRICT AND (LR-CO) COM	OCATED AT 6610 OM SINGLE-FAMI D NEIGHBORHOOI	MCNEIL DI LY RESIDE COMMERC TO COMM	G THE ZONING MAP FOR THE RIVE AND 12602 BLACKFOOT NCE STANDARD LOT (SF-2) CIAL-CONDITIONAL OVERLAY IUNITY COMMERCIAL-MIXED
BE IT ORD	PAINED BY THE CI	TY COUNCII	L OF THE CITY OF AUSTIN:
change the base neighborhood co commercial-mixe Case No. C14-20 Lot 2, India County, Tex the Official	district from single- mmercial-conditional ed use (GR-MU) comb 17-0042, on file at the n Oaks 2 Subdivision, as, according to the n Records of Williamson	family resider overlay (LR-C bining district Planning and Z a subdivision nap or plat of a County, Texa	2-191 of the City Code is amended to nee standard lot (SF-2) district and (O) combining district to community on the property described in Zoning Zoning Department, as follows:  in the City of Austin, Williamson record in Cabinet J, Slide 264, of as (the "Property"),
			map attached as Exhibit "A".
PART 2. This o	rdinance takes effect o	n	, 2017.
PASSED AND A	APPROVED		
	,2017	§ § 	
		8	Steve Adler
			Mayor
APPROVED: _		ATTEST:	
- · —— · <u>—</u>	Anne L. Morgan		Jannette S. Goodall
	City Attorney		City Clerk
Draft 11/21/2017		Page 1 of 1	COA Law Department

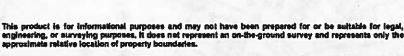




Feet 200

Case#: C14-2017-0042

**EXHIBIT A** 



Created: 4/19/2017

This product has been produced by the Planning and Zoning Department for the sole purpose of geographic reference. No warranty is made by the City of Austin regarding specific accuracy or completeness.