RESTRICTIVE COVENANT TERMINATION REVIEW SHEET

CASE: C14-87-087(RCT) **P.C. DATE:** May 28, 2019

DISTRICT: 1

ADDRESS: 4605, 4607, & 4609 N. IH-35 Service Road Northbound

OWNER / APPLICANT: Bahrami Behzad

AGENT: The Abali, LLC (Megan Lasch)

ZONING: SF-3-NP, LO-NP, GR-CO-NP (existing); MF-6-CO-NP (proposed)

SUMMARY STAFF RECOMMENDATION:

Staff recommends the restrictive covenant termination.

PLANNING COMMISSION RECOMMENDATION: Approved terminating

restrictive covenant. Vote: 11-0.

ISSUES:

The proposed restrictive covenant termination (RCT) has been filed in conjunction with a rezoning case, C14-2019-0046.SH. The Restrictive Covenant affects three lots that are part of the proposed rezoning case. Staff also supports the proposed rezoning case. *Please refer to Exhibits A and B (Zoning Map and Aerial Exhibit)*.

CASE MANAGER COMMENTS:

The proposed restrictive covenant termination (RCT) would eliminate requirements tied to a 1987 zoning case (City File #C14-87-087). *Please refer to Exhibit C (Restrictive Covenant)*.

The associated rezoning case on the property proposes MF-6-CO-NP zoning to allow the development of a SMART Housing multifamily project. The existing RC prohibits multifamily land use and would prevent the proposed development. The RC also prohibits many other uses (listed below). In 1987, the City used RCs to attach conditions that would now be attached by conditional overlay (CO) or required administratively at time of site plan, not via a RC. Consequently, the RC clouds the property title and makes regulatory application confusing. Terminating the RC would remove the following condition:

1. The property shall be limited to the following land uses: Administrative and business offices, Arts and crafts studio (limited), Business support services, Consumer convenience services, General retail sales (convenience), Hotel-motel, Medical offices, Personal improvement services, Personal services, Professional offices, Day care services (general, limited, and commercial), Public primary educational facilities, Public secondary educational facilities, and Religious assembly.

Staff supports termination of the RC. The outdated use of a RC to limit land uses does not reflect current regulations. Additionally, the limited uses do not allow some land uses that cannot be prohibited under current Code and federal law (for example, Group Home, Telecommunication tower, etc.) Most significantly, the RC would not allow the site to be developed with the proposed SMART Housing multifamily development that would further the goal of providing more affordable housing in Austin. Please see *Exhibit C (Applicant Correspondence)*.

C14R-87-087(RCT) Page 2

STAFF RECOMMENDATION:

Staff recommends the restrictive covenant amendment.

1. The proposed zoning should promote consistent and orderly planning.

The conditions of the 1987 RC are outdated and have been replaced by more appropriate and effective development regulations under current code. In 1987, the City used RCs to attach conditions that would now be attached by conditional overlay (CO) or required administratively at time of site plan, not via a RC. Consequently, the RC clouds the property title and makes regulatory application confusing.

2. The proposed rezoning does not grant an unequal benefit to the landowner.

Removal and/or modification of the restrictive covenant will make the property subject to current City codes and regulations, which is more consistent with other properties.

EXISTING ZONING AND LAND USES:

	ZONING	LAND USES			
Site	SF-3-NP, LO-NP, GR-CO-NP	Single family residential, Commercial Services, Undeveloped			
North	SF-3-NP, GR-MU-CO-NP, PUD	Single family residential, Greenbelt, Retail shopping center			
South	SF-3-NP, LO-NP, LO-CO-NP	Single family residential, Vacant, duplex residential			
East	SF-3-NP	Single family residential			
West	IH 35, CS-CO-NP	IH 35			

NEIGHBORHOOD ORGANIZATIONS:

Homeless Neighborhood Association AISD Ridgetop Neighborhood Association SELTexas

Delwood II Neighborhood Organization Preservation Austin
Del Valle Community Coalition The Midtown Alliance
Claim Your Destiny Foundation Austin Innercity Alliance

Friends of Austin Neighborhoods

Neighborhood Empowerment Foundation

Anberly Airport Association

Neighbors United for Progress

Central Austin Community Development Corporation

Sierra Club

Upper Boggy Creek Neighborhood Planning Team

Bike Austin

Mueller Community Associations

Mueller Neighborhood Association

North Austin Neighborhood Alliance

Black Improvement Association

Austin Neighborhoods Council

North Loop Neighborhood Plan Contact Team

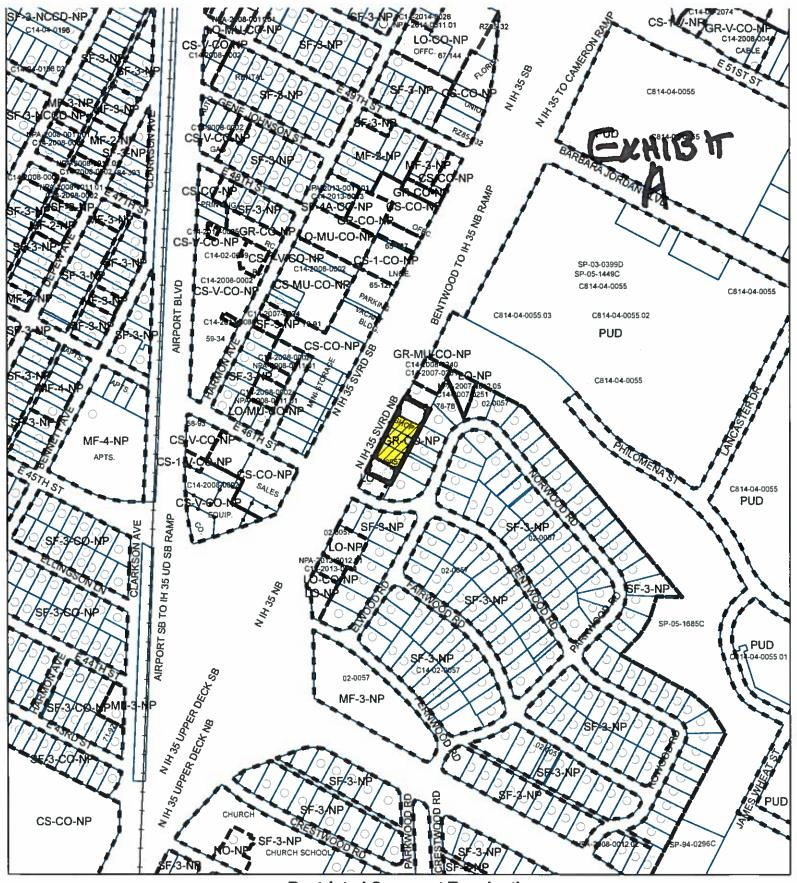
CITY COUNCIL DATE/ACTION:

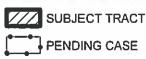
June 20, 2019:

ORDINANCE READINGS: 1st 2nd 3rd ORDINANCE NUMBER:

CASE MANAGER: Heather Chaffin **PHONE:** 974-2122

e-mail: heather.chaffin@austintexas.gov





ZONING BOUNDARY

Restricted Covenant Termination

CASE#: C14R-87-087(RCT)

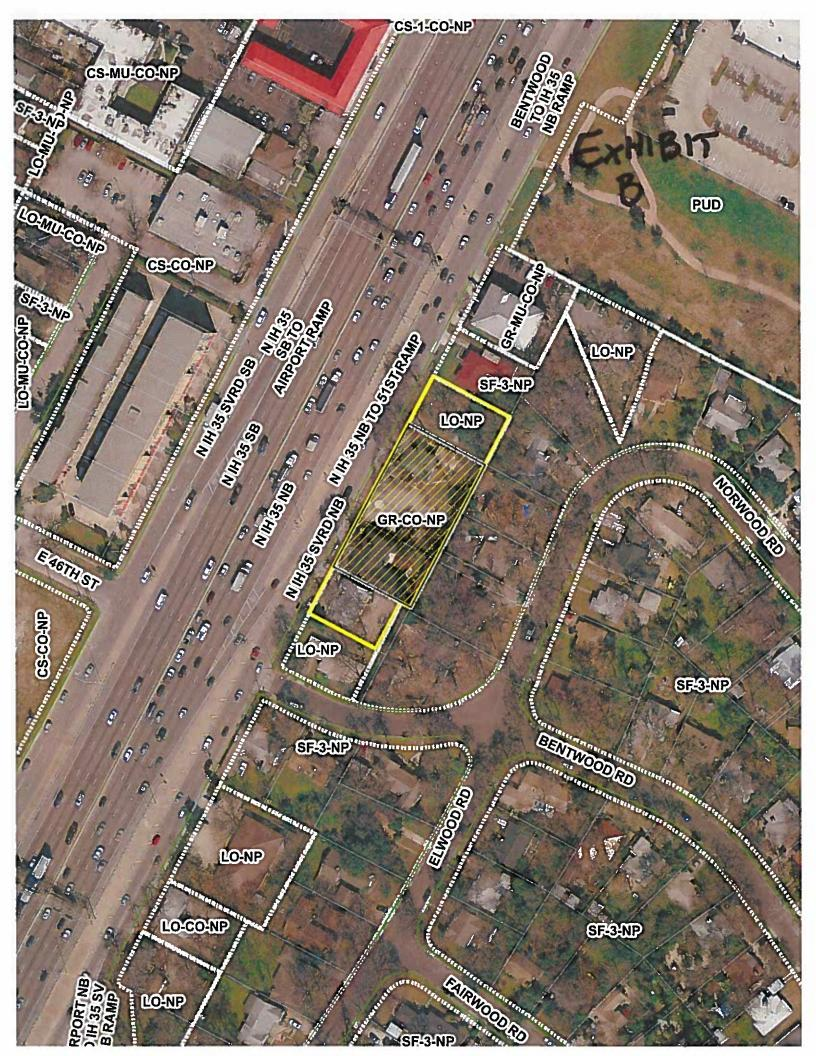
This product is for informational purposes and may not have been prepared for or be suitable for legal, engineering, or surveying purposes. It does not represent an on-the-ground survey and represents only the approximate relative location of property boundaries.



This product has been produced by CTM for the sole purpose of geographic reference. No warranty is made by the City of Austin regarding specific accuracy or completeness.



Created: 5/10/2019



Zoning Case No. Cl4r-87-087

RESTRICTIVE COVENANT

4 28 0165

Owner:

Emerald Wray

3454 Pá 9845

11.00 INDX 99-DOC4 4640.95-CHKE

Owner's Address:

8805 Old Manor Road, Austin, Texas 78724

Consideration: One and No/100 Dollars (\$1.00) and other good and valuable consideration paid by the City of Austin to the Owner, the receipt and sufficiency of which

is acknowledged.

Property:

Lots 3, 4 and 5 of Delwood Section 2, Block G, of record in Book 4, Page 282B of the Plat Records of

Travis County, Texas.

Owner of the Property, for the consideration, impresses the Property with these covenants and restrictions running with the

The Property shall be limited to the following use types, as defined in the Austin City Code:

Commercial Uses:

Administrative and Business Offices Arts and Crafts Studio (Limited) Business Support Services Consumer Convenience Services General Retail Sales (Convenience) Hotel-Motel Medical Offices Personal Improvement Services Personal Services Professional Offices

Civic Uses:

Day Care Services (General) Day Care Services (Limited) Day Care Services (Commercial) Public Primary Educational Pacilities Public Secondary Educational Facilities Religious Assembly

- Development of the Property shall be subject to the Site Development Regulations of "LR" zoning district, as set forth in Section 2479 of Chapter 13-2A of the Austin City
- Upon passage of a Conditional Overlay Ordinance by the City Council which imposes a conditional overlay district on the Property and which provides for conditions identical to those imposed by this Restrictive Covenant, then the provisions of this restrictive covenant shall terminate automatically. Owner shall not object to the conditions imposed on the Property by such Conditional Overlay Ordinance. 3. Ordinance.
- If any person or entity shall violate or attempt to violate this agreement and covenant, it shall be lawful for (a) the City of Austin, a municipal corporation, its successors and assigns, or (b) any person or persons owning real property within 300 feet of the Property to prosecute proceedings at law or in equity, against such person or entity violating or attempting to violate such agreement or covenant, to prevent the

1

REAL PROPERTY RECORDS Travis County, Texas

> 10416 0799

person or entity from such actions, and to collect damages for such actions.

- 5. If any part of this agreement or covenant shall be declared invalid, by judgment or court order, the same shall in no way affect any of the other provisions of this agreement, and such remaining portion of this agreement shall remain in full effect.
- 6. If at any time the City of Austin, its successors or assigns, fails to enforce this agreement, whether or not any violations of it are known, such failure shall not constitute a waiver or estoppel of the right to enforce it.
- 7. Except as provided in Paragraph 3 of this Restrictive Covenant, this agreement may be modified, amended, or terminated only by joint action of (a) a majority of the members of the City Council of the City of Austin, or such other governing body as may succeed the City Council of the City of Austin, and (b) the owner(s) of the Property at the time of such modification, amendment or termination.

All citations to the Austin City Code shall refer to the Austin City Code of 1981, as amended from time to time, unless otherwise specified.

When the context requires, singular nouns and pronouns include the plural.

EXECU	TED	this	5th	day	of	August		1987.	
							. 0	1.9h11	
					1	Emerald W	ray	N MSa	7
THE S	STATE	OP	TEXAS		5			Ç	/

E STATE OF TEXAS

This instrument was acknowledged before me on August 5th, 1987, by Emerald Wray.

LINDA RONEY MCATEER
Notary Public
STATE OF TEXAS

Lay Corm. Exp. July 17, 1982

Notary Public, State of Texas Notary's name (printed):

Notary's commission expires:

14R87087.RC1

2

Zoning Case No. C14r-87-087

RESTRICTIVE COVENANT

Owner: Emerald Wray

Owner's Address: 8805 Old Manor Road, Austin, Texas 78724

Consideration: One and No/100 Dollars (\$1.00) and other good and valuable consideration paid by the City of Austin to the Owner, the receipt and sufficiency of which is acknowledged.

Property: Tract 1: Lot 3 of Delwood Section 2, Block G, of record in Book 4, Page 282B of the Plat Records of Travis County, Texas.

Tract 2: Lot 4 of Delwood Section 2, Block G, of record in Book 4, Page 282B of the Plat Records of Travis County, Texas.

Tract 3: Lot 5 of Delwood Section 2, Block G, of record in Book 4, Page 282B of the Plat Records of Travis County, Texas.

Owner of the Property, for the consideration, impresses the Property with these covenants and restrictions running with the land:

- 1. Tracts 1, 2, and 3 of the Property shall be considered a single site when any modifications of all or part of the Site Plan approved for those tracts, as part of Zoning Case No. C14r-87-087, are reviewed administratively in accordance with Sections 6100 through 6199 of Chapter 13-2A of the Austin City Code, so that any such review shall require review of all of Tracts 1, 2, and 3 as a single site. This provision exists in spite of the definition of site in Section 1334 of Chapter 13-2A of the Austin City Code.
- 2. If any person or entity shall violate or attempt to violate this agreement and covenant, it shall be lawful for the City of Austin, a municipal corporation, its successors and assigns, to prosecute proceedings at law or in equity, against such person or entity violating or attempting to violate such agreement or covenant, to prevent the person or entity from such actions, and to collect damages for such actions.
- 3. If any part of this agreement or covenant shall be declared invalid, by judgment or court order, the same shall in no way affect any of the other provisions of this agreement, and such remaining portion of this agreement shall remain in full effect.
- 4. If at any time the City of Austin, its successors or assigns, fails to enforce this agreement, whether or not any violations of it are known, such failure shall not constitute a waiver or estoppel of the right to enforce it.
- 5. This agreement may be modified, amended, or terminated only by joint action of both (a) a majority of the members of the City Council of the City of Austin, or such other governing body as may succeed the City Council of the City of Austin, and (b) by the owner(s) of the Property at the time of such modification, amendment or termination.

Emeral

THE STATE OF TEXAS

This instrument was acknowledged before me on <u>August 5</u>
_____, 1987, by Emerald Wray.

LINDA RONEY-MCATEER
Hotary Public
STATE UP-1EXAS

My Corpn. Erp. July 17, 1989

Notary Public, State of Texas Notary's name (printed):

Notary's commission expires:

14R87087-RC2

2

Maria Andrea Andrea Andrea Andrea Andrea One and Andrea An

RECORDER'S MEMORANDUM:
At the time of recordesion, lits imbrument was found to be inadequate for the beat plottaphic reproduction because of itselfatility, casbon or photo copy, discoloring page shillity, casbon or photo copy, discoloring page shilling, and changes were present at the time the instrument was filed and recorded.

STATE OFFICIAS

I havely certify that this inglement was FREE to
the date and at the line stamped beam by any will
use day RECORDE, in the Valence and Free of the
passed RECORDS of Traits County, Jesus, on

SEP 15 1987



FILED

1987 SEP 15 PH 3: 06

COUNTY CLERIC TRAVIS COUNTY, TEXAS

AFTER RECORDING PLEASE RETURN TO:

CITY OF AUSTIN DEPT. OF LAW P. O. BOX 1088 AUSTIN, TEXAS 78787-8828

10416 0803

ATTN: Lupita Areliano



May 8, 2019



Greg Guernsey, Director of Planning and Zoning Department One Texas Center 505 Barton Springs Rd. Austin, TX 78704

RE: Addition of Termination of Restrictive Covenants to Zoning Case #C14-2019-0046.SH and Neighborhood Plan Amendment #NPA-2019-0012.01.SH

Mr. Guernsey,

We are requesting the attached Application for Termination of Restrictive Covenants be added to our current Zoning Case (C14-2019-0046.SH) and our current Neighborhood Plan Amendment (NPA-2019-0012.01.SH). The restrictive covenant in question will prohibit certain land uses, which will be counter to the use proposed in the Zoning Case and the Neighborhood Plan Amendment. Terminating the outdated Restrictive Covenant will allow the proposed development to move forward and allow the land to be developed to its highest and best use.

Thank you for your consideration and feel free to reach out to me, should you or your staff have any questions.

Sincerely,

Megan Lasch

O-SDA Industries, LLC 5501-A Balcones Dr. #302

Austin, TX 78731