ZONING CHANGE REVIEW SHEET

<u>CASE</u>: C14-2019-0100 – 7505 Cooper Lane <u>DISTRICT</u>: 2

ZONING FROM: DR; SF-2 ZONING TO: SF-6

ADDRESSES: 7501, 7503, 7505, 7507, 7509, and 7511 Cooper Lane

SITE AREA: 9.85 acres

<u>PROPERTY OWNERS:</u> Estate of Nelma Mueller (Donnie Carter and Darlene Graber, Independent Executors); Donnie Carter

APPLICANT / AGENT: David Weekley Homes (Evan Caso)

CASE MANAGER: Wendy Rhoades (512-974-7719, wendy.rhoades@austintexas.gov)

STAFF RECOMMENDATION:

The Staff recommendation is to grant townhouse and condominium residence (SF-6) district zoning. The basis of Staff's recommendation is provided on page 2.

The Restrictive Covenant includes all recommendations listed in the Neighborhood Traffic Analysis memo, dated October 1, 2019, as provided in Attachment A.

ZONING AND PLATTING COMMISSION ACTION / RECOMMENDATION:
October 1, 2019: APPROVED SF-6 DISTRICT ZONING, WITH THE CONDITIONS
OF THE NEIGHBORHOOD TRAFFIC ANALYSIS, AS STAFF RECOMMENDED, BY
CONSENT

[H. SMITH; N. BARRERA-RAMIREZ – 2ND] (10-0) 1 VACANCY ON THE COMMISSION

CITY COUNCIL ACTION:

November 14, 2019:

October 31, 2019: APPROVED A POSTPONEMENT REQUEST BY THE NEIGHBORHOOD TO NOVEMBER 14, 2019. VOTE: 10-0, COUNCIL MEMBER CASAR – OFF THE DAIS.

ORDINANCE NUMBER:

ISSUES:

None at this time.

CASE MANAGER COMMENTS:

The subject rezoning area consists of six platted lots that contain one occupied single family residence (7511 Cooper Lane) and multiple structures that are either used for storage purposes or are vacant. The Cooper Lane frontage contains five of the six lots and is zoned single family residence – standard lot (SF-2) district. One flag lot extending from Cooper Lane is zoned development reserve (DR) district and comprises a majority of the rezoning area. Recently constructed condominiums are directly north (SF-6-CO), an undeveloped tract with South First Street frontage is to the east (DR), an undeveloped property approved for condominiums is to the south (SF-6-CO), and single family residences on large lots and tracts, and an event production business are to the west (DR). *Please refer to Exhibits A* (*Zoning Map*), *A-1* (*Aerial View*) and *B* (*Recorded Plats*).

The Applicant proposes to rezone the property to the townhouse and condominium residence (SF-6) district as the first step in constructing up to 98 condominium units. SF-6 zoning allows for the ability to introduce a different type of housing to the area, yet condominiums, including those recently constructed on Cooper Lane can have more of a single family appearance, and be compatible with the existing single family residences in the vicinity. In 2014, a similarly situated property directly north received approval for SF-6-CO zoning and was recently constructed (Cooper Lane Condominiums). The Owner was required to widen the pavement to accommodate a dedicated left turn lane into the property, and this is consistent with the requirements outlined in the attached Neighborhood Traffic Analysis. The adjacent property to the south was rezoned to SF-6-CO in December 2015 and is currently in the site plan review process for 30 stand-alone condominium units on 4.67 acres.

BASIS OF RECOMMENDATION:

1. The proposed zoning should be consistent with the purpose statement of the district sought.

The townhouse and condominium residence (SF-6) district is intended as an area for moderate density single family, duplex, two-family, townhouse and condominium use. The Applicant intends to develop the property with a condominium project consisting of standalone condominium units per structure.

- 2. Zoning changes should promote an orderly and compatible relationship among land uses.
- 3. Zoning should be consistent with approved and existing residential densities.

This is a case of residential infill in a lower density residential area that has recent approvals and pending zoning changes for more compact development. There will be an impact on Cooper Lane with additional vehicle trips, and like the adjacent condominiums to the north, the Owner will be responsible for right-of-way dedication and a separate left-turn lane for entering site traffic.

In the broader city-wide context, SF-6 zoning is a reasonable option for multiple-acre parcels developed or redeveloped as residential infill. As indicated in the purpose statement of the

district, SF-6 can be a transition to single-family residential – reflecting it is an appropriate and compatible use.

In conclusion, Staff believes the proposed SF-6 zoning and condominium development is compatible with the single-family character of the area that now includes two similarly situated condominium projects on the east side of Cooper Lane and one proposed zoning change on the west side.

EXISTING ZONING AND LAND USES:

	ZONING	LAND USES
Site	DR; SF-2	Six single family residences; Undeveloped
North	SF-6-CO; SF-2	Condominiums - detached; Single family residences in the
		Buckingham Estates Phase 2 Section 1 subdivision
South	SF-6-CO; DR	Residences and outbuildings on large tracts (1 lot
		approved for SF-6-CO with site plan in review, see
		Related cases section)
East	DR	Undeveloped
West	NO-MU-CO; SF-6-	Religious assembly; Telecommunications tower; Pipeline
	CO; DR	easement; Residences and outbuildings on large tracts (1
		tract proposed for SF-6, see Related cases section); Event
		production / custom fabrication

AREA STUDY: Not Applicable NTA: Is required – Please refer to Attachment A

WATERSHED: South Boggy Creek – Suburban

CAPITOL VIEW CORRIDOR: No SCENIC ROADWAY: No

NEIGHBORHOOD ORGANIZATIONS:

39 – Matthews Lane Neighborhood Association 511 – Austin Neighborhoods Council

627 – Onion Creek Homeowners Association

742 – Austin Independent School District 1228 – Sierra Club, Austin Regional Group

1363 – SEL Texas 1374 – Friends of Williams Elementary

1424 – Preservation Austin 1429 – Go!Austin / Vamos!Austin (GAVA) – 78745

1528 – Bike Austin 1530 – Friends of Austin Neighborhoods

1531 – South Austin Neighborhood Alliance 1550 – Homeless Neighborhood Association

1578 – South Park Neighbors 1616 – Neighborhood Empowerment Foundation

SCHOOLS:

Williams Elementary School Bedichek Middle School Crockett High School

AREA CASE HISTORIES:

NUMBER	REQUEST	COMMISSION	CITY COUNCIL	
C14-2019-0090 -	DR to SF-6	To Grant, as requested	Scheduled for	
7410 Cooper Ln			10-17-2019.	
C14-2015-0061 -	DR; SF-2 to	Apvd SF-6-CO w/CO	Apvd SF-6-CO as	
Townbridge Homes	SF-6	for 10' vegetative	ZAP recommended,	
Rezoning – 7513		buffer and bike/ped	w/an add'l condition to	
and 7603 Cooper		connections along the	prohibit gated access	
Ln		north, east and south	on the property	
		sides	(12-17-2015).	
C14-2015-0129 -	SF-2-CO to SF-	Apvd SF-3-CO w/CO	Apvd SF-3-CO as	
7804 Cooper Ln	3-CO	limited to 4 units and	ZAP recommended,	
		prohibiting access to	w/an add'l condition to	
		Cooper Ln	limit the number of	
			driveways to 1 on	
			Dittmar Rd	
			(4-24-2016).	
C14-2014-0052 -	DR; SF-2 to SF-	To Grant SF-6-CO	Apvd as SF-6-CO with	
Cooper Lane	6-CO, as	w/CO for a max of 65	a Restrictive Covenant	
Rezoning – 7405,	amended	units, 25' vegetative	as Commission	
7409 and 7415		buffer along the north	recommended (8-28-	
Cooper Ln		property line, restrict	2014). <u>Note</u> : Site plan	
		uses to sf,	apvd for 65 two-story	
		townhouse/condo, and	condos w/drives,	
		the conds. of the	sidewalks, utilities,	
		Neighborhood Traffic	drainage and other	
		Analysis, and add'l	associated	
		conds. for full access to	improvements on 9.86	
		Sir Gawain, sidewalks	acres.	
		to Sir Gawain and		
		Cooper Ln, stub-out to		
		property to south		
		between Lots 43 and 54		
		(refer to Concept Plan),		
		traffic calming device		
		on private street close		
		to Sir Gawain, and		
		secondary entrance/exit		
C1 4 201 4 00 40	00.00 . 7.55.4	to Cooper Ln.	A 11/00 1 000	
C14-2014-0049 –	CS-CO to MF-1	To Grant MF-1-CO	Apvd MF-1-CO as	
Cooper Villas –		w/CO prohibiting	ZAP recommended	
7805 Cooper Ln	DD 10 CG	residential uses	(6-26-2014).	
C14-05-0161 –	DR; LO to CS	To Grant CS-CO for	Apvd CS-CO and MF-	
Prunty Tracts –	for Tract 1; MF-	convenience storage	1-CO as ZAP	
7720 S 1st St;	1 for Tract 2	and plant nursery and	recommended (12-15-	

7801-7805 Cooper		all W/LO uses on Tract	2005). <u>Note</u> : Site Plan
Ln; 630-640		1, and MF-1-CO for	apvd for 41 one-story
Dittmar Rd		Tract 2; 2,000 trips	condo units w/parking,
		across Tracts 1 & 2	pond, rain garden, pool
			& amenity center on
			3.82 acres.
C14-02-0069 -	DR to LO	To Grant NO-MU-CO	Apvd NO-MU-CO as
New Life Assembly		w/CO limited to day	ZAP recommended
of God, Inc. – 7612		care (general) and	(8-29-2002).
Cooper Ln		permitted SF-2 uses	
		with building and	
		impervious cover	
		limited to SF-2	
		development	
		regulations.	
C14-02-0039 -	DR to SF-6	To Grant SF-6-CO, to	Apvd SF-6-CO zoning
Della – $7600 \frac{1}{2}$		allow for a	as ZAP recommended
Cooper Ln		telecommunications	(6-27-2002).
		tower, with SF-2	
		development standards.	
C14-02-0018 -	DR to MF-1	Withdrawn	Not Applicable
Della – 7600 ½			
Cooper Ln			

RELATED CASES:

The property was annexed into the City limits on November 15, 1984 (C7A-83-017 A).

The property is platted as Lot 1, Cooper Lane Addition, a subdivision recorded in November 1962 and Lots 1-A, 2-A, 3-A, 4-A and 5-A, Resubdivision of Lot 2, Cooper Lane Addition, a subdivision recorded in December 1972 (C8S-62-134 and C8S-72-332).

EXISTING STREET CHARACTERISTICS:

Name	ROW	Pavement	Classification	Sidewalks	Bicycle Route	Capital Metro
						(within ¼ mile)
Cooper Lane	60 feet	20 feet	ASMP level 2 (Residential	No	Yes	None
			Collector)			

According to the Austin 2014 Bicycle Plan approved by Austin City Council in November 2014, a shared lane bike facility is recommended for Cooper Lane.

OTHER STAFF COMMENTS:

Comprehensive Planning

This rezoning case is located on the east side of Cooper Lane, on several lots that are not located within the boundaries of a neighborhood planning area. The property is approximately **9.85 acres** in size and contains two houses and approximately 9.15 acres of undeveloped land. Surrounding land uses include a single family subdivision and a convenience storage facility to the north; to the south is undeveloped land and single family housing; to the east is undeveloped land and a single family subdivision; and the west is a small farm and a single family subdivision. The proposal is to retain the existing two houses on the property and develop the rest of the property into 98 unit townhouse/condominium project, under Zone SF-6 development standards.

Connectivity

The Walkscore for this site is **31/100**, **Car-Dependent**, meaning most errands require a car. A CapMetro stop is located on South 1st Street, within 2,100 linear feet from the site. There are no public sidewalks or bike lanes located along Cooper Lane, which is a narrow rural road. The mobility and connectivity options in the area are limited.

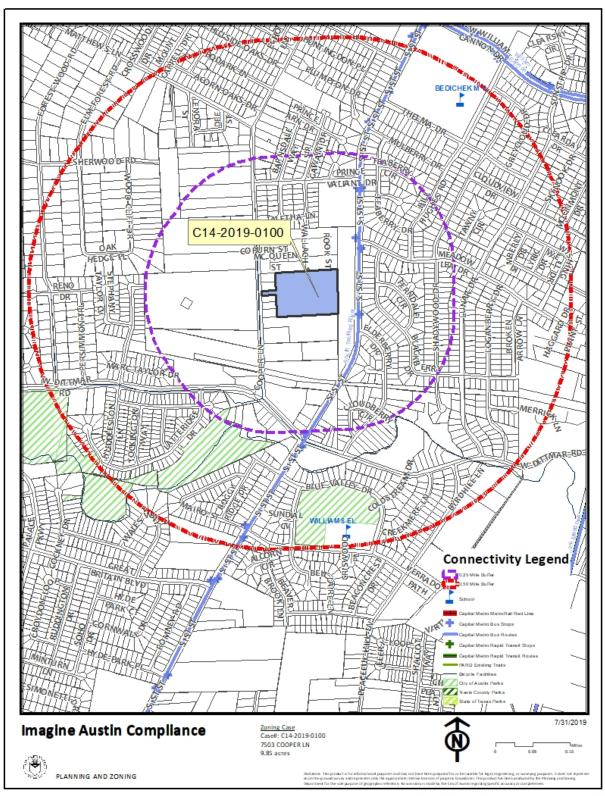
Imagine Austin

The property is not located along an Activity Center or Corridor. The following Imagine Austin policies are applicable to this case:

- **LUT P4.** Protect neighborhood character by directing growth to areas of change that include designated redevelopment areas, corridors and infill sites. Recognize that different neighborhoods have different characteristics and new and infill development should be sensitive to the predominant character of these communities.
- **LUT P5.** Create healthy and family-friendly communities through development that includes a mix of land uses and housing types and affords realistic opportunities for transit, bicycle, and pedestrian travel and provides both community gathering spaces, parks and safe outdoor play areas for children.
- **HN P1.** Distribute a variety of housing types throughout the City to expand the choices able to meet the financial and lifestyle needs of Austin's diverse population.

The Austin Strategic Housing Blueprint, which is an amendment to Imagine Austin, includes goals for affordable housing in every City Council district. Some of these goals include: (1) preventing households from being priced out of the Austin; (2) providing an affordable

housing choice; and (3) protecting diverse communities. While this residential project does not identify as an affordable housing project, it will provide much needed missing middle housing (condos or townhouses). Based on this project providing much needed missing middle housing, but lacking nearby mobility options (public sidewalks, bike lanes) it appears to only partially support the some of the policies of the Imagine Austin Comprehensive Plan.



Document Path: G: Projects_and_Progemis/imagineAustin/Compliance Review/Compliance maps/C142019

Drainage

The developer is required to submit a pre- and post-development drainage analysis at the subdivision and site plan stage of the development process. The City's Land Development Code and Drainage Criteria Manual require that the Applicant demonstrate through engineering analysis that the proposed development will have no identifiable adverse impact on surrounding properties.

Environmental

The site is not located over the Edwards Aquifer Recharge Zone. The site is in the South Boggy Creek Watershed of the Colorado River Basin, which is classified as a Suburban Watershed by Chapter 25-8 of the City's Land Development Code. The site is in the Desired Development Zone.

Under current watershed regulations, development or redevelopment on this site will be subject to the following impervious cover limits:

Development Classification	% of Gross Site Area	% of Gross Site Area with Transfers
Single-Family	50%	60%
(minimum lot size 5750 sq. ft.)		
Other Single-Family or Duplex	55%	60%
Multifamily	60%	70%
Commercial	80%	90%

According to floodplain maps there is no floodplain within or adjacent to the project location.

Standard landscaping and tree protection will be required in accordance with LDC 25-2 and 25-8 for all development and/or redevelopment.

At this time, site specific information is unavailable regarding vegetation, areas of steep slope, or other environmental features such as bluffs, springs, canyon rimrock, caves, sinkholes, and wetlands.

Under current watershed regulations, development or redevelopment requires water quality control with increased capture volume and control of the 2 year storm on site.

Impervious Cover

The maximum impervious cover allowed by SF-6 zoning district is 55%, a consistent figure between the *zoning and watershed* regulations.

Site Plan and Compatibility Standards

Site plans will be required for any new development other than single-family or duplex residential.

Any development which occurs in an SF-6 or less restrictive zoning district which is located 540 feet or less from property in an SF-5 or more restrictive zoning district will be subject to compatibility development regulations.

Any new development is subject to Subchapter E. Design Standards and Mixed Use. Additional comments will be made when the site plan is submitted.

FYI: Additional design regulations will be enforced at the time a site plan is submitted.

COMPATIBILITY STANDARDS

The site is subject to compatibility standards due to the adjacency of single family residences to the west and south. The following standards apply:

- No structure in excess of two stories or 30 feet in height may be constructed within 50 feet of the property line.
- For a structure more than 100 feet but not more than 300 feet from property zoned SF-5 or more restrictive, height limitation is 40 feet plus one foot for each 10 feet of distance in excess of 100 feet from the property zoned SF-5 or more restrictive.
- An intensive recreational use, including a swimming pool, tennis court, ball court, or playground, may not be constructed 50 feet or less from property in an SF-5 or more restrictive zoning district.

DEMOLITION AND HISTORIC RESOURCES

The applicant is responsible for requesting relocation and demolition permits once the site plan is approved. The City Historic Preservation Officer will review all proposed building demolitions and relocations prior to site plan approval. If a building meets city historic criteria, the Historic Landmark Commission may initiate a historic zoning case on the property.

Transportation

The Austin Strategic Mobility Plan (ASMP) adopted 04/11/2019, calls for 78 feet of right-of-way for Cooper lane. Additional right-of-way may be required at the time of subdivision and / or site plan. A traffic impact analysis was not required for this case because the traffic generated by the proposed zoning does not exceed the threshold of 2,000 vehicle trips per day [LDC 25-6-113].

A Neighborhood Traffic Analysis is required for this project. The NTA requires three (3) consecutive 24 hour tube counts, preferably on Tuesday, Wednesday, and Thursday, during a non-holiday week when school is in session. Please contact South Area Development Engineer Justin Good (Justin.Good@austintexas.gov) to discuss the location of the tube counts. Results are provided in Attachment A [LDC 25-6-114].

Water and Wastewater

The landowner intends to serve the site with City of Austin water and wastewater utilities. The landowner, at own expense, will be responsible for providing any water and wastewater utility improvements, offsite main extensions, utility relocations and or abandonments required by the land use. The water and wastewater utility plan must be reviewed and approved by Austin Water for compliance with City criteria and suitability for operation and maintenance.

Depending on the development plans submitted, water and or wastewater service extension requests may be required. All water and wastewater construction must be inspected by the City of Austin.

The landowner must pay the City inspection fee with the utility construction. The landowner must pay the tap and impact fee once the landowner makes an application for a City of Austin water and wastewater utility tap permit.

INDEX OF EXHIBITS, ATTACHMENT AND CORRESPONDENCE TO FOLLOW

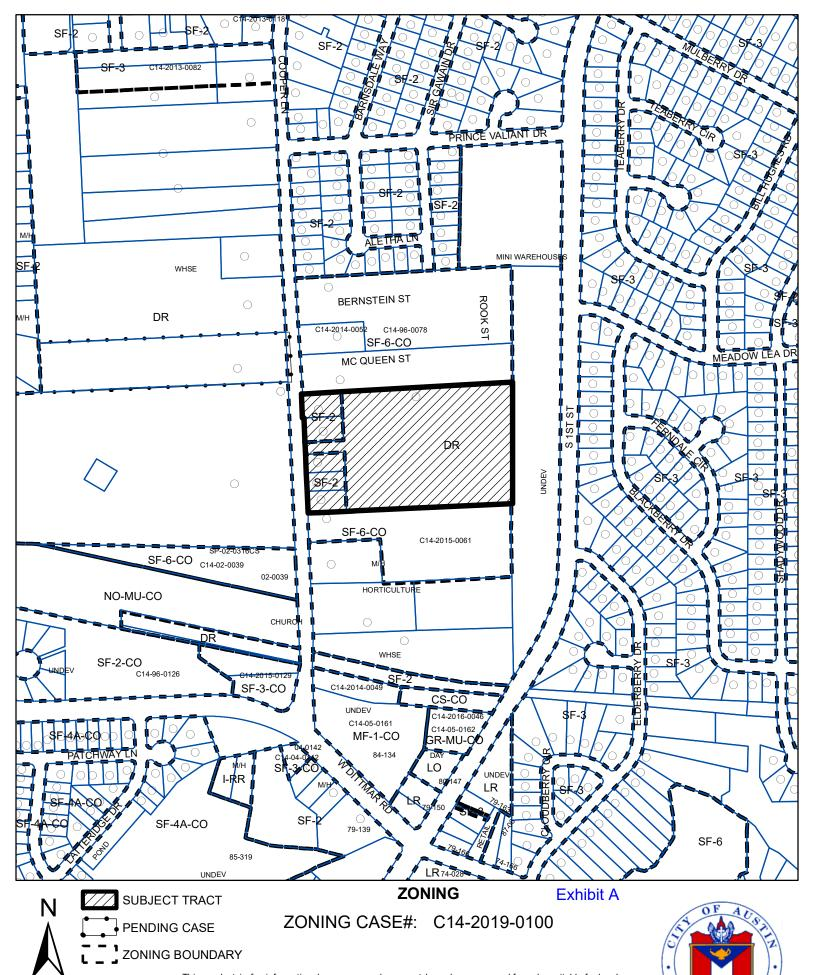
Exhibits A and A-1: Zoning Map and Aerial View

Exhibit B: Recorded Plat

Attachment A: Neighborhood Traffic Analysis memo

Questions and Answers – ZAP Commission

Correspondence Received



This product is for informational purposes and may not have been prepared for or be suitable for legal, engineering, or surveying purposes. It does not represent an on-the-ground survey and represents only the approximate relative location of property boundaries.

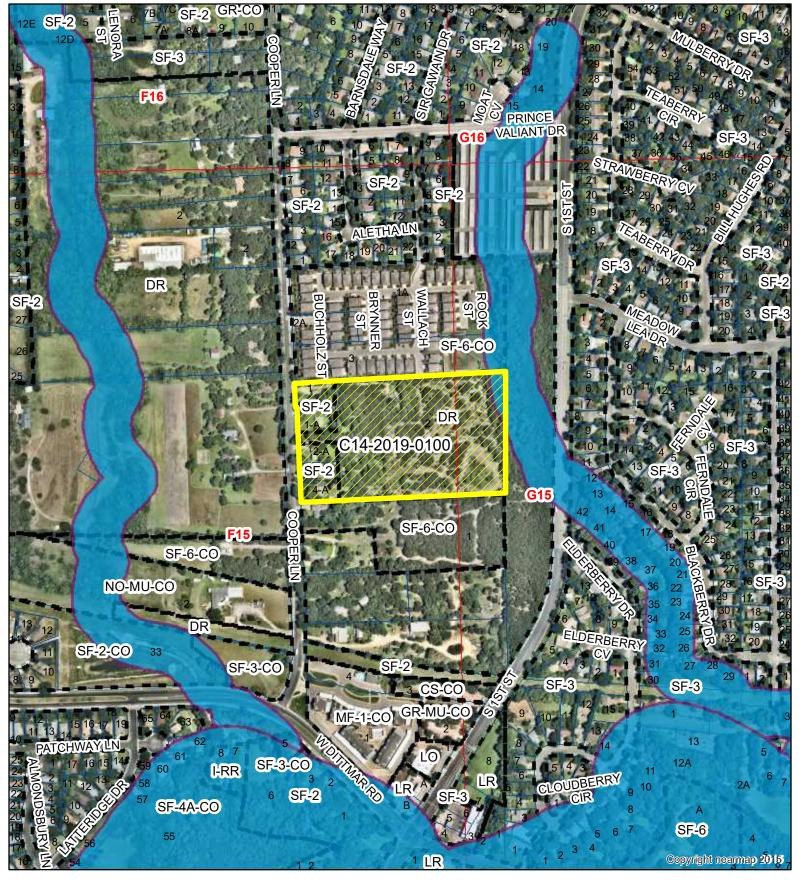
1 " = 400 '

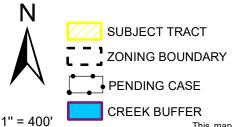
This product has been produced by CTM for the sole purpose of geographic reference. No warranty is made

This product has been produced by CTM for the sole purpose of geographic reference. No warranty is made by the City of Austin regarding specific accuracy or completeness.

Created: 8/16/2019

UNDED





7505 COOPER LANE

Exhibit A - 1

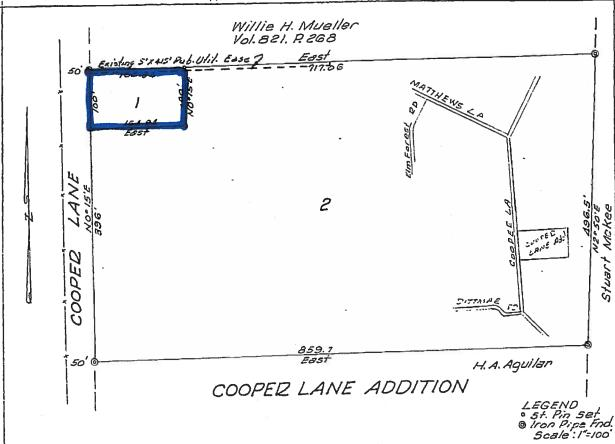
ZONING CASE#: C14-2019-0100

LOCATION: 7501 - 7511 COOPER LANE

SUBJECT AREA: 9.85 Acres GRID: F15

MANAGER: Wendy Rhoades

OF AUSTZ



STATE OF TEXAS COUNTY OF TRAVIS

I, Miss Emilie Limberg, Clerk of the county court within and for the county and state aforesaid, do hereby certify that the within and foregoing instrument of writing with its certificate of auther instrument of writing with its certificate of authentication was filled for record in my office on the 19 day of 100 AD 1962 at 10:35 ofclock AM, and duly recorded on the 19 day of 100 AD 1962 at 10:35 ofclock AM, in the Plat Records of said county in Book 16 at Page 48.

WITHESS MY HAND AND SEAL of the court of said county, the date last written above. Miss Builie Limberg, Clerk County Court, Travis County, Texas...

Elice

STATE OF TEXAS COUNTY OF TRAVIS

I, Miss Emilie Limberg Clerk of the county
I, Miss Emilie Limberg Clerk of the county
court, within and for the county and state aforesaid,
do hereby certify that on the 19 day of 10 A
1962 the Countssioner's Court of Travis County, Texas, passed an order authorizing the filing for record of this plat, and that said order has been duly entered in the minutes of said court in Book 3 at page 352.

MEMISS MY HANDLAND SEAL of the County Court of said chinty, this the 19 day of Translation AD 1962. His Pairle Limberg, Clerk County Court, Travis County, Trais

By Blayden Deputy

"In approving this plat by the Commissioner's Court of Travis County, Texas, it is understood that the building of all streets, roads or other public thoroughfares shall be the responsibility of the owner and/or developer of the tract of land covered by this plat, in accordance with plans and specifications prescribed by the Commissioners Court of Travis County, Texas, and the Commissioner's Court of Travis County, Texas, assumes no obligation to build any of the streets, roads or other public thoroughfares shown on this plat, or any bridges or culverts in connection therewith."

SEPTIO TAY MOTE: Each house constructed in this

STATE OF TEXAS

COUNTY OF TRAVIS: KNOW ALL MEN BY THESE PRESENTS COUNTY OF TRAVIS: KNOW ALL MEN BY THESE PRESENTS
That we, Johnnie Lee Mueller and wife, Nelma Mueller,
owners of that certain 9.9/ acre tract of land out of the
William Cannon League in Travis County, Texas, conveyed to
us by deed of record in Vol. 829 at Page /53 heed Records
of Travis County, Texas, do hereby subdivide said tract in
accordance with the attached plat, said subdivision to be
accordance with the attached plat, said subdivision to be
though as COUPER LANE ADDITION, and we do hereby dedicate to
the public the streets and easements shown hereon.
WITHESS UUR HANDS, THIS THE / 5f DAY OF OCTOBER,
A.D. 1962.

A.D. 1962. Johnwie du Mueller Johnnie Lee Mueller Melma Mueller Nelma Mueller 0

STATE OF TEXAS COUNTY OF TRAVIS

Before me the undersigned authority on this day personally appeared Johnnie Lee Mueller and Nelma Mueller, his wife, both known to me to be the persons whose names his wife, both known to me to be the persons whose hauses are subscribed to the foregoing instrument, and the said Johnnie Lee Mueller acknowledged to me that he executed the same for the purposes and consideration therein expressed. The said Nelma Mueller, wife of the said Johnnie Mueller, having been examined by me privily and apart from her husband, and having the same fully explained to her, acknowledged such instrument to be her act and deed, and declared to me that she had willingly signed the same for the purposes and considerations therein expressed, and that she did not wish to retract it. 1.54

GIVEN UNDER MY HAND AND SEAL OF OFFICE this the day of October 19 1962. Notary Public in and for Travis County,

ACCEPTED AND AUTHORIZED FOR RECORD

By the Planning Commission of the City of Austin, AD 1962.

Texas, on the day of

Date:

RECEIVED Planame Derk Ohy or Assum

CC7 19.2

APPROVED FOR ACCEPTANCE

Director of Planning

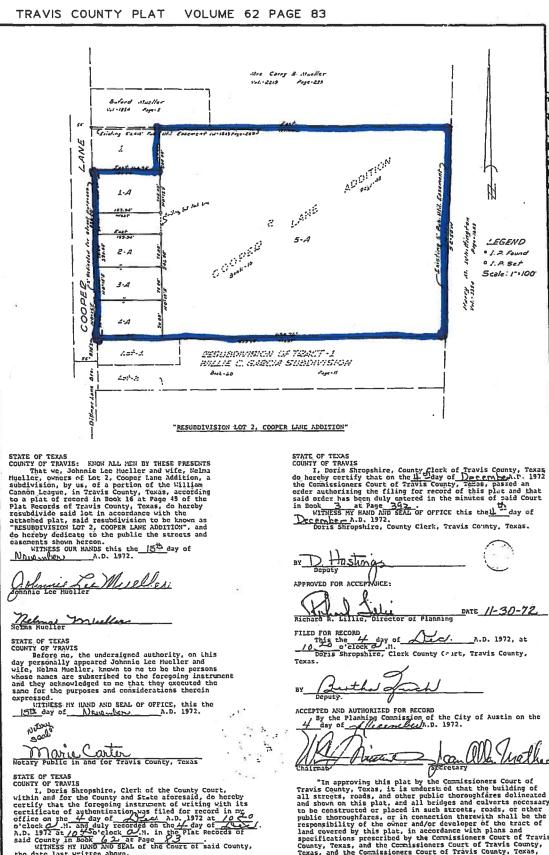
FILED FOR RECORD

This the 19 day of 100 at 1962 at 18:30 otclock AM

Miss Emilia Limberg, Clerk County Court, Travis County, Texas

Prent

EXCIBITIO RECOLDED



£23

the date last written above.
Doris Shropshire, Clerk County Court, Travis County,

SURVEYED BY

DATE 9-26-72

"In approving this plat by the Commissioners Court of Travis County, Toxas, it is understied that the building of all streets, roads, and other public thoroughfares delineated and shown on this plat, and all bridges and culverts necessary to be constructed or placed in such streets, roads, or other public thoroughfares, or in connection therewith shall be the responsibility of the owner and/or devaloper of the tract of land covered by this plat, in accordance with plans and specifications prescribed by the Commissioners Court of Travis County, Toxas, and t

NOTE:

No lot in this subdivision shell be occupied until water satisfactory for human consumption is available from a source on the land, a community source, or a public utility source, in adequate supply for family use, and operation of a septic tank. Said septic tank system to have a capacity of not less than 750 gallons with a drain field of not less than 300 square feet, and shall be installed in accordance with the regulations of the City-County Health Officer, and shall be inspected and approved by such officer. This restriction is enforced by the City of Austin-Travia County Health Unit and/or the subdivider. ATTROOM. LITTUTE TO APPLIE FATULY RENDEWE CHI.

EXHIBIT B KECOECED

C85-72-332



MEMORANDUM

To: Wendy Rhoades, Case Manager

CC: Evan Caso, Chris Blackburn, Amber Mitchell, Joan Jenkins, EIT

FROM: Justin Good, P.E. **DATE:** October 1, 2019

SUBJECT: Neighborhood Traffic Analysis for 7505 Cooper Lane

Zoning Case # C14-2019-0100

The Transportation Development Services division has performed a Neighborhood Traffic Analysis for the above referenced case and offers the following comments.

The 9.85-acre tract is located in south Austin at 7505 Cooper Lane. The site is currently zoned Single Family Residence (SF-2) and Development Reserve (DR). The east is predominately zoned DR with SF-6 zones to the north and south. The DR zoning is vacant. The zoning request is for Townhouse and Condominium residence (SF-6).

Roadways

The tract proposes access to Cooper Lane. Cooper Lane is classified as a residential collector and would provide the main access to the site. The roadway currently has 60 feet of right-of-way and 20 feet of pavement. The roadway has two-lanes without curb and gutter and no sidewalks. The average 24-hour count traffic volume on Cooper Lane was 3,194 vehicles per day, based on data collected from August 27, 2019 to August 29, 2019.

Trip Generation and Traffic Analysis

Based on the Institute of Transportation Engineer's <u>Trip Generation Manual, 10th Edition</u>, the proposed 98 unit multi-family development, with the requested zoning of SF-6, will generate 857 vehicle trips per day.

Table 1.				
Land Use	Size	Unadjusted Trip Generation		
Multifamily Housing (Low- Rise)	98 units	857		
TOTAL		857		

Attachment A

Table 2 represents the expected distribution of the 857 trips:

Table 2			
Street	Traffic Distribution by Percent		
Copper Lane	100%		
TOTAL	100%		

Table 3 represents a breakdown of existing traffic on Cooper Lane, proposed site traffic, total traffic after development, and percentage increase in traffic on Cooper Lane.

Table 3					
Street	Existing Traffic (vpd)	Proposed New Site Traffic to each Roadway	Overall Traffic	Percentage Increase in Traffic	
Cooper Lane	3,194	857	4,051	21%	

According to Section 25-6-116 of the Land Development Code, streets which have pavement width of less than 30 feet are considered to be operating at an undesirable traffic level if the average daily traffic volume for such roadways exceeds 1,200 vehicles per day. Based on the values in Table 3, Cooper Lane is currently operating at an undesirable level and will continue to do so with proposed site traffic. In order to account for increased stress on the surrounding traffic network due to site traffic, recommendations for mitigations and improvements are presented in the following section.

Recommendations/Conclusions

- 1. At time of subdivision or site plan, a total of 39 feet of right-of-way from the existing centerline of Cooper Lane should be dedicated in accordance with the Transportation Criteria Manual.
- 2. At time of subdivision or site plan, the applicant shall widen Cooper Lane along the property frontage to provide a separate left-turn lane for entering site traffic. The applicant should submit a schematic drawing with dimensions and a construction cost estimate signed and sealed by an engineer to verify the amount required for posting. It is recommended that these improvements be implemented by the applicant to assure safer access and circulation into the subdivision. The roadway improvements should be included with the site plan application and be designed according to the Transportation Criteria Manual.
- 3. To mitigate the increase of traffic on Cooper Lane and to encourage pedestrian connectivity in the area, it is recommended that the following improvements be explored at the time of subdivision or site plan: reconstruction of Cooper Lane to urban standards with curb and gutter, construction of all ages and abilities bicycle facilities, and construction of sidewalk along Cooper Lane. Additional improvements may be required upon further review.
- 4. If the number of units proposed in Table 1 are exceeded, the Transportation Development Services division will have to reassess the NTA.

5. The City Council may deny an application if the neighborhood traffic analysis demonstrates that the traffic generated by the project combined with existing traffic exceeds the desirable operating level established on a residential local or collector street in the neighborhood traffic analysis study area.

If you have any questions or require additional information, please contact me at 974-1449.

Justin Good, P.E.

Transportation Development Engineer - Lead: South

Austin Transportation Department

Rhoades, Wendy

From: Rhoades, Wendy

Sent: Tuesday, October 01, 2019 10:33 AM **To:** King, David - BC; Rivera, Andrew

Cc: Kiolbassa, Jolene - BC; Denkler, Ann - BC

Subject: RE: Item C-3 - C14-2019-0090 - 7505 Cooper Lane

Attachments: C14-2019-0100 7505 Cooper Lane NTA.pdf

Commissioner King,

Please see my responses below as well as the revised Neighborhood Traffic Analysis for this rezoning case.

Wendy

From: King, David - BC

Sent: Monday, September 30, 2019 3:58 PM

To: Rhoades, Wendy < Wendy. Rhoades@austintexas.gov >

Cc: Kiolbassa, Jolene - BC
bc-Jolene.Kiolbassa@austintexas.gov>; Duncan, Jim - BC <BC-Jim.Duncan@austintexas.gov>

Subject: Item C-3 - C14-2019-0090 - 7505 Cooper Lane

Hello, Wendy,

Could you please help me with the following questions regarding this case?

- 1. As I understand from the backup for this case, there are only two existing single-family homes on the six lots included in this case and both homes will be retained. Is this correct? There are multiple structures within the rezoning area, however only 7511 Cooper Lane is occupied as a residence. The remainder of the structures onsite are either used for storage purposes or are vacant.
- 2. How long will the two homes be retained? How will they be used? 7501 and 7511 Cooper Lane are part of the application, but are not part of the Applicant's current development plan.
- 3. Are either of the two homes occupied by low-income families, families of color, seniors, or children? The owners are senior citizens and desire to sell this property.
- 4. Will any low-income families, families of color, seniors, or children be displaced by the proposed redevelopment? No.
- 5. Will any of the proposed 98 condos be income-restricted for low-income families earning below 60% median family income? No.
- 6. Will the proposed transportation mitigation and improvements bring Cooper Lane traffic operations to desirable levels when all of the proposed 98 condos are built and fully occupied? Cooper Lane is currently operating at an undesirable level per the LDC and while the recommended improvements will not change existing conditions, they will mitigate the impact of site traffic on the street. The improvements required by the Neighborhood Traffic Analysis are intended to assist with safer vehicle operations into the site and increase pedestrian / bicycle connectivity.
- 7. What is the distance to the Cap Metro bus stop nearest this site? The nearest bus stop is located at the intersection of South 1st St and Dittmar Ln, approximately 1,771 feet away (1/3 of a mile). Please note that this is the linear distance that one would drive or walk, rather than "as the crow flies").

Thank you, David

David King
Zoning and Platting Commission - District 5

Scheduled Meeting Disclosure Information:

Written disclosure is required by visitors when attending a scheduled meeting with a City Official regarding a municipal question for compensation on behalf of another person. Anyone scheduling or accepting a meeting invitation with a City Official must either acknowledge that the disclosure requirement does not apply or respond to the following survey:

https://www.surveymonkey.com/r/BCVisitorLog

David King Boards and Commissions

Scheduled Meeting Disclosure Information: Written disclosure is required by visitors when attending a scheduled meeting with a City Official regarding a municipal question for compensation on behalf of another person. Anyone scheduling or accepting a meeting invitation with a City Official must either acknowledge that the disclosure requirement does not apply or respond to the following survey: https://www.surveymonkey.com/r/BCVisitorLog

IMPORTANT NOTICE: The City of Austin provides e-mail addresses for members of its boards and commissions for their use as board members. This address should not be used for private or personal messages. The views expressed in e-mail messages reflect the views of the authors alone, and do not necessarily reflect the views of any board or commission of which the author may be a member. In particular, the views expressed here do not necessarily reflect those of the City of Austin, or any of its departments, employees or officials. E-mail messages may be subject to required public disclosure under the Texas Public Information Act.

Rhoades, Wendy

From:

M. Thuy-tien Sides

Sent:

Wednesday, October 23, 2019 5:56 PM

To:

Rhoades, Wendy

Subject:

Request to Postpone Rezoning Case # C14-2019-0100

*** External Email - Exercise Caution ***

Dear Mayor and Council,

I would like to request the postponement of the rezoning case # C14-2019-0100 until November 14, 2019. I would like to propose that rezoning case # C14-2019-0100 be reviewed the same day as rezoning case # C14-2019-0090 (November 14, 2019), since they are in such close proximity on Cooper Lane (nearly adjacent). Additionally, the rezoning applicant expects to receive a finished Neighborhood Traffic Analysis from the Austin Transportation Department (for the 2nd hearing of rezoning case # C14-2019-0090) by November 4th, which should help determine if these requested SF-6 re-zonings are appropriate or not for this stretch of Cooper Lane, which has been evaluated as a substandard road by the City of Austin.

Additionally, my personal reason for requesting postponement is so that I may attend the hearing without missing any additional days of school to be at these hearings. I am a student at Texas Health and Science University and I have missed my maximum allowed absences to attend these hearings without negatively impacting my schoolwork - which will be concluded by November 14.

Thank you for your work and your consideration,

Michelle Sides

CAUTION: This email was received at the City of Austin, from an EXTERNAL source. Please use caution when clicking links or opening attachments. If you believe this to be a malicious and/or phishing email, please forward this email to CSIRT@austintexas.gov.