ZONING CHANGE REVIEW SHEET

CASE: C14-2020-0013 (8803 N Mopac) **P.C. DATE:** May 12, 2020

ADDRESS: 8803 North Mopac Expressway

DISTRICT: 10

OWNER/APPLICANT: Semmaterials Energy Partners, LLC % BKEP Materials

AGENT: Drenner Group, PC (Amanda Swor)

ZONING FROM: LI **TO:** CS **AREA:** 3.31 acres (144,184 sq. ft.)

SUMMARY STAFF RECOMMENDATION:

The staff recommendation is to grant CS, General Commercial Services District, zoning.

PLANNING COMMISSION RECOMMENDATION:

May 12, 2020: Approved staff's recommendation of CS zoning by consent (13-0); P. Seeger-1st, G. Anderson-2nd.

ISSUES:

During the Burnet Road, Anderson Lane and the North Shoal Creek Area neighborhood planning process, the long range planning staff did not add the –NP combining district to the end of the zoning string for the properties in the planning area. Therefore, the rezoning request does not require the "NP" annotation.

DEPARTMENT COMMENTS:

The property in question is developed with an industrial use/emulsion plant (Ergon Asphalt & Emulsions, Inc.). There is outdoor storage for TxDOT to the north. The property to the south is developed with an office building (The Atrium Office Centre). To the east, there is a railway and an industrial/warehouse park (Shoal Creek Business Park). To the west is the North Mopac Expressway. The applicant is requesting CS, General Commercial Services District, zoning to allow for redevelopment of the site with an office use (Please see Applicant's Request Letter-Exhibit C).

The staff recommends CS zoning for this property because it meets the intent of the 'CS' district as it fronts onto a major arterial roadway, North Mopac Expressway (Loop 1). The proposed zoning would be consistent with existing zoning patterns in this area because there is industrial (LI) zoning to the north and east), office and commercial (LO, CS-MU-CO, GR) zoning to the south and west of this site. The CS zoning would allow for a fair and reasonable use of the site because it would make it possible for the applicant to redevelop a site with a use that is consistent with the office development to the south.

The applicant agrees with the staff 's recommendation.

EXISTING ZONING AND LAND USES:

	ZONING	LAND USES		
Site	LI	Industrial (Ergon Asphalt & Emulsions, Inc.)		
North	LI	Outdoor Storage		
South	LO	Office (The Atrium Office Centre)		
East	LI	Railway, Warehouse (Shoal Creek Business Park)		
West	MoPac Expressway,	Apartments (8888 Tallwood Condominiums), Office (USA		
	CS-MU-CO, GR	Training Co, Inc.)		

AREA STUDY: Burnet Road, Anderson Lane and the North Shoal Creek Neighborhood Planning Area

TIA: Waived

WATERSHED: Shoal Creek

<u>CAPITOL VIEW CORRIDOR</u>: N/A <u>HILL COUNTRY ROADWAY</u>: N/A

NEIGHBORHOOD ORGANIZATIONS:

Austin Independent School District

Austin Neighborhoods Council

Bike Austin

Friends of Austin Neighborhoods

Homeless Neighborhood Association

Neighborhood Empowerment Foundation

North Austin Civic Association

North Austin Neighborhood Alliance

North Shoal Creek Neighborhood Association

North Shoal Creek Neighborhood Plan Contact Team

NW Austin Neighbors

SELTEXAS

Shoal Creek Conservancy

Sierra Club, Austin Regional Group

TNR BCP – Travis County Natural Resources

CASE HISTORIES:

NUMBER	REQUEST	COMMISSION	CITY COUNCIL
C14-2014-0156	LO to GR	11/12/14: Approved staff rec. of	11/ 20/14: Approved GR-CO
(MoPac Rezoning:		GR-CO zoning on consent (8-0,	zoning, with additional conditions
8611		L. Varghese-absent); R. Hattfield-	agreed to by the applicant and the
		1 st , B. Roark-2 nd .	neighborhood, on consent on all 3
			readings (7-0)

			12/11/14: Approved GR-CO zoning on consent on 2 nd /3 rd readings (7-0)
C14-2010-0164 (8610 North Mopac Rezoning)	LR-CO to GR	11/16/10: Approved GR-CO zoning on consent, with the following additional conditions offered by the applicant: No Pawn Shop Services use and a public restrictive covenant to state that business will be closed during the hours of 10:00 p.m. to 6:00 a.m. (6-0, Banks-absent); P. Seeger-1 st , D. Tiemann-2 nd .	12/09/10: Approved GR-CO zoning on consent on all 3 readings (7-0); B. Spelman-1 st , M. Martinez-2 nd .
C14-2007-0085 (8888 Tallwood Drive)	CS to CS-MU	7/30/07: Approved staff rec. for CS-MU-CO with conditions (8-0)	8/09/07: Approved CS-MU-CO zoning, with CO to prohibit Adult Oriented Businesses and a 2,000 vehicle trip limit per day
C14-91-0013 (Horizon Savings Motorbank)	SF-3 to LO and LR	4/02/91: Denied LR-CO & LO-CO zoning	5/23/91: Approved LR-CO for Tract 1 and LO-CO zoning for Tract 2 w/ following conditions: 1) prohibit Food Sales, General Retail Sales (Convenience), Restaurant (Limited), Restaurant (Drive-In/Fast Food), and Service Station uses on Tract 1; 2) No vehicular access from Tract 2 to Camelia Lane; 3) Maintain the existing 40 ft vegetative buffer along the western property line of Tract 2; 4) Maintain a 25 ft vegetative buffer along the northern property line of Tract 2; 5) Structures on Tract 2 shall not exceed two stories or 35 ft in height

RELATED CASES: C14-75-107 (Previous Zoning Case)

ABUTTING STREETS:

Name	ROW	Pavement	Classification	Sidewalks	Bike Route	Capital Metro (within ¹ / ₄ mile)
Loop 1 (Mopac)	310'	220'	Freeway	No	Yes	No

CITY COUNCIL DATE: June 11, 2020 **ACTION:**

ORDINANCE NUMBER:

CASE MANAGER: Sherri Sirwaitis **PHONE:** 512-974-3057,

sherri.sirwaitis@austintexas.gov

STAFF RECOMMENDATION

The staff recommendation is to grant CS, General Commercial Services District, zoning.

BASIS FOR RECOMMENDATION

1. The proposed zoning should be consistent with the purpose statement of the district sought.

General Commercial Services district is intended predominately for commercial and industrial activities of a service nature having operating characteristics or traffic service requirements generally incompatible with residential environments.

The property under consideration is accessible from major traffic ways as it fronts onto the feeder street North Mopac Expressway.

2. The proposed zoning should promote consistency and orderly planning.

The proposed CS zoning would be consistent with existing zoning patterns in this area because there is industrial (LI) zoning to the north and east), office and commercial (LO, CS-MU-CO, GR) zoning to the south and of this site.

3. The proposed zoning should allow for a reasonable use of the property.

The CS, General Commercial Services, zoning district would allow for a fair and reasonable use of the site because it would provide the applicant with additional permitted uses to redevelop a site that fronts onto a major arterial roadway.

EXISTING CONDITIONS

Site Characteristics

The site under consideration is developed with an industrial use/emulsion plant (Ergon Asphalt & Emulsions, Inc.).

Environmental

The site is not located over the Edwards Aquifer Recharge Zone. The site is located in the Shoal Creek Watershed of the Colorado River Basin, which is classified as an Urban Watershed by Chapter 25-8 of the City's Land Development Code. It is in the Desired Development Zone.

Zoning district impervious cover limits apply in the Urban Watershed classification.

According to floodplain maps there is no floodplain within or adjacent to the project location.

Standard landscaping and tree protection will be required in accordance with LDC 25-2 and 25-8 for all development and/or redevelopment.

At this time, site specific information is unavailable regarding vegetation, areas of steep slope, or other environmental features such as bluffs, springs, canyon rimrock, caves, sinkholes, and wetlands.

This site is required to provide on-site water quality controls (or payment in lieu of) for all development and/or redevelopment when 8,000 sq. ft. cumulative is exceeded, and on site control for the two-year storm.

At this time, no information has been provided as to whether this property has any preexisting approvals that preempt current water quality or Code requirements.

Site Plan

Site plans will be required for any new development other than single-family or duplex residential.

Any development which occurs in an SF-6 or less restrictive zoning district which is located 540 feet or less from property in an SF-5 or more restrictive zoning district will be subject to compatibility development regulations.

Any new development is subject to Subchapter E. Design Standards and Mixed Use. Additional comments will be made when the site plan is submitted.

FYI: Additional design regulations will be enforced at the time a site plan is submitted.

SCREENING REQUIREMENTS

FYI: Screening is required for off-street parking, the placement of mechanical equipment, storage, and refuse collection if a person is constructing a building (25-2-1066).

SCENIC ROADWAYS

This site is within the Scenic Roadway Sign District. All signs must comply with Scenic Roadway Sign District regulations. Contact Viktor Auzenne at (512) 974-2941 for more information.

DEMOLITION AND HISTORIC RESOURCES

The applicant is responsible for requesting relocation and demolition permits once the site plan is approved. The City Historic Preservation Officer will review all proposed building demolitions and relocations prior to site plan approval. If a building meets city historic criteria, the Historic Landmark Commission may initiate a historic zoning case on the property.

RESIDENTIAL DESIGN STANDARDS OVERLAY

The site is subject to 25-2 Subchapter F. Residential Design and Compatibility Standards.

Transportation

Additional right-of-way maybe required at the time of subdivision and/or site plan. A traffic impact analysis will be required at the time of site plan when we the land use intensities are known.

The adjacent street characteristics table is provided below:

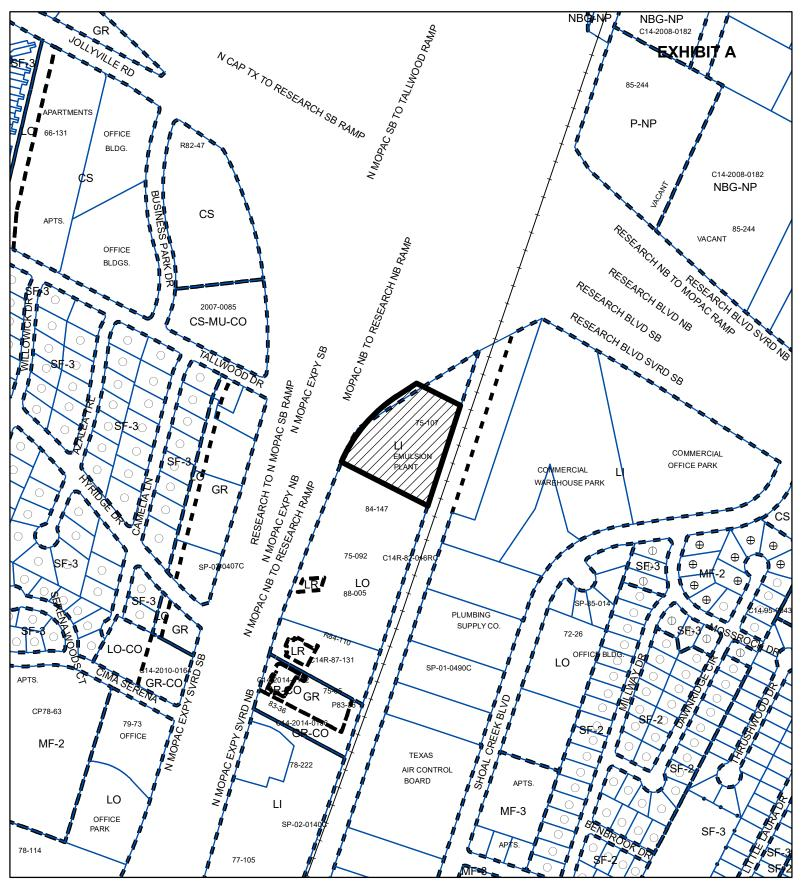
Name	ROW	Pavement	Classification	Sidewalks	Bicycle Route	Capital Metro (within 1/4 mile)
MOPAC Expressway	350'	Highway multiple lanes	Level 5	Yes	Yes	No

Water and Wastewater

The landowner intends to serve the site with City of Austin water and wastewater utilities. The landowner, at own expense, will be responsible for providing any water and wastewater utility improvements, offsite main extensions, utility relocations and or abandonments required by the land use. The water and wastewater utility plan must be reviewed and approved by Austin Water for compliance with City criteria and suitability for operation and maintenance.

Depending on the development plans submitted, water and or wastewater service extension requests may be required. All water and wastewater construction must be inspected by the City of Austin.

The landowner must pay the City inspection fee with the utility construction. The landowner must pay the tap and impact fee once the landowner makes an application for a City of Austin water and wastewater utility tap permit.





ZONING

ZONING CASE#: C14-2020-0013

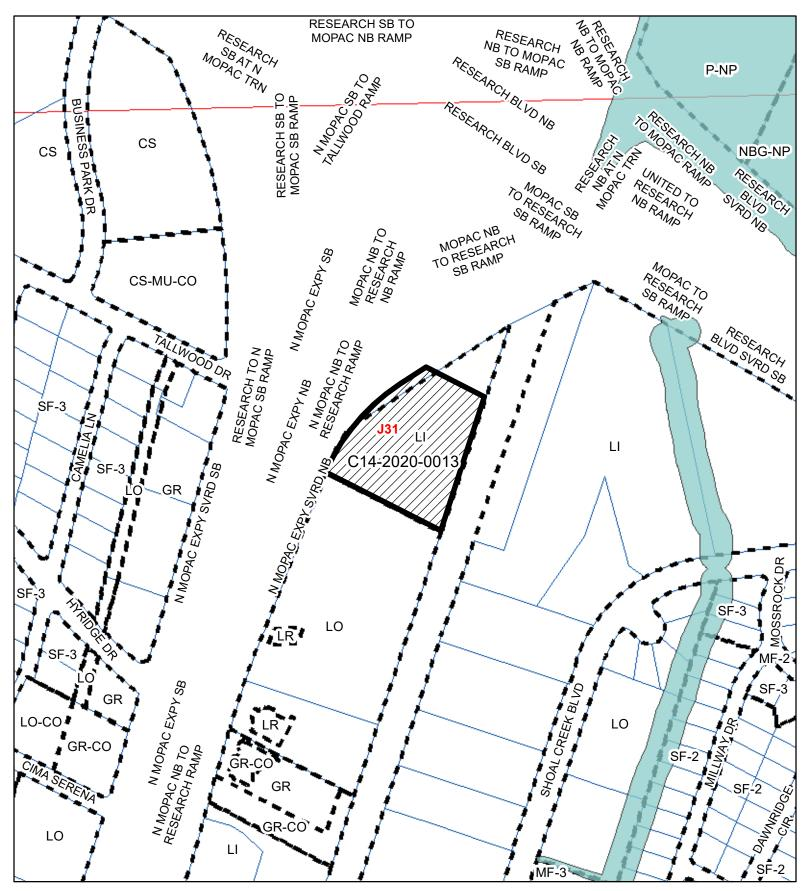
This product is for informational purposes and may not have been prepared for or be suitable for legal, engineering, or surveying purposes. It does not represent an on-the-ground survey and represents only the approximate relative location of property boundaries.

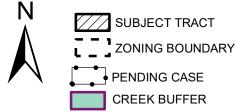


This product has been produced by CTM for the sole purpose of geographic reference. No warranty is made by the City of Austin regarding specific accuracy or completeness.



Created: 2/11/2020





8803 N MoPac

ZONING CASE#: C14-2020-0013

LOCATION: 8803 N MoPac EXPY SERVICE RD NB

SUBJECT AREA: 3.31 ACRES

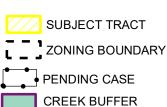
GRID: J31

MANAGER: Sherri Sirwaitis









8803 N MoPac

ZONING CASE#: C14-2020-0013

LOCATION: 8803 N MoPac EXPY SERVICE RD NB

SUBJECT AREA: 3.31 ACRES

GRID: J31

MANAGER: Sherri Sirwaitis



DRENNERGROUP

January 31, 2020

Ms. Denise Lucas Planning and Zoning Department City of Austin 505 Barton Springs Road Austin, TX 78704

Via Hand Delivery

Re:

8803 N. Mopac – Rezoning and Neighborhood Plan Amendment applications for the 3.31-acre property located at 8803 N. Mopac Expressway, in the City of Austin, Travis County, Texas (the "Property")

Dear Ms. Lucas:

As representatives of the owner of the Property, we respectfully submit the enclosed rezoning and neighborhood plan amendment application packages. The project is titled 8803 N. Mopac, consists of 3.31 acres, and is located at the southeast corner of Mopac and Research Boulevard, adjacent to the NB service road and Union Pacific Railway. The Property is in the full purpose jurisdiction of the City of Austin and is currently developed with an emulsion plant facility and a small warehouse office.

The Property is zoned LI-NP (Limited Industrial Services – Neighborhood Plan). The requested rezoning is from LI-NP to CS-NP (General Commercial Services – Neighborhood Plan) zoning district. The purpose of this rezoning is to allow for professional office use on the Property. This rezoning request is consistent with the land use to the adjacent property to the south, including a professional office use. Through conversations with the neighborhood, our desired zoning designation through the adoption of the Land Development Code Rewrite is MU5B-A (Mixed Use 5B – Subdistrict A), which is the desire of the neighborhood and consistent with the adjacent property to the south.

The Property is situated in the North Shoal Creek Neighborhood Planning Area. The North Shoal Creek Neighborhood Plan was adopted on August 23, 2018. The Future Land Use Map shows the Property as Industry, therefore, a Neighborhood Plan Amendment ("NPA") is requested to change the designation of the Property from Industry to Commerce, as is consistent with the designation to the adjacent property to the south.

We met with the North Shoal Creek Neighborhood Planning Contact Team ("NSC-NPCT") on November 11, 2019 to discuss the rezoning of the Property and an out-of-cycle NPA. Following our meeting, the NSC-NPCT voted to allow an out-of-cycle NPA and provided following attached written approval on November 20, 2019. We look forward to continuing to work with the neighborhood, Neighborhood Planning Contact Team, and area residents as we move through this process.

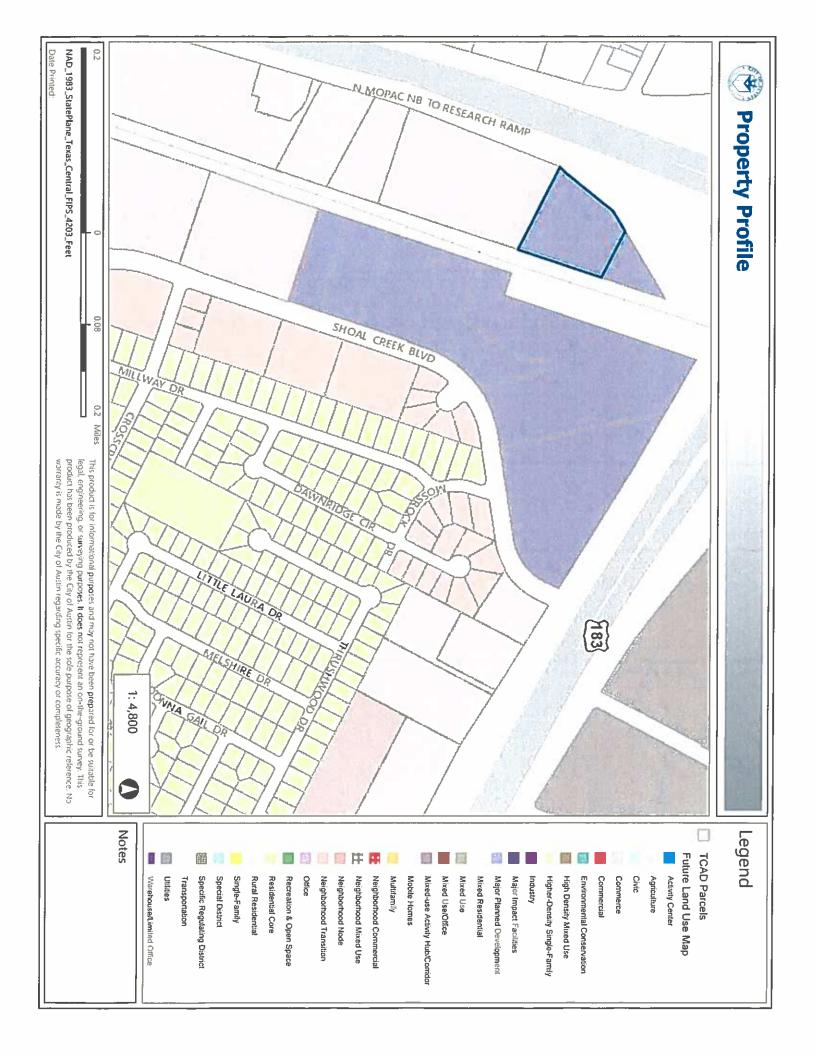
January 31, 2020 Page 2

In conjunction with the rezoning and NPA request a Traffic Impact Analysis ("TIA") is not required. See attached TIA determination form executed by Amber Mitchell dated September 25, 2019.

Please let me know if you or your team members require additional information or have any questions. Thank you for your time and attention to this project.

Amanda Swor

cc: Joi Harden, Planning and Zoning Review Department (via electronic delivery)
Sherri Sirwaitis, Planning and Zoning Review Department (via electronic deliver)
Maureen Meredith, Planning and Zoning Review Department (via electronic delivery)



From: NSC Contact Team []

Sent: Thursday, April 02, 2020 3:42 PM

To: Meredith, Maureen

Cc: Greathouse, Stevie; Amanda Swor; District 10; District 7

Subject: Re: Case Number NPA-2020-0013.01

*** External Email - Exercise Caution ***

This pertains to Case Number NPA-2020-0013.01, Application for Neighborhood Plan Amendment for 8803 N MOPAC EXPY SVRD,

On March 12, 2020, the North Shoal Creek Neighborhood Plan (NSCNP) Contact Team approved a resolution to recommend approval of the neighborhood plan amendment, identified as Case Number: NPA-2020-0031.01, to change the future land use/character districts for the property at 8803 N MOPAC EXPY within the North Shoal Creek neighborhood plan from Industry to Commerce.

Kenneth Webb,

Chair, NSCNP Contact Team

CAUTION: This email was received at the City of Austin, from an EXTERNAL source. Please use caution when clicking links or opening attachments. If you believe this to be a malicious and/or phishing email, please forward this email to CSIRT@austintexas.gov.