ORDINANCE NO.

AN ORDINANCE REZONING AND CHANGING THE ZONING MAP FOR THE PROPERTY LOCATED AT 1103 WEST 24TH STREET IN THE CENTRAL AUSTIN COMBINED NEIGHBORHOOD PLAN AREA FROM GENERAL OFFICE-CONDITIONAL OVERLAY-NEIGHBORHOOD PLAN (GO-CO-NP) COMBINING DISTRICT TO COMMUNITY COMMERCIAL-MIXED USE-VERTICAL MIXED USE BUILDING-NEIGHBORHOOD PLAN (GR-MU-V-NP) COMBINING DISTRICT.

BE IT ORDAINED BY THE CITY COUNCIL OF THE CITY OF AUSTIN:

PART 1. The zoning map established by Section 25-2-191 of the City Code is amended to change the base district from general office-conditional overlay-neighborhood plan (GO-CO-NP) combining district to community commercial-mixed use-vertical mixed use building-neighborhood plan (GR-MU-V-NP) combining district on the property described in Zoning Case No. C14-2020-0026, on file at the Housing and Planning Department, as follows:

0.6931 acres out of Outlot 41, Division "D" of the Government Outlots adjacent to the Original City of Austin, Travis County, Texas according to the Plat of Record on file with the General Land Office of the State of Texas, said 0.6931 acres of land being more particularly described by metes and bounds in **Exhibit "A"** incorporated into this ordinance (the "Property"),

locally known as 1103 West 24th Street in the City of Austin, Travis County, Texas, generally identified in the map attached as **Exhibit "B"**.

PART 2. The Property is subject to Ordinance No. 040826-57 that established zoning for the West University Neighborhood Plan.

CRICHTON AND ASSOCIATES, INC. LAND SURVEYORS

6448 HIGHWAY 290 EAST SUITE B-105 AUSTIN, TEXAS 78723 512-244-3395

FIELD NOTES

FIELD NOTES FOR 0.6931 ACRES OUT OF OUTLOT 41, DIVISION "D" OF THE GOVERNMENT OUTLOTS ADJACENT TO THE ORIGINAL CITY OF AUSTIN, TRAVIS COUNTY, TEXAS ACCORDING TO THE PLAT OF RECORD ON FILE WITH THE GENERAL LAND OFFICE OF THE STATE OF TEXAS BEING THE SAME TRACT AS DESCRIBED IN VOL. 11417 PG. 683 REAL PROPERTY RECORDS OF TRAVIS COUNTY, TEXAS. SAID TRACT BEING MORE PARTICULARY DESCRIBED BY METES AND BOUNDS AS FOLLOWS:

BEGINNING at an "X" found on top of a concrete column on the South R.O.W of West 24th Street being the Northeast corner of Lot 14, Longview Terrace, a subdivision recorded in Plat Book 4 Page 44, of the Travis County, Texas Plat Records for the Northwest corner of this tract and the **POINT OF BEGINNING.**

THENCE S86°08'05"E with the South R.O.W. of West 24 Street, a distance of 174.29 feet to a calculated point being the intersection of the South R.O.W. of West 24th Street and the West R.O.W. of Leon Street.

THENCE S03°30'33"W with the West R.O.W. of Leon Street, a distance of 173.99 feet to a 1/2" iron pin found being the Northeast corner of a 0.244 acre tract out of Outlot 41, Division "D" as recorded in Doc. No. 2008097247 Official Public Records of Travis County, Texas for the Southeast corner of this tract.

THENCE N85°50'27"W with the North line of said 0.244 acre tract, a distance of 173.61 feet to a calculated point at the Northwest corner of said 0.244 acre tract also being on the East line of 2313 Longview Condominiums, a condominium declaration recorded in Vol 7872 Pg. 277 of the Condominium Records of Travis County, Texas for the Southwest corner of this tract.

THENCE N03°16'52"E pass the Northeast corner of 2313 Longview Condominiums also being the Southeast corner of Lot 13 Longview Terrace, continuing on the East line of said Lot 13 and Lot 14, Longview Terrace, a distance of 173.13 feet to the **POINT OF BEGINNING** and containing 0.6931 acres, more or less.

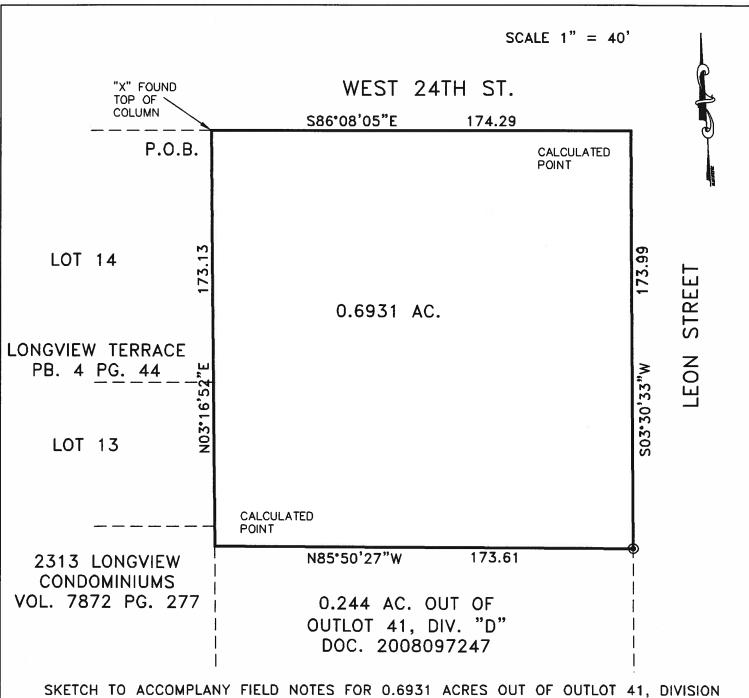
BEARING BASIS IS TEXAS STATE PLANE COORDINATES (NAD83), TEXAS CENTRAL ZONE (4203)

I hereby certify that the foregoing field notes were prepared partially from a survey on the ground and partially from public records, under my supervision and are true and correct to the best of my knowledge and belief.

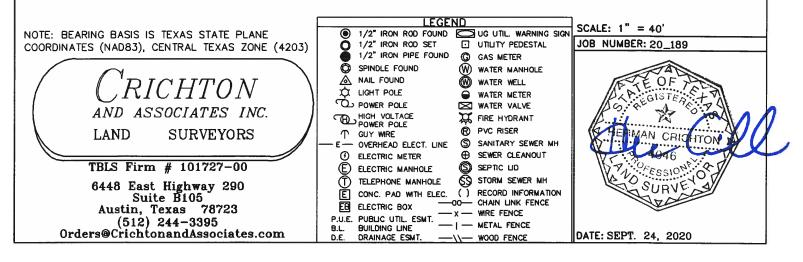
Exhibit A

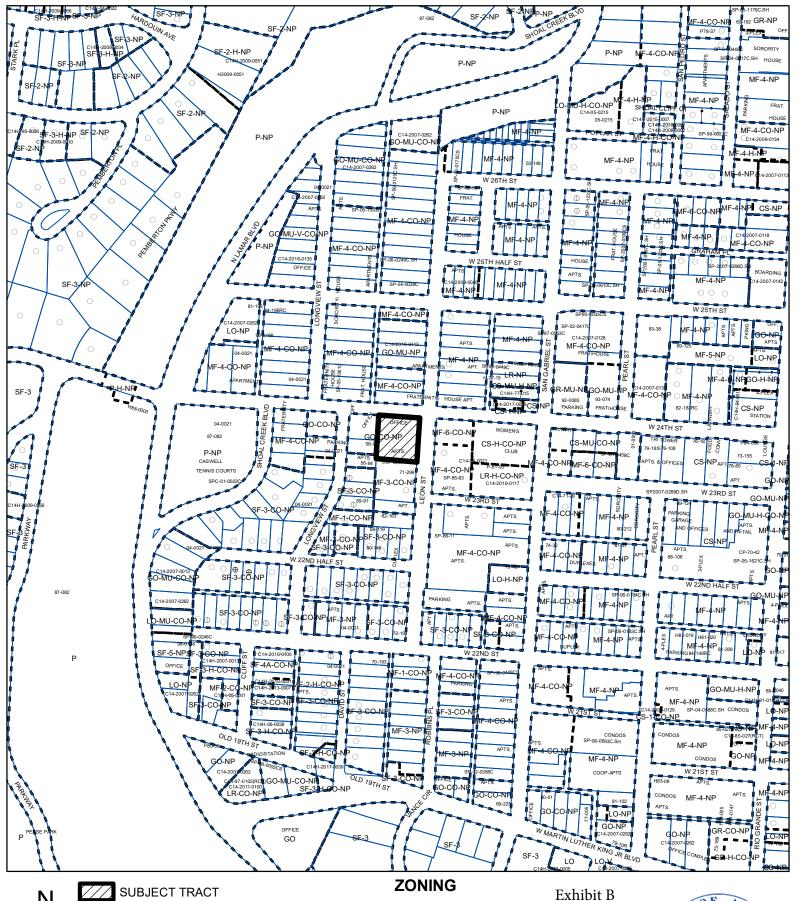
Witness my hand and seal September 24, 2020

Herman Crichton, R.P.L.S. 4046 20 189



SKETCH TO ACCOMPLANY FIELD NOTES FOR 0.6931 ACRES OUT OF OUTLOT 41, DIVISION "D" OF THE GOVERNMENT OUTLOTS ADJACENT TO THE ORIGINAL CITY OF AUSTIN, TRAVIS COUNTY, TEXAS ACCORDING TO THE PLAT OF RECORD ON FILE WITH THE GENERAL LAND OFFICE OF THE STATE OF TEXAS BEING THE SAME TRACT AS DESCRIBED IN VOL. 11417 PG. 683 REAL PROPERTY RECORDS OF TRAVIS COUNTY, TEXAS







SUBJECT TRACT

ZONING BOUNDARY

PENDING CASE

ZONING CASE#: C14-2020-0026

This product is for informational purposes and may not have been prepared for or be suitable for legal, engineering, or surveying purposes. It does not represent an on-the-ground survey and represents only the approximate relative location of property boundaries.



This product has been produced by CTM for the sole purpose of geographic reference. No warranty is made by the City of Austin regarding specific accuracy or completeness.



Created: 3/19/2020