6	3	
Н	P	D

ORDIN	ANCE NO.	
UNDIN	111CE 11U.	

AN ORDINANCE AMENDING ORDINANCE NO. 971120-L TO MODIFY THE LAND USE PLAN FOR THE PROJECT KNOWN AS THE MARY VICE ESTATES PLANNED UNIT DEVELOPMENT LOCATED AT 6301 CIRCULO DE AMISTAD IN THE MONTOPOLIS NEIGHBORHOOD PLAN AREA AND CHANGING THE ZONING MAP FROM PLANNED UNIT DEVELOPMENT-NEIGHBORHOOD PLAN (PUD-NP) COMBINING DISTRICT TO PLANNED UNIT DEVELOPMENT-NEIGHBORHOOD PLAN (PUD-NP) COMBINING DISTRICT.

BE IT ORDAINED BY THE CITY COUNCIL OF THE CITY OF AUSTIN:

PART 1. The Mary Vice Estates PUD was approved by City Council on November 20, 1997, under Ordinance No. 971120-L (the "Original Ordinance").

PART 2. The Mary Vice Estates Planned Unit Development (the "Mary Vice Estates PUD") is comprised of approximately 7.06 acres of land located on Montopolis Drive and more particularly described by metes and bounds in the land use plan incorporated into the Original Ordinance. This ordinance affects a portion of the property identified in the Mary Vice Estates PUD as described in Part 3 below.

PART 3. The zoning map established by Section 25-2-191 of the City Code is amended to change the base district from planned unit development-neighborhood plan (PUD-NP) combining district to planned unit development-neighborhood plan (PUD-NP) combining district on the property described in Zoning Case No. C814-97-0002.01, on file at the Housing and Planning Department, as follows:

Lot 27, Block A, MARY VICE ESTATES SUBDIVISION, a subdivision in Travis County, Texas, according to the map or plat thereof recorded in Book 101, Page 321, Plat Records of Travis County, Texas (the "Property"),

and locally known as 6301 Circulo de Amistad, and generally identified by the map in **Exhibit "A"** attached and incorporated into this ordinance.

PART 4. This ordinance and the attached Exhibits A and B are the zoning map and amended land use plan for the Mary Vice Estates PUD and amends the Original Ordinance for the Property. Development of and uses within the Property shall conform to the limitations and conditions set forth in this ordinance and in the amended land use plan attached as **Exhibit "B"** (the "Amended Land Use Plan"). If this ordinance and the attached exhibits conflict, this ordinance controls. Except as otherwise provided by this ordinance and the Amended Land Use Plan, all other rules, regulations and ordinances of the City apply to the Property.

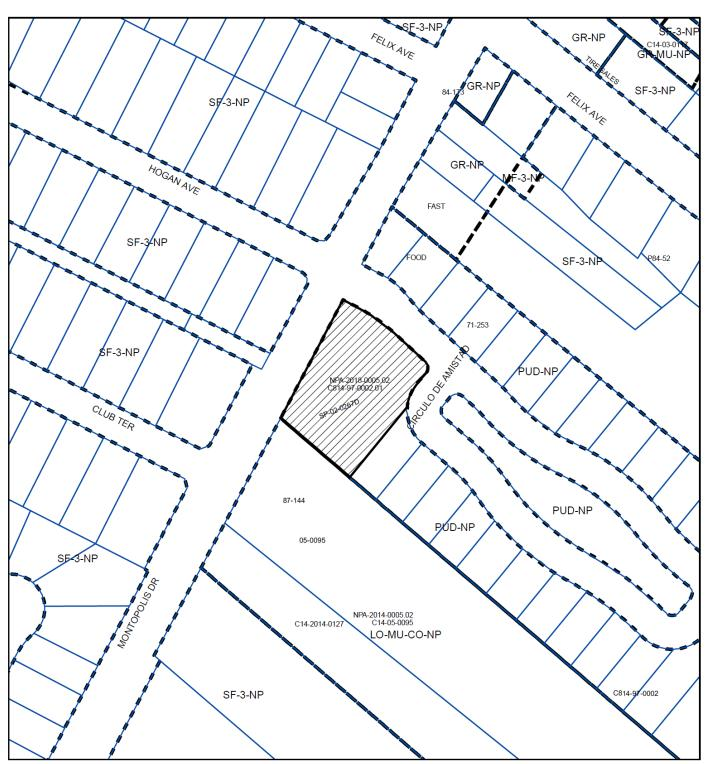
PART 5. The attached exhibits are incorporated into this ordinance in their entirety as though set forth fully in the text of this ordinance. The exhibits are as follows:

Exhibit A: Zoning Map

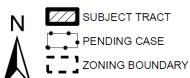
Exhibit B: Amended Land Use Plan

PART 6. Exhibit C of the Land Use Plan under the Original Ordinance is modified and amended as shown in this Part 6, as follow:

- (A) The maximum square footage for a building or structure on the Property is 30,000 square feet.
- (B) The building setbacks on the Property are:
 - 1. 15 feet along Montopolis Drive and Circulo de Amistad.
 - 2. 10 feet along the east and south property lines.
- (C) Condominium Residential, Duplex Residential, and Townhouse Residential, are additional permitted uses on the Property.
- (D) Section 25-2-492 (*Site Development Regulations*) and Section 25-8-392 (C) (3) (a) (*Suburban Watershed Requirements*) are modified to increase the maximum impervious cover on the Property to 70%.
- (E) The Property is subject to parkland dedication requirements in Section 25-1-601, as amended.
- (F) The Property is subject to the parking and loading requirements in Chapter 25-6 (*Transportation*).
- (G) Vehicular access from the Property to Montopolis Drive is prohibited. Access from the Property to Montopolis Drive shall be from Circulo de Amistad right-of-way.
- (H) Sidewalks adjacent to the Property shall be designed and constructed in compliance with Chapter 25-2, Article 2, Subchapter E Design Standards and Mixed Use.



Zoning



Zoning Case: C814-97-0002.01

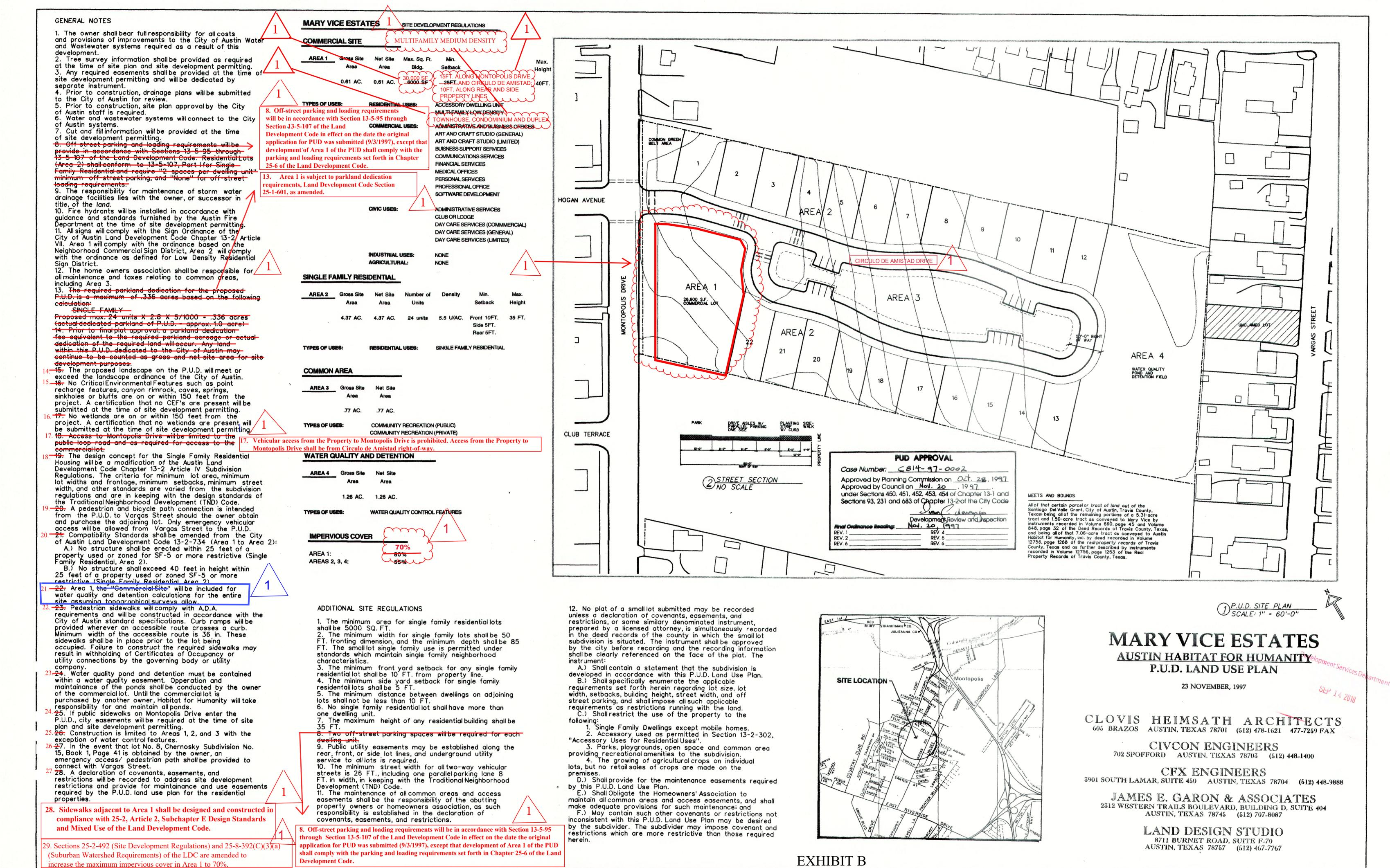
Exhibit A

This product is for informational purposes and may not have been prepared for or be suitable for legal, engineering, or surveying purposes. It does not represent an on-the-ground survey and represents only the approximate relative location of property boundaries.



This product has been produced by CTM for the sole purpose of geographic reference. No warranty is made by the City of Austin regarding specific accuracy or completeness.





SCOTT'S MAC: SCCTT'S PHOJECTS: * HAB Dec. 19, 1997 14: 23: 32