

City of Austin Highland Neighborhood Park & Reznicek Fields Master Plan

> Public Meeting #2 February 10, 2016

Master Plan Timeline

September, 2015 to Present – Collected Site Information and Created Site Analysis and Site Context Maps. Held Focus Group meetings with City Staff, Technical Advisory Committee, University Hills Optimist Club and Friends of Highland Neighborhood Park.

November 17, 2015 – Public Meeting #1, Gather Input on Park Desires and Concerns.

November, 2015 to February, 2016 – Analyze Data Gathered and Prepare Preliminary Master Plan Concepts.

February 10, 2016 – Public Meeting #2 – Present Preliminary Master Plan Concepts and Receive Input.

February, 2016 to March, 2016 – Prepare Draft Final Master Plan.

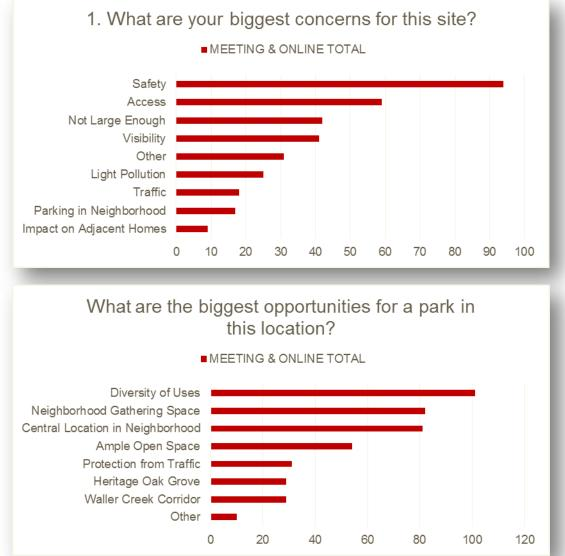
March 23, 2016 – Public Meeting #3 – Present Draft Final Master Plan and Receive Input.

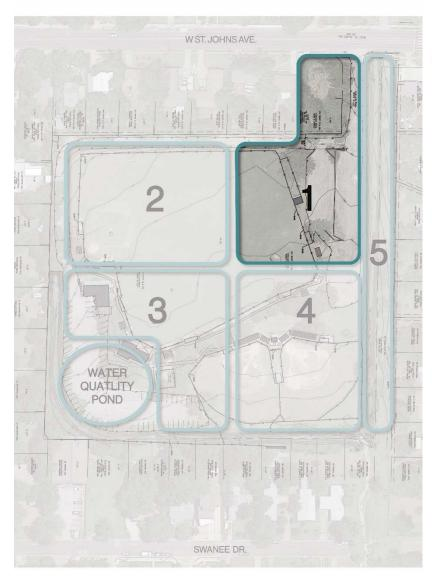
March 2016 to May 2016 – Prepare Final Master Plan and Master Plan Report.

June 2016 – Deliver Final Master Plan and Master Plan Report to City of Austin.

Tonight's Agenda

- Meeting #1 Results
- Park Program Review
- Present Two Concepts
- Overview of Survey
- Open House / Conduct Survey





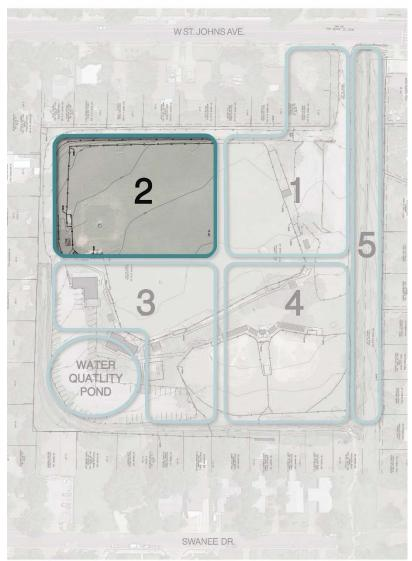






4. PARKING

TOTAL	Area 1
Active Uses	17
Passive Uses	23
Sports Fields	8
Parking	77
Other Uses	15

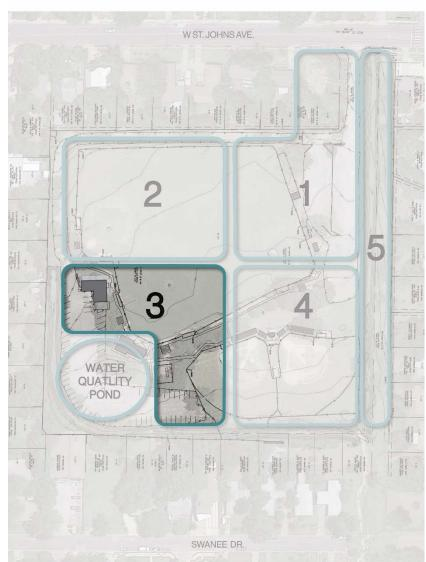








TOTAL	Area 2
Active Uses	39
Passive Uses	18
Sports Fields	65
Parking	7
Other Uses	13
01101 0303	13





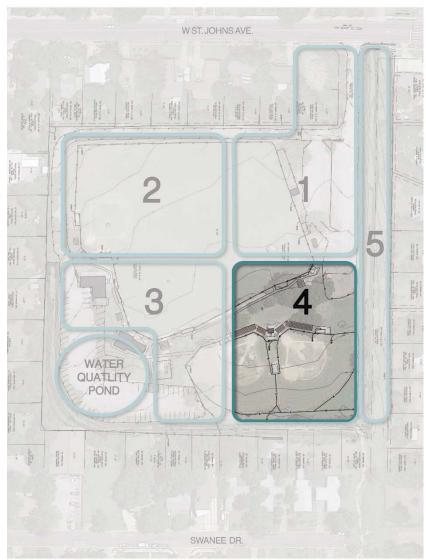




2. PASSIVE USES

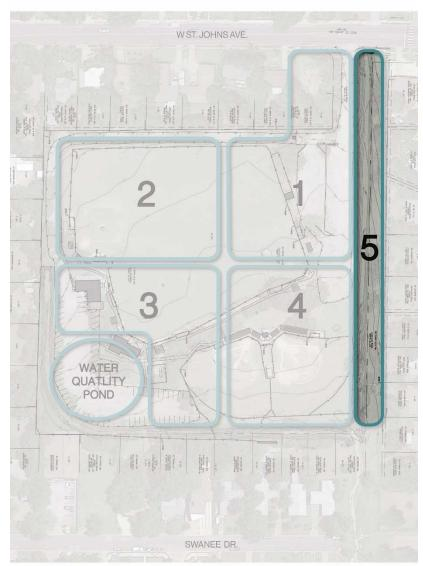
T

Area 3
29
58
23
8
18





TOTAL	Area 4
Active Uses	48
Passive Uses	29
Sports Fields	38
Parking	7
Other Uses	13







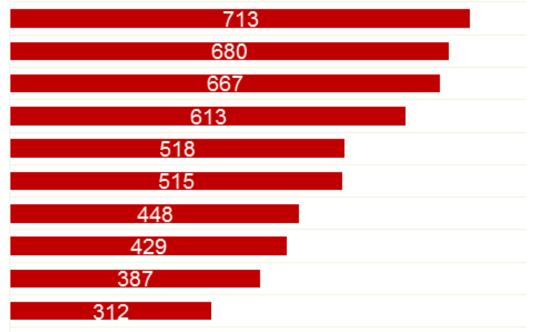


TOTAL	Area 5
Active Uses	4
Passive Uses	9
Sports Fields	5
Parking	38
Other Uses	72

AMENITY PRIORITIZATION

MEETING & ONLINE TOTAL

WALKING / RUNNING PATH PLAYGROUND (2-5 YRS) PLAYGROUND (5-12) FACILITIES (RESTROOM) SAFETY LIGHTING NATURE TRAIL OPEN LAWN CREEK RESTORATION SPLASH PAD PARKING



AMENITY PRIORITIZATION

MEETING & ONLINE TOTAL

COMMUNITY GARDEN	298
FACILITIES (PAVILION)	296
OUTDOOR GATHERING SPACE	267
OTHER	189
FITNESS EQUIPMENT	181
SPORTS (KICKBALL FIELD)	168
SPORTS (SOCCER FIELD)	151
SPORTS (BASEBALL FIELD)	145
SPORTS - BASKETBALL COURTS	131
SPORTS - MULTI-USE COURTS	118
SPORTS - TENNIS COURTS	108
FACILITIES (MEETING SPACE)	71
FACILITIES (CONCESSIONS)	57

Park Design Program – Top Priorities

Use	Size
Walking / Running Loop	+/-12' max
Playground, Ages 2-5	4-6K SF
Playground, Ages 5-12	6-8K SF
Restroom	+/- 600 SF
Picnic Pavilion	+/- 1K SF
Storage	+/- 250 SF
Lighting (safety and athletic)	N/A
Open Lawn	1 Acre +
Parking	+/- 60 Spaces
Kickball Fields	2 Fields, 1.3 Acres
Soccer Field	1 Field, overlapping Kickball
Water Quality Pond	1 Acre

Park Design Program – Secondary Priorities

Use	Size
Secondary Picnic Pavilion	+/- 300 SF
Multi-Use Court	+/- 7,500 SF
Creek Restoration	+/8 Acres
Plaza / Outdoor Gathering	5-10K SF, May overlap
Fitness Equipment	Varies
Additional Picnic Areas	+/- 250 SF Each

Park Design Program – Excluded Uses

Use	
Splash Pad	
Community Garden	
Dedicated Basketball Courts	
Dedicated Tennis Courts	
Baseball Fields	
Enclosed Meeting Room	
Concession Stand	

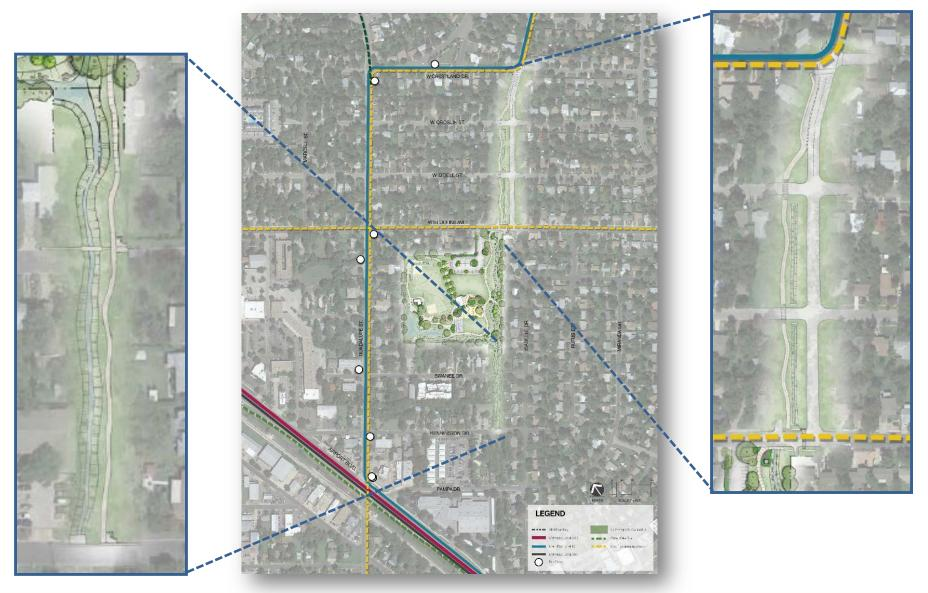
Preliminary Master Plan Context Map



Preliminary Master Plan Context Map



Preliminary Master Plan Context Map



Preliminary Master Plan Concept A



Preliminary Master Plan Concept B



Concept Comparison





Concept A

Park Entry





Concept A

Park Entry Monumentation Examples







Parking Lots





Concept A

Multi-Use Fields Orientation Options





Concept A



Multi-Use Field Examples








Field Storage Options



Concept A



Plaza/Food Truck Options





Concept A

Plaza/Food Truck Examples







Playground and Pavilion Options





Concept A

Playground and Pavilion Options





Concept B

Concept A

Playground and Pavilion Examples







Public Open Space Location Options





Public Open Space Examples







Multi-Use Court Options





Concept A

Multi-Use Court Examples







Loop Trail Options





Concept A

Loop Trail Examples









Creek Restoration Options





Concept A

Creek Restoration Examples





Concept Comparison





Concept A

Playground Character

























HIGHLAND NEIGHBORHOOD PARK & REZNICEK FIELDS PLAYGROUND CHARACTER

Κ.

FEBRUARY 10, 2016

.1



















HIGHLAND NEIGHBORHOOD PARK & REZNICEK FIELDS PLAYGROUND CHARACTER

FEBRUARY 10, 2016

Park Character



















HIGHLAND NEIGHBORHOOD PARK & REZNICEK FIELDS PARK CHARACTER - PAVILION ARCHITECTURE

FEBRUARY 10, 2016


















HIGHLAND NEIGHBORHOOD PARK & REZNICEK FIELDS PARK CHARACTER - ENTRY SIGNAGE

FEBRUARY 10, 2016

Park Character



FEBRUARY 10, 2016

Tonight's Presentation, Survey and More Information are available at the Highland Neighborhood Park and Reznicek Fields Master Plan Web Page found on the City of Austin Parks and Recreation Web Site under the Projects Tab.

http://www.austintexas.gov/department/highlandneighborhood-park-and-reznicek-fields-master-plan