## PLAN CONCEPTS THREE CONCEPTS

## STITCH

ZILKER Metropolitan PARRI VISION PLAN



 $\left( \right)$ 

### REGENERATE

Community Meeting #4 | 16



## **ELEMENTS COMMON TO ALL CONCEPTS**

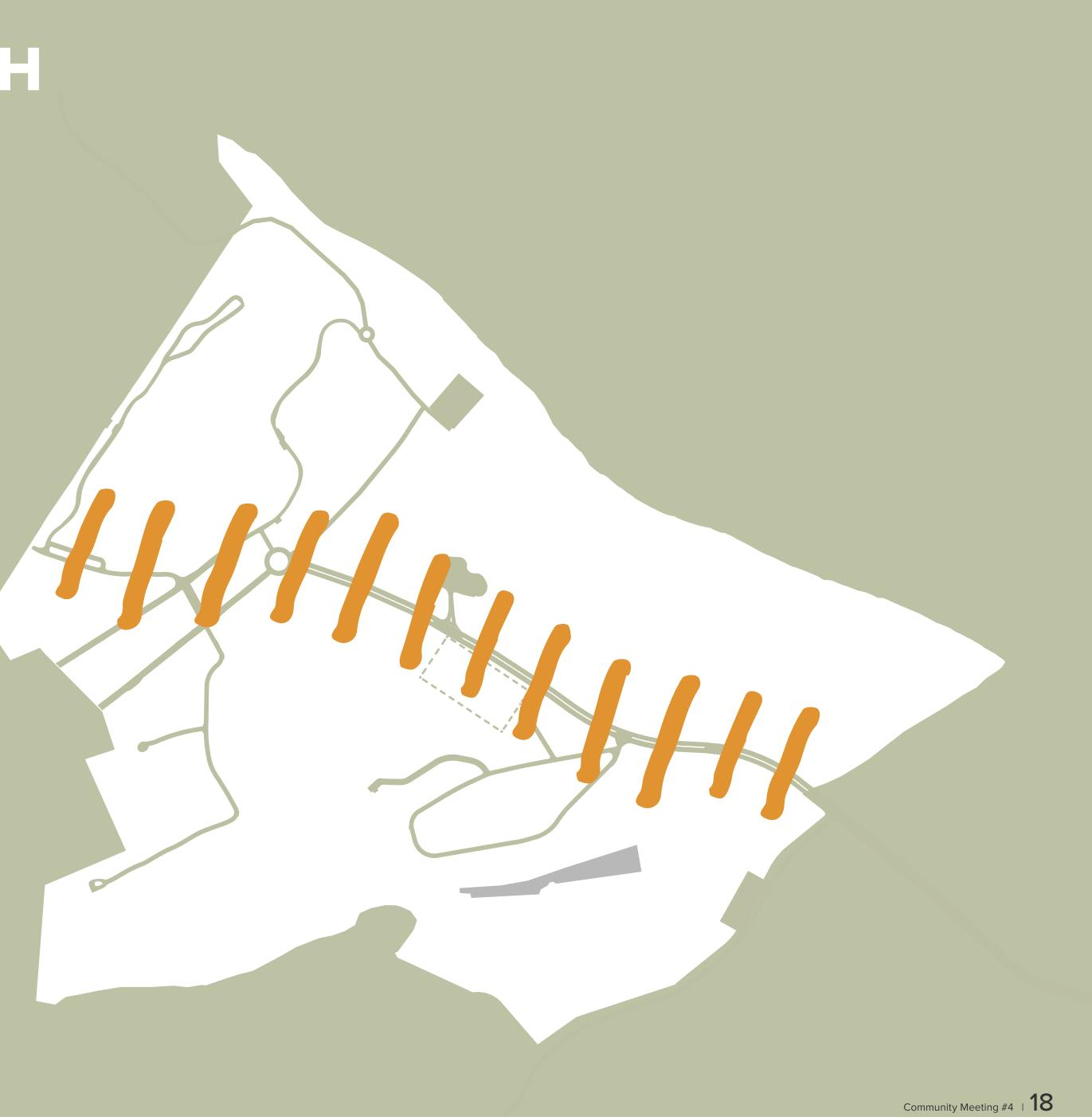
- Barton Creek rehabilitation
- •Green stormwater infrastructure
- Ecological Uplift
- Rehabilitation of the Butler Landfill
- Programming nodes that are connected with pathways/people mover
- Address Azie Morton Road
- Address southern part of park by Azie Morton Road parking, access
- •Water Budget
- Universal ADA accessibility
- Zilker Eagle and Internal Shuttle routes to move people within the park



## PLAN CONCEPT A - STITCH

## 53% **Create Land Bridge for Safer Barton Springs Road Crossing**

SOURCE: COMMUNITY SURVEY #4



## PLAN CONCEPT A - STITC PLAN VIEW

- 1 Butler Hike and Bike Trail
- 2 Great Lawn
- **3** Pedestrian Bridge
- 4 Sports Complex
- 5 Fallout Shelter
- 6 Caretaker's Cottage
- Playground
- 8 Barton Creek Shore
- Sunken Garden
- 10 Barton Springs Pool
- 🚹 Hillside Theater
- 12 Violet Crown Trailhead
- 🔞 Barton Creek
- [ Girl Scout Cabin
- 15 Disc Golf Green Infrastructure
- 16 Botanical Garden
- 🕧 Landfill
- 18 Butler Hike and Bike Trail
- Preserve Lake Entrance
- 20 Eanes Creek
- 21 Nature & Science Center
- 22 Preserve Outlook
- 23 Historic Pistol Range
- 23 MOPAC /Rollingwood Intersection
- 25 Picnic Area
- Cap Metro Bus Stop



# PLAN CONCEPT A - STITCH NATURE PRESERVE AND LANDFILL AREA

ZILKER CLUBHOUS

AUSTIN NATURE AND SCIENCE CENTER

SOUTH MORACEN

HISTORIC PISTOL RANGE

**ROLLINGWOOD DRIVE** 

PICNIC AREA





## PLAN CONCEPT A - STITCH NATURE PRESERVE AND LANDFILL AREA

ZILKER

AUSTIN AUSTIN ATURE AND SCIENCE SCIENCE CENTER

SOUTHNOPAGENPRESSWA

NEW TRAIL HEAD TO

ROLLINGWOOD DRIVE

PICNIC AREA

PISTO

BOATHOUSE

RESTORED PRAIF

> RESTORED PRAIRIE

## ZILKER BOTANICAL GARDEN

CONNECTION TO ZILKER BOTANICAL GARDEN CO

#### RESTORED WOODLAND

LADY BIRD LAKE

## 53% **Update Landfill Cap and**

## **Cover the Site with Soil**

SOURCE: COMMUNITY SURVEY #4



## ZILKER PARK TODAY

### GREAT LAWN

# ZILKER BOTANICAL GARDEN

VOLLEYBAL COURTS

ROCK ISLAND

### **GREAT LAWN**

**BARTON SPRINGS ROAD** 

ANDREW ZILKER ROAD

AYGROUND

**RUGBY FIELD** 

PECAN GROV PICNIC AREA

CARETAKER

ZILKER PARK BOAT RENTAL



## PLAN CONCEPT A - STITCH GREAT LAWN

NEW ZILKER HILLSIDE THEATER

ROCK ISLAND

ARTON SPRINGS ROAD

COMPLE

#### **GREAT LAWN**

GROUND

**NIKER** ANICAN

ENTRANCE

CAMD BRIDGE

M00N TOWER

NDREW ZILKER ROAD

OFF-LEAS

AREA

ANNI AND ROX BUTLER HIKE AND

PECAN GROVE PICNIC AREA

BARTOM

ZILKER PARK BOAT RENTAL PED/BIKE BRIDGE

ENHANCED PLAYGROUND

# 41%

#### **Close Lou Neff Road for Vehicular Traffic**

LADY BIRD LAKE

BARTON CREEK

SOURCE: COMMUNITY SURVEY #4

nmunity

TOOMEY ROAD



## ZILKER TODAY POLO FIELD AND TRAILHEAD

OUTH MOPACEXPRESSIV

PICNIC AREA

## MCBETH RECREATION CENTER

ZILKER DISC GOLF



**COLUMBUS DRIVE** 

BARTON CREEK GREENBELT BARTON CREEK



## ZILKER BOTANICAL GARDEN

LOU NEFF ROAD

**POLO FIELD** 

**ROCK ISLAND** 

#### **GREAT LAWN**

**RUGBY FIELD** 

ZILKER PARK ROCK GARDEN

ZILKER THEATER

PLAYGROUND

HO) I A(HE

BARKING SPRINGS

ZILKER PARK BOAT RENTAL

**FRAILHEAD** 

RTON SPRINGS POOL

SUNKEN ARDE



## PLAN CONCEPT A - STITCH POLO FIELD AND TRAILHEAD

SOUTH MOPACENPRES

#### PICNIC AREA

**Creating a Field Area like the Great** Lawn

#### 44%

Additional Safe Crossing on Barton Springs Road

46%

**Naturalizing Polo Field Area** 

30%

SOURCE: COMMUNITY SURVEY #4

MCBETH RECREATION CENTER

MAINTENANCE FACILITY

ZILKER DISC GOLF

ZILKER DISC GOLF

UFF-LEASH AREA

SUNSHINE CAMP

BARTON CREEK GREENBE

BARTON CREEK



## ZILKER BOTANICAL GARDEN

**POLO FIELD** LAWN

WELCOME CENTER

WELCOME PLAZA

**ZILKER PARK OCK GARDEN** 

ZILKER PONE

LAND BRIDGE

TOW

ANDREW ZILKER ROAD

and an

ENHANCED PLAYGROUND

ZILKER HILLSIDE THEATER


ARETAKER'S Cottage

**ZILKER PARK BOAT RENTA** 

RTON SPRINGS POOL

SUNKEN GARDEN

**ROCK ISLAND** 



## ZILKER TODAY BARTON SPRINGS POOL

## SUNSHINE CAMP

ZILKER HILLSIDE THEATER

TON SPRINGS POOL

TRAILHEAD

BARTON CREEK GREENBELT

BARTON CREEK

TOWEF

VDREW ZILKER ROAD

ZILKER PONDS

PLAYGROUND

#### **GREAT LAWN**

LOU NEFF ROAD

**RUGBY FIELD** 

COLO-

CARETAKE COTT

BARKING SPRINGS


SUNKEN

WRIGHT FIELD

ZILKER PARK BOAT RENTAL

UMLAUF SCULPTURE GARDEN & MUSEUM

MONKEY TREE



EARTON SPRINGS ROAD

## PLAN CONCEPT A - STITCH **BARTON SPRINGS POOL**

ANDREW ZILKER ROAD

## SUNSHINE CAMP

BARTON CREEK GREENBELT

**BARTON CREEK** 

OCK GARDEN

ZILKER CAFE

SOUTH PICN AREA

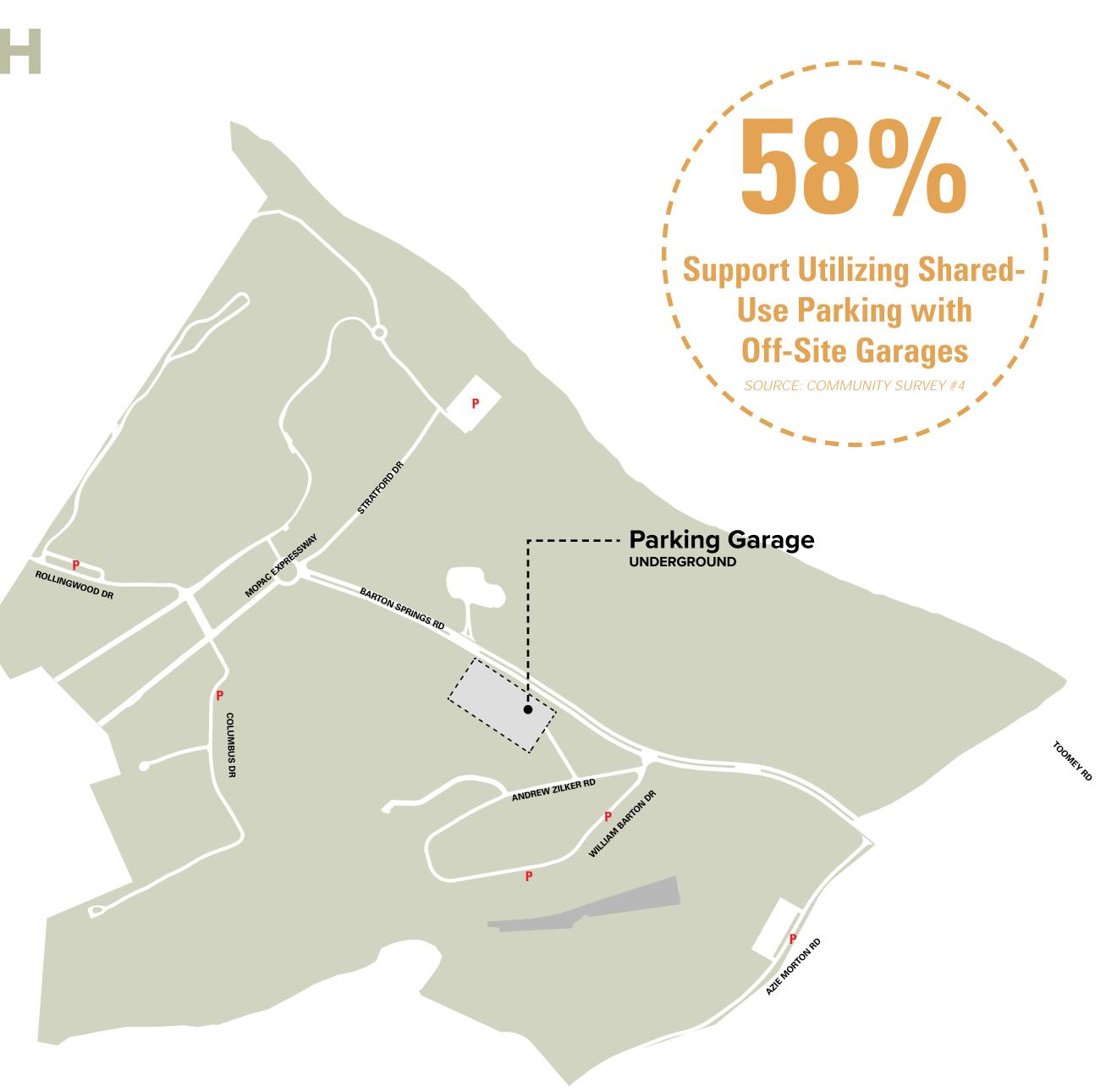
SOUTH ENTRANCE

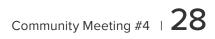




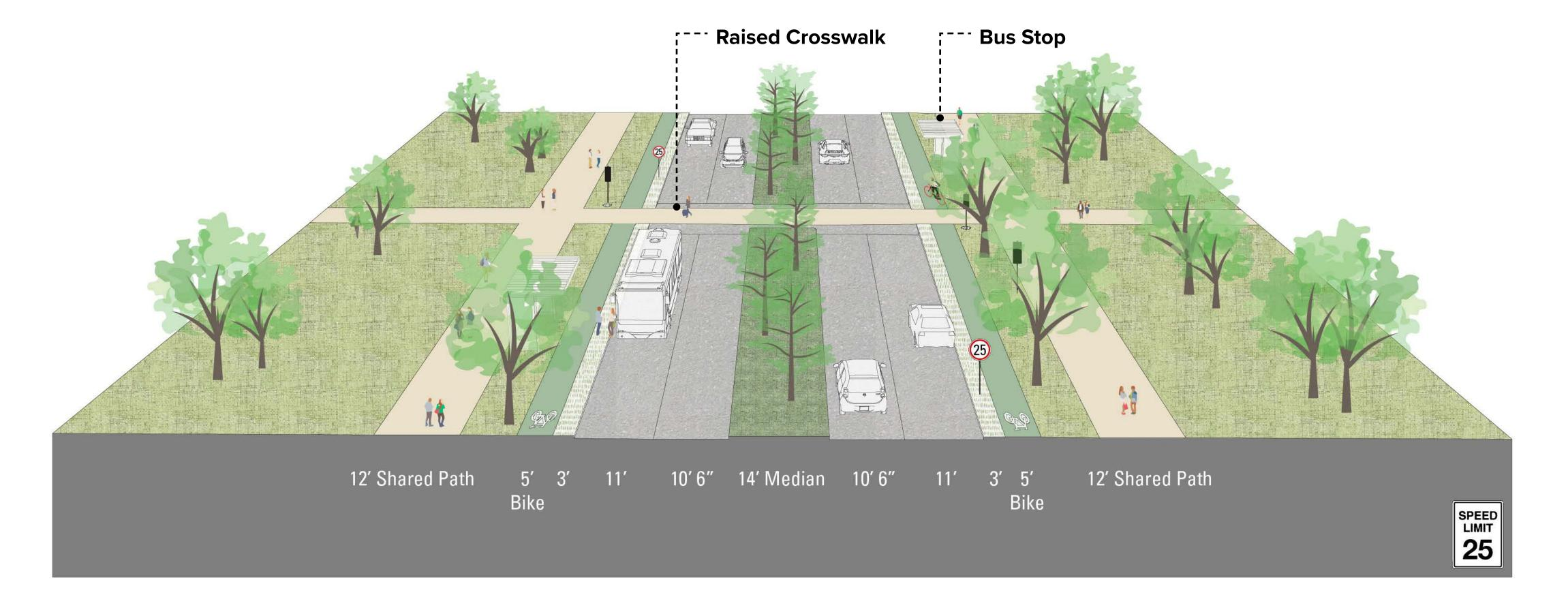
## **PLAN CONCEPT A - STITCH VEHICLE CIRCULATION AND PARKING**

**Underground Parking Garage: 1,700** Parking Under MoPac: 170 Parking along Rollingwood Dr: 70 Parking on the South Side of Barton Springs Pool: 160 Parking along William Barton Dr: 100 Parking along Columbus Dr: 35 Overall Parking Spaces: 2,235 Spaces






## **PLAN CONCEPT A - STITCH BARTON SPRINGS ROAD CONFIGURATION**



57'-0" R.O.W.

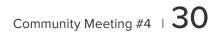
60'-0" R.O.W. Existing Barton Springs Road Width -----\_ \_ \_ \_ \_ \_ \_ \_ \_





## **PLAN CONCEPT A - STITCH** LAND BRIDGE SECTION





## PLAN CONCEPT A - STITCH INTERNAL SHUTTLE AND ZILKER EAGLE

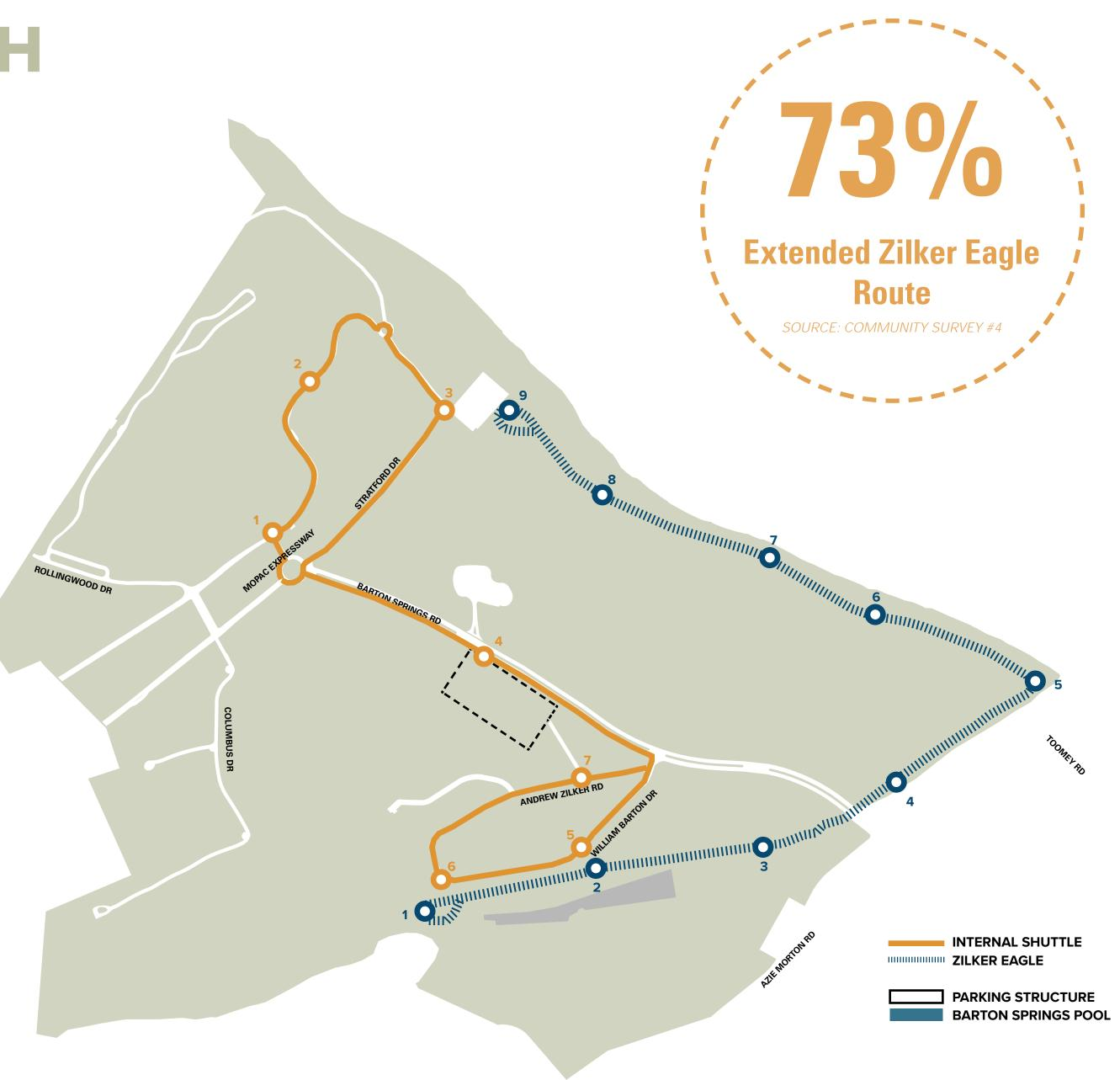
#### Routes

#### **Internal Shuttle Route**

- 1 > Nature Preserve
- **2** > Austin Nature and Science Center
- 3 > Lady Bird Lake
- **4 > Zilker Botanical Garden**
- **5 > Barton Springs Pool**
- 6 > Violet Crown Trail Head
- 7 > Land Bridge

#### Zilker Eagle Route

- 1 > Violet Crown Trail Head
- **2 > Barton Springs Pool**
- 3 > Sports Complex
- 4 > Toomey Road
- 5 > Lou Neff Point
- 6 > Great Lawn
- 7 > Lady Bird Lake
- 8 > Landfill
- 9 >Landfill Parking



### PLAN CONCEPT A - STITCH **PEDESTRIAN/BIKE CIRCULATION**

<b>Overall Shared Use Path:</b> <b>Overall Pedestrian Trail:</b>	8.9 Miles 9.5 Miles
<b>Overall Trails:</b>	18.4 Miles
Existing Trail:	12.6 Miles



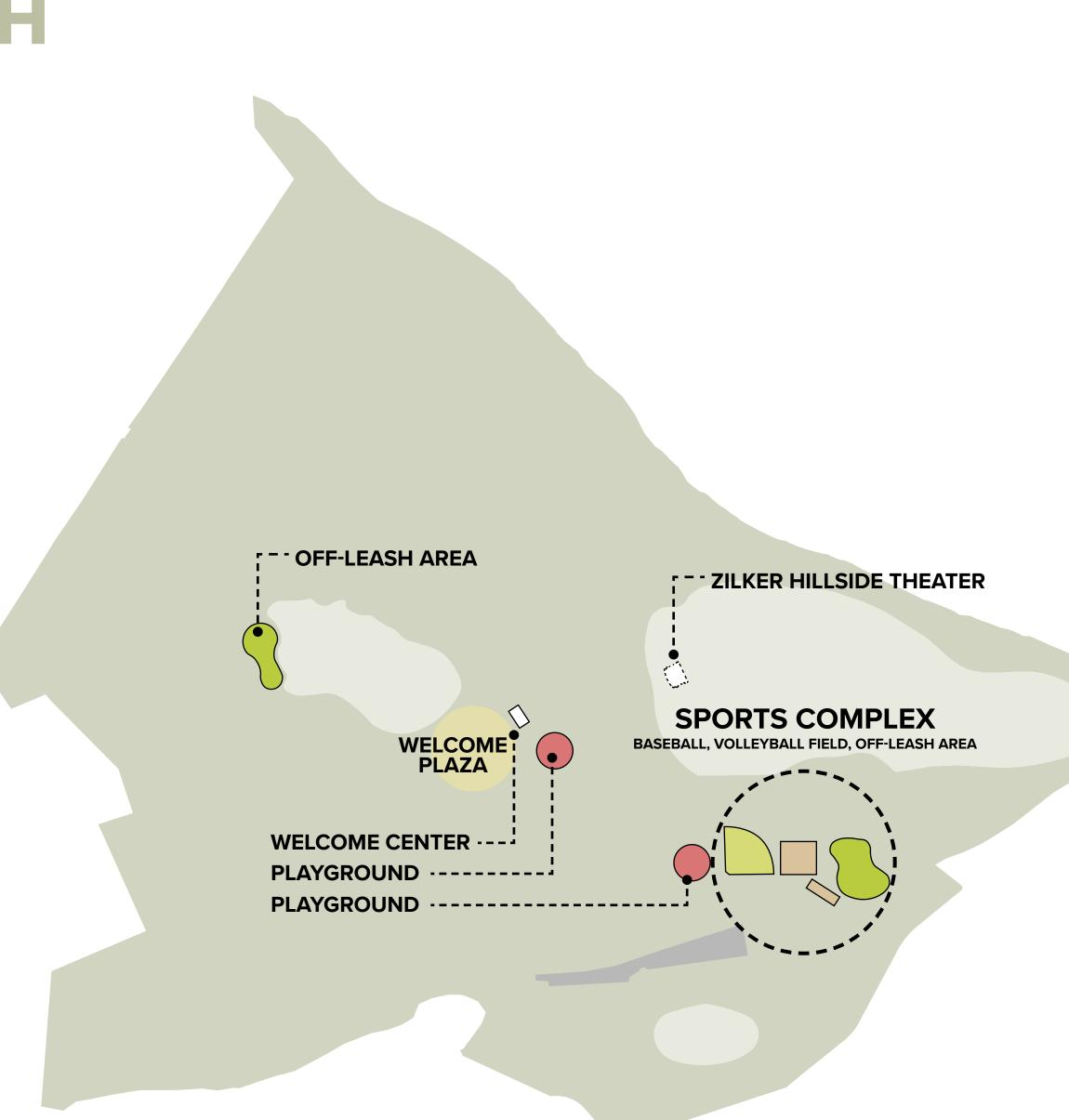





## **PLAN CONCEPT A - STITCH** PROGRAMMING

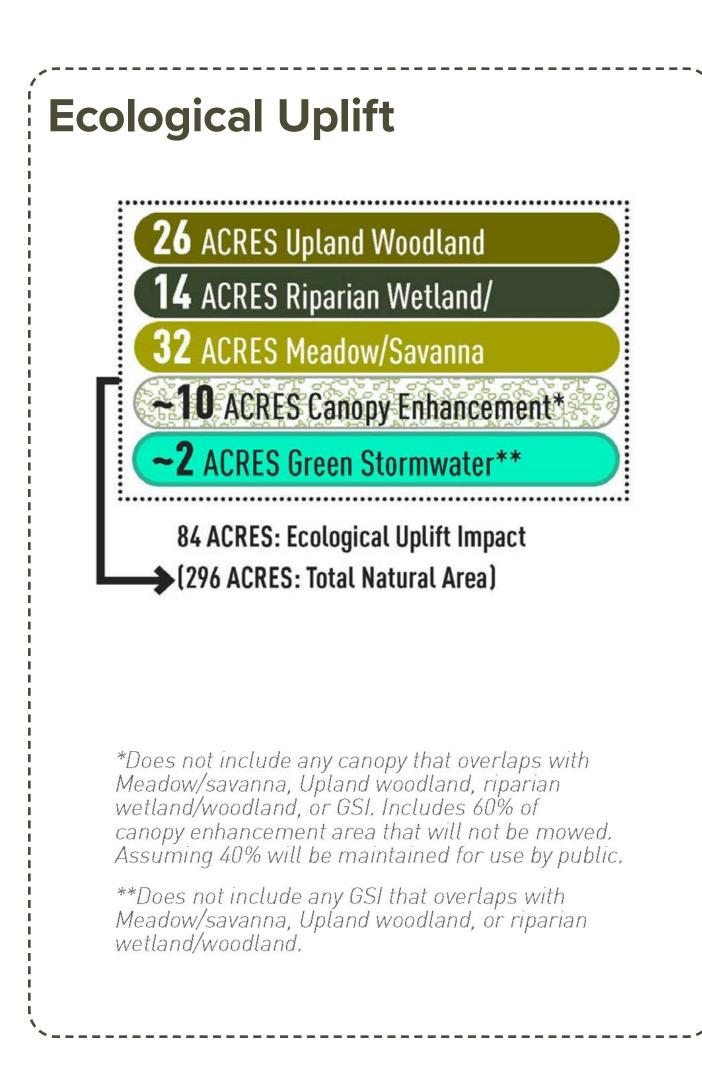
#### **Program List**

Program Distribution	Concentrated in the center where land bridge	
	located	
Welcome Center	In the land bridge area	
Caretakers Cottage	No Change	
Playgrounds	2 Playgrounds	
Great Lawn	Keep the existing volleyball location.	
	Pedestrian and biking only in daily time.	
Polo Field	Heart of the park with land bridge	
	Concentrated programs such as playground,	
	picnic area around the land bridge	
Off-leash Area	Relocated to Polo Field	
	South side of BSP	
Butler Shores Hike	Remains As Is With Erosion and Green	
and Bike Trail	Infrastructure Improvements	
Violet Crown Trail	Improved with new trailhead masterplan	
Nature Preserve Trail	No change in Program	
Volleyball	South side of the pool	
Disc Golf	No Change	
Rugby Field	Moved to Polo Field Lawn	
Barton Creek	Additional Bridge added in Barton Springs	
Crossing	Dam area	
Sunken Gardens	Restored	
Shooting Range Area	No Programmatic Change	
Southball Field	No Change	
Removed Program	Polo Field Informal Parking, Partial closure for	
	Vehicular Traffic on Andrew Zilker Road and	
	Columbus Drive	

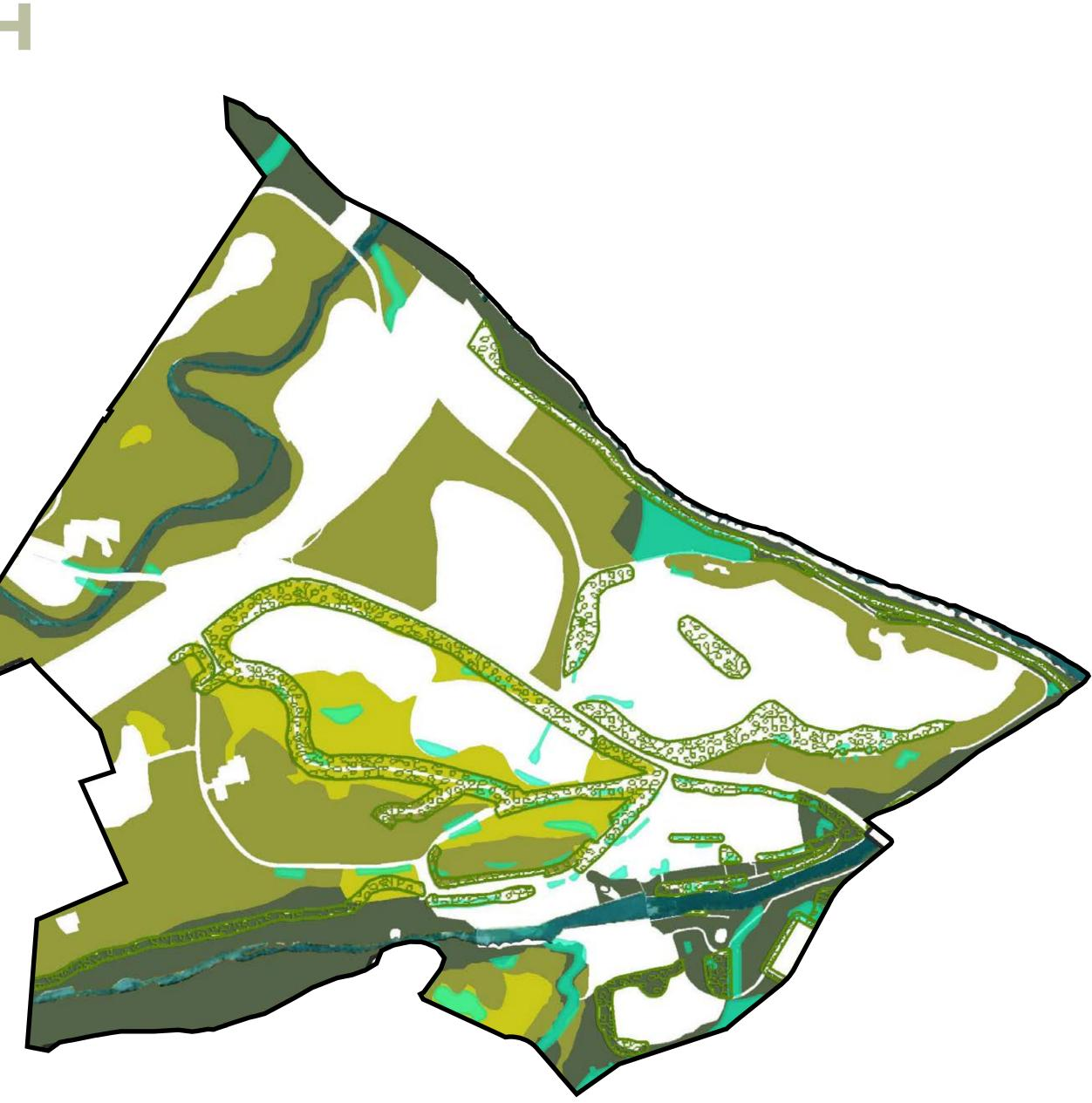


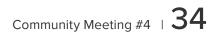


## **PLAN CONCEPT A - STITCH** ECOLOGY









## PLAN CONCEPT A - STITCH LAND BRIDGE PERSPECTIVE



## PLAN CONCEPT A - STITCH **KEY TAKEAWAYS**

## Land bridge

 Sports complex at Rugby Field Removal of vehicular traffic from Lou Neff Disconnection of Columbus Drive Ecological uplift of Butler Landfill with some surface lot parking Pedestrian bridge at Toomey Road extension Barton Springs Road (2 lanes of traffic, no on-street parking) Off-leash area in Polo Field Lawn Additional pedestrian/bike bridge connections across Barton Creek New location of Zilker Hillside Theater (Great Lawn area) Stratford Drive realignment east of MoPac and closure of existing Stratford alignment to vehicular traffic



