PLAN CONCEPTS

THREE CONCEPTS



STITCH







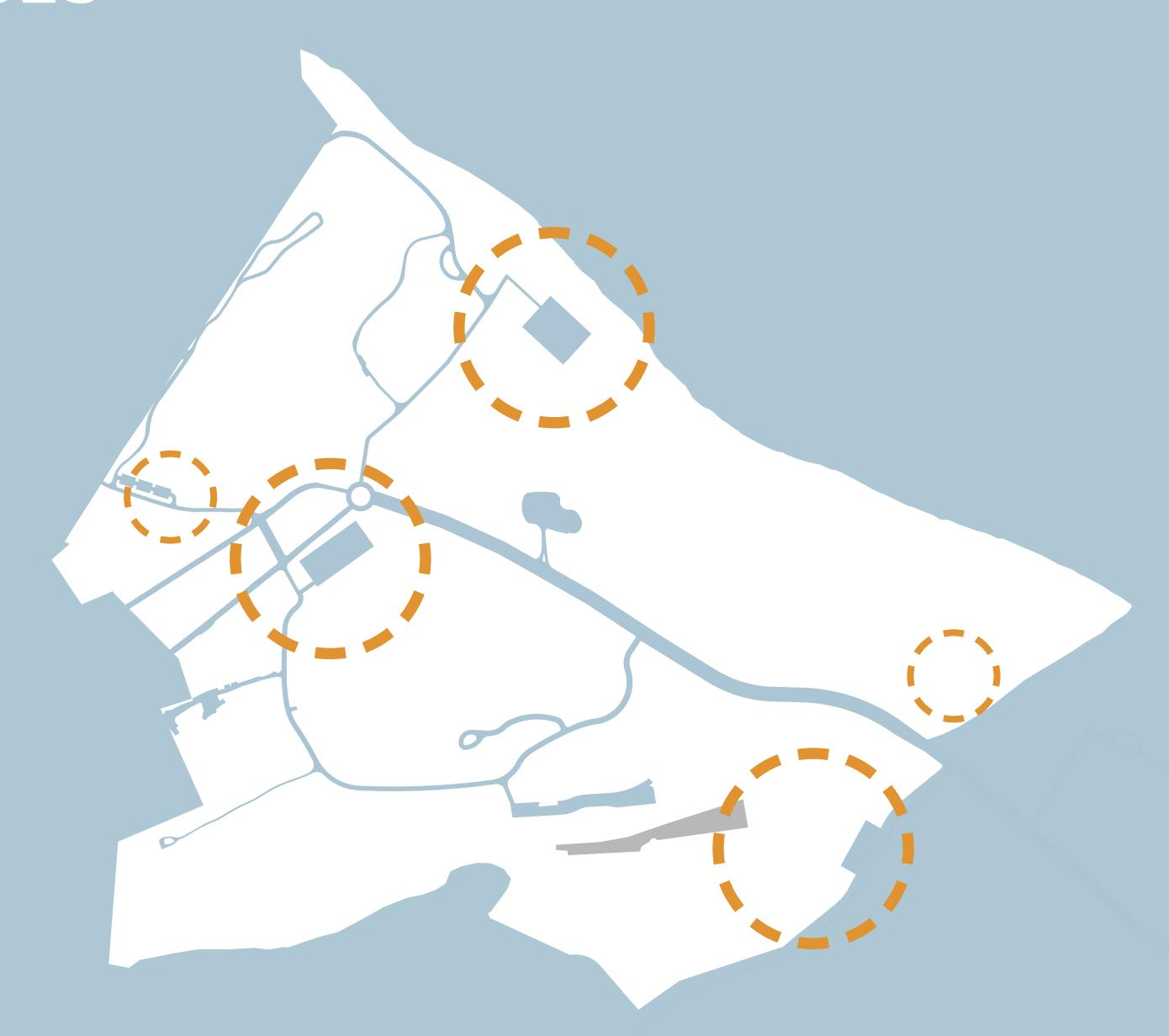
REGENERATE

ELEMENTS COMMON TO ALL CONCEPTS

- Barton Creek rehabilitation
- •Green stormwater infrastructure
- Ecological Uplift
- Rehabilitation of the Butler Landfill
- Programming nodes that are connected with pathways/people mover
- Address Azie Morton Road
- •Address southern part of park by Azie Morton Road parking, access
- Water Budget
- Universal ADA accessibility
- Zilker Eagle and Internal Shuttle routes to move people within the park

CONCEPT

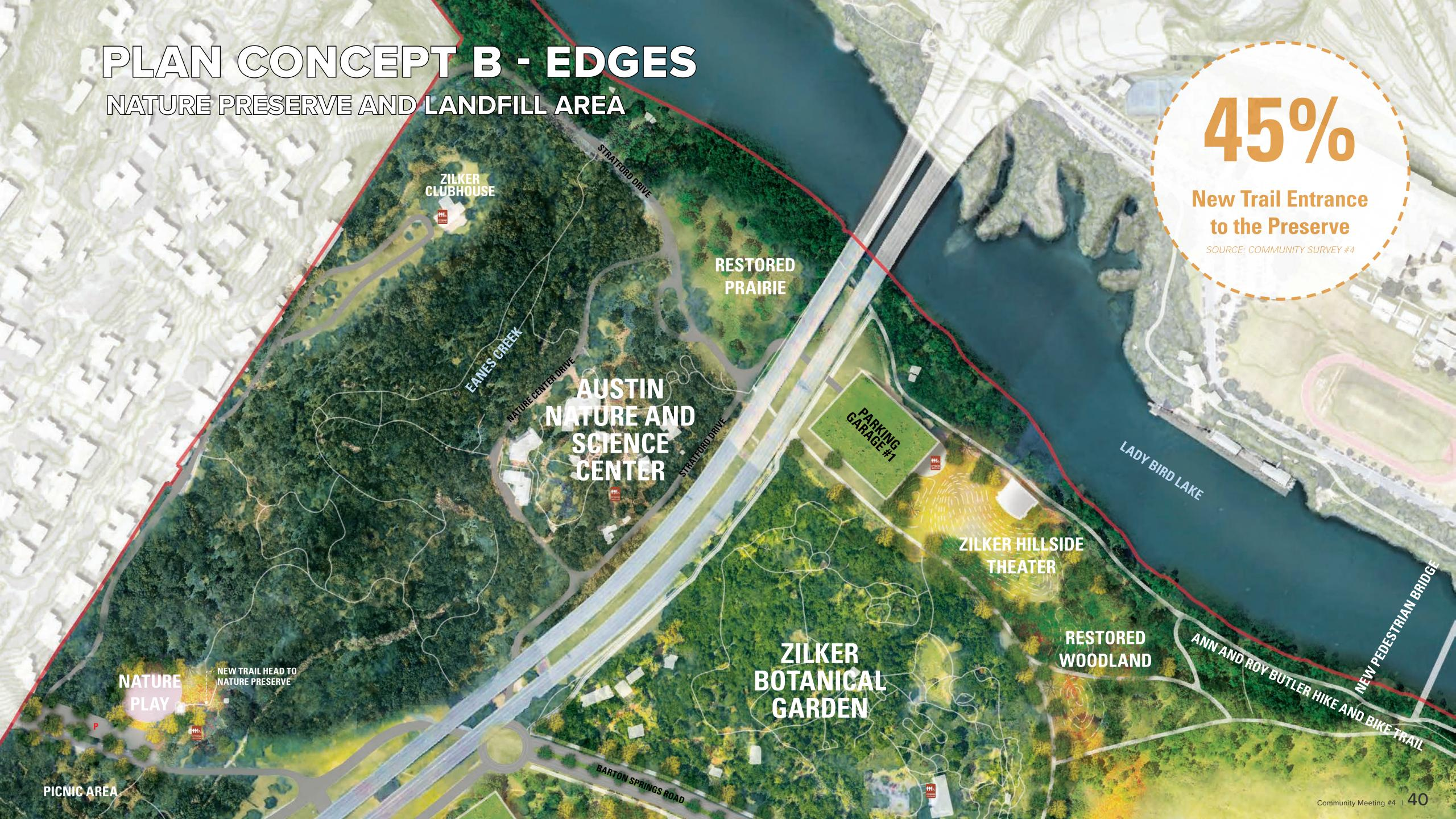
49%
Park Programming should be Distributed as Nodes
SOURCE: COMMUNITY SURVEY #4



PLAN CONCEPT B - EDGES **PLAN VIEW** Butler Hike and Bike Trail Great Lawn Pedestrian Bridge Rugby Field Fallout Shelter Caretaker's Cottage Playground Barton Creek Shore Sunken Garden Barton Springs Pools Hillside Theater Violet Crown Trailhead Barton Creek Girl Scout Cabin **15** Disc Golf Green Infrastructure **Botanical Garden** 1 Landfill Area Butler Hike and Bike Trail Preserve Lake Entrance Eanes Creek Nature & Science Center Preserve Outlook Historic Pistol Range MOPAC /Rollingwood Intersection 25 Picnic Area Cap Metro Bus Stop

Community Meeting #4 | 38

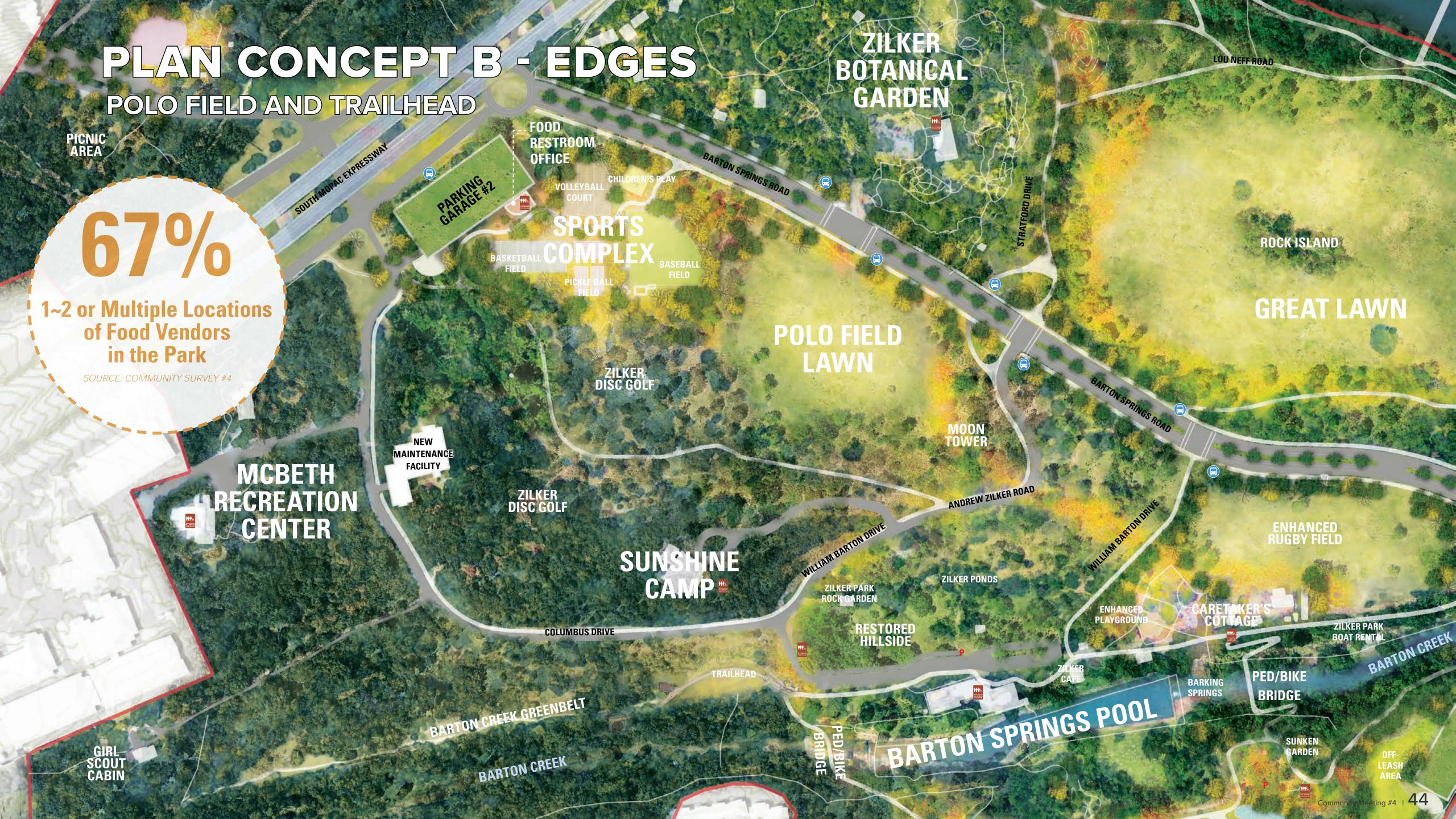

















VEHICULAR CIRCULATION AND PARKING

• Parking for Barton Springs Pool: 145

Parallel Parking Along Barton Springs Road: 320

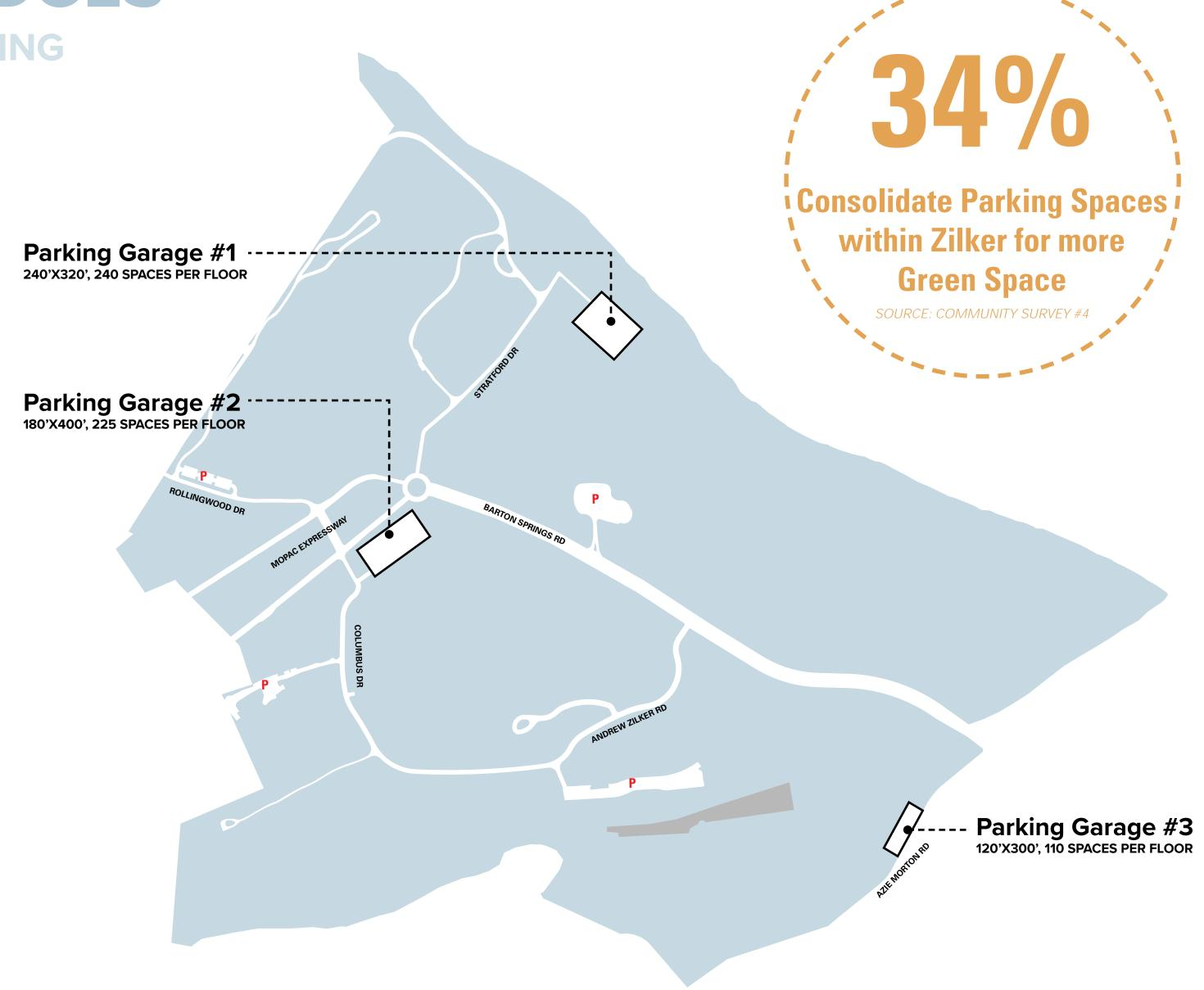
• 4-Story Parking Garage: 1,860

• 3-Story Parking Garage: 330

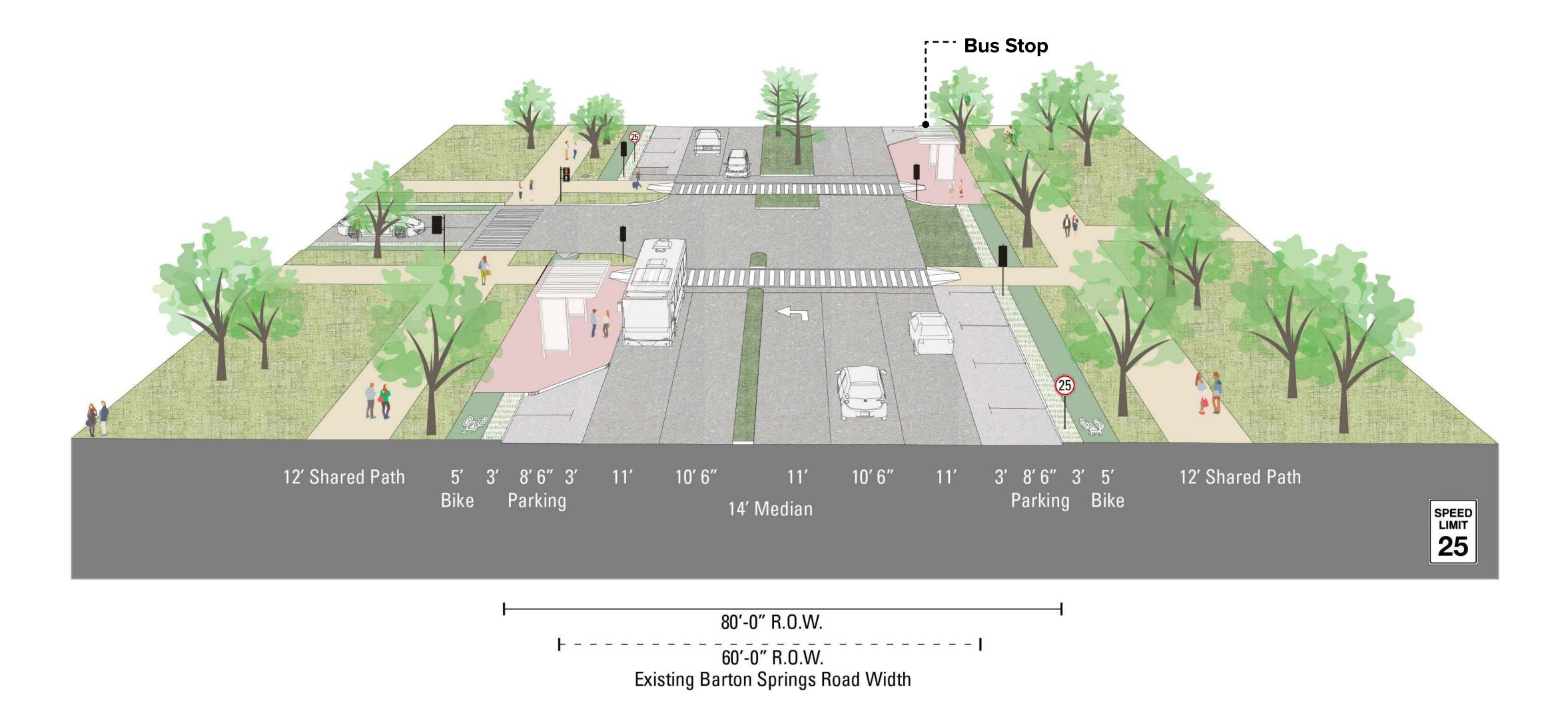
Parking beside Pistol Range: 60

Overall Parking Spaces:

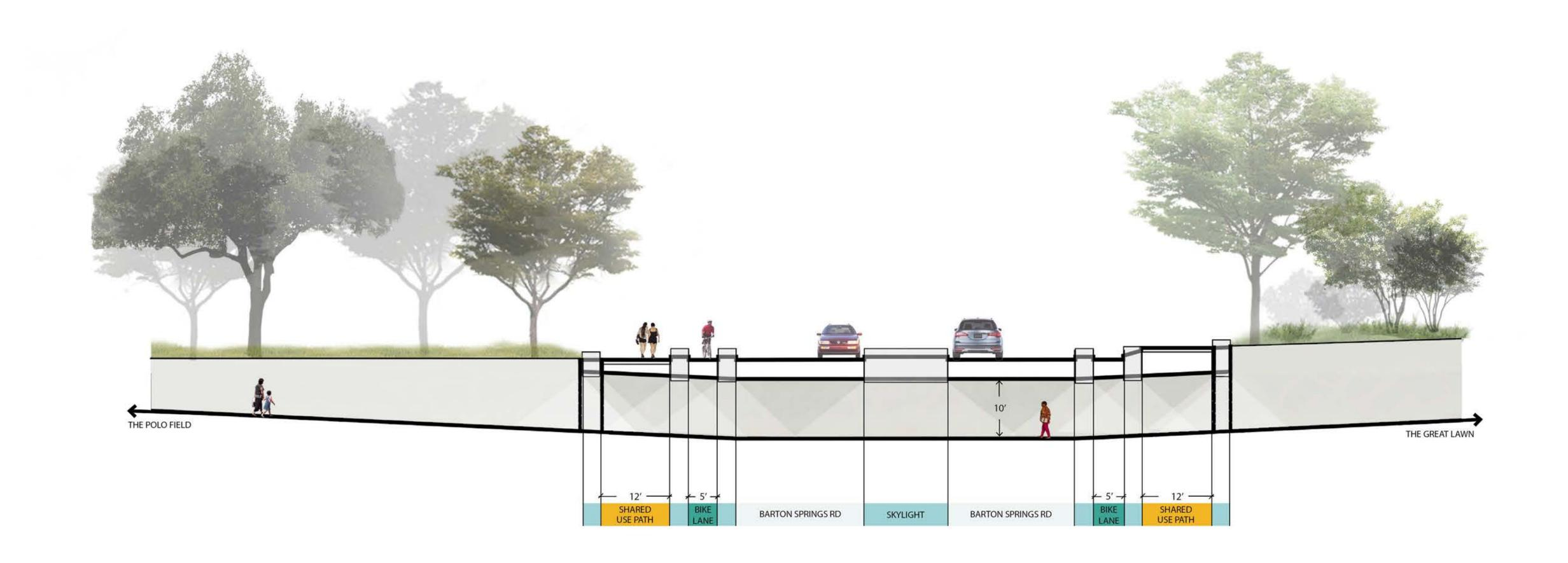
2,715 Spaces




BARTON SPRINGS ROAD CONFIGURATION



UNDERPASS SECTION



PEDESTRIAN BRIDGE



INTERNAL SHUTTLE AND ZILKER EAGLE

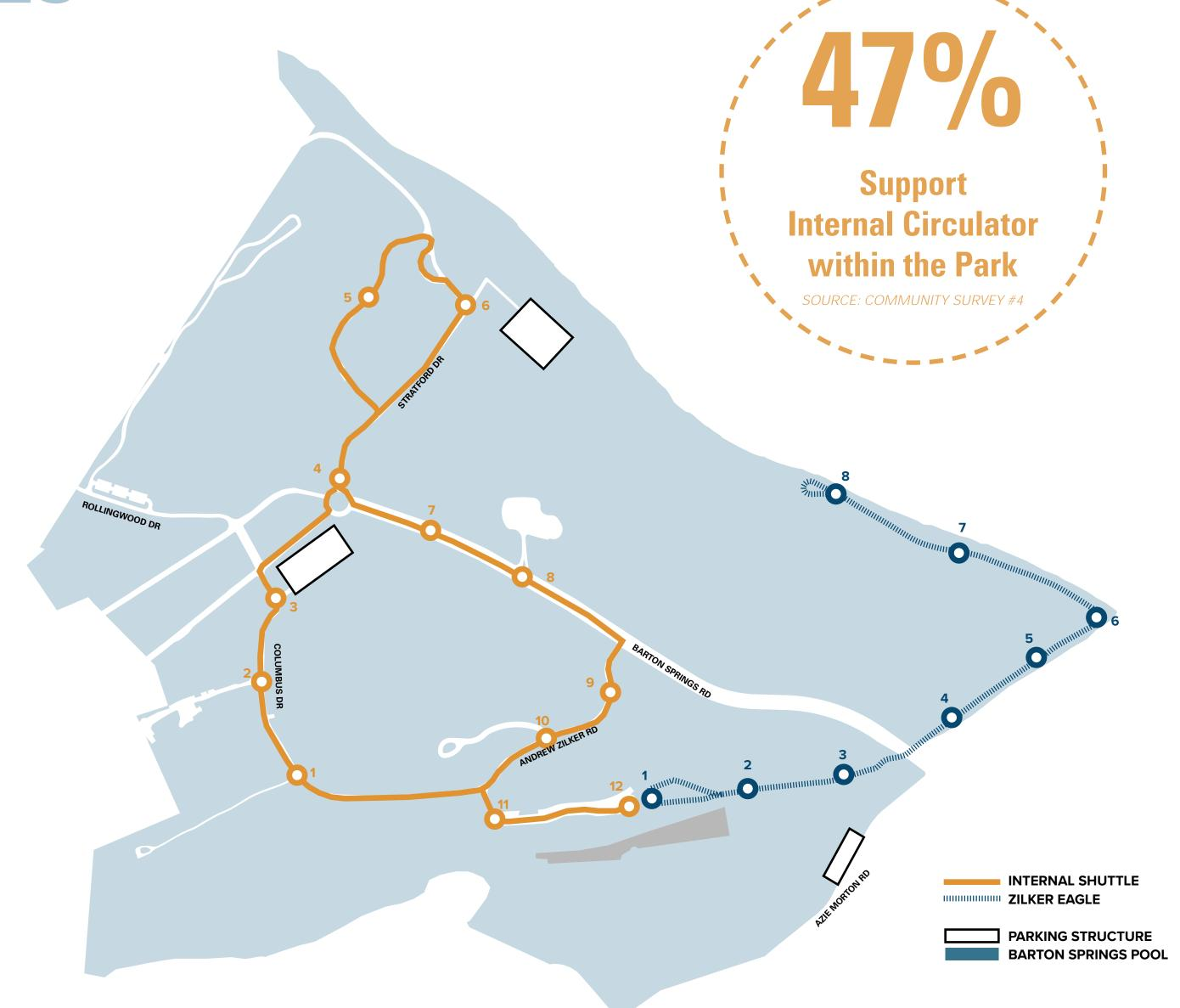
Routes

Internal Shuttle Route

- 1 > Girl Scout Cabin
- 2 > McBeth Recreation Center
- 3 > Parking Structure #2
- 4 > Nature Preserve
- **5** > Austin Nature and Science Center
- 6 > Lady Bird Lake
- **7 > Sports Complex**
- 8 > Zilker Botanical Garden
- 9 > Rugby Field
- 10 > Sunshine Camp
- 11 > Violet Crown Trail Head
- 12 > Barton Springs Pool

Zilker Eagle Route

- 1 > Barton Springs Pool
- 2 > Caretaker's Cottage
- 3 > Pecan Grove Picnic Area
- 4 > All-Access Playground
- **5** > Toomey Road
- 6 > Lou Neff Point
- 7 > Great Lawn
- 8 > Lady Bird Lake



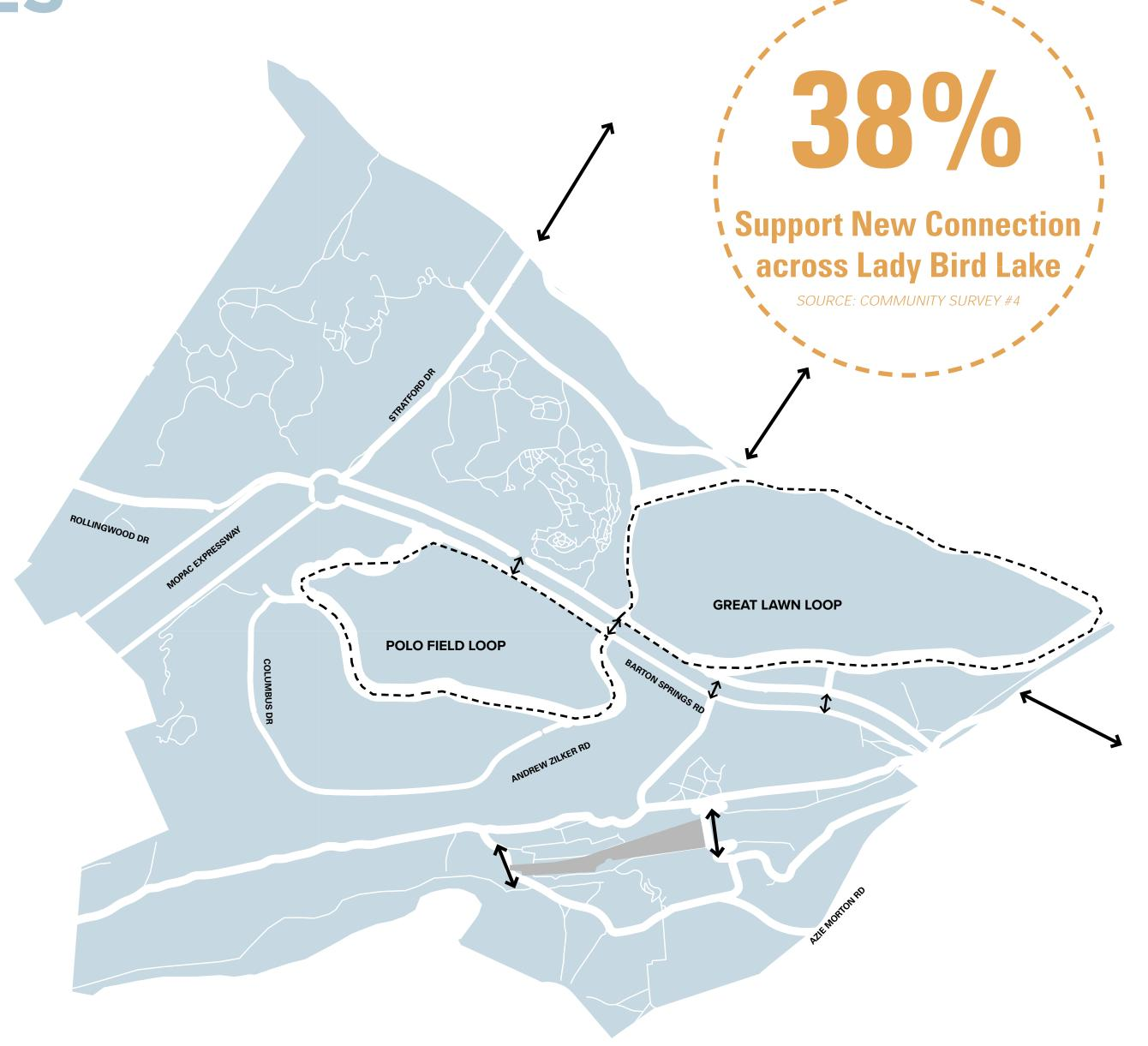
PEDESTRIAN AND BIKE CIRCULATION

Overall Shared Use Path: 7.3 Miles • Great Lawn Loop: **1.1 Mi** Polo Field Loop: 0.8 Mi Shared Use Path: 5.4 Mi

Overall Pedestrian Trail: 7.5 Miles

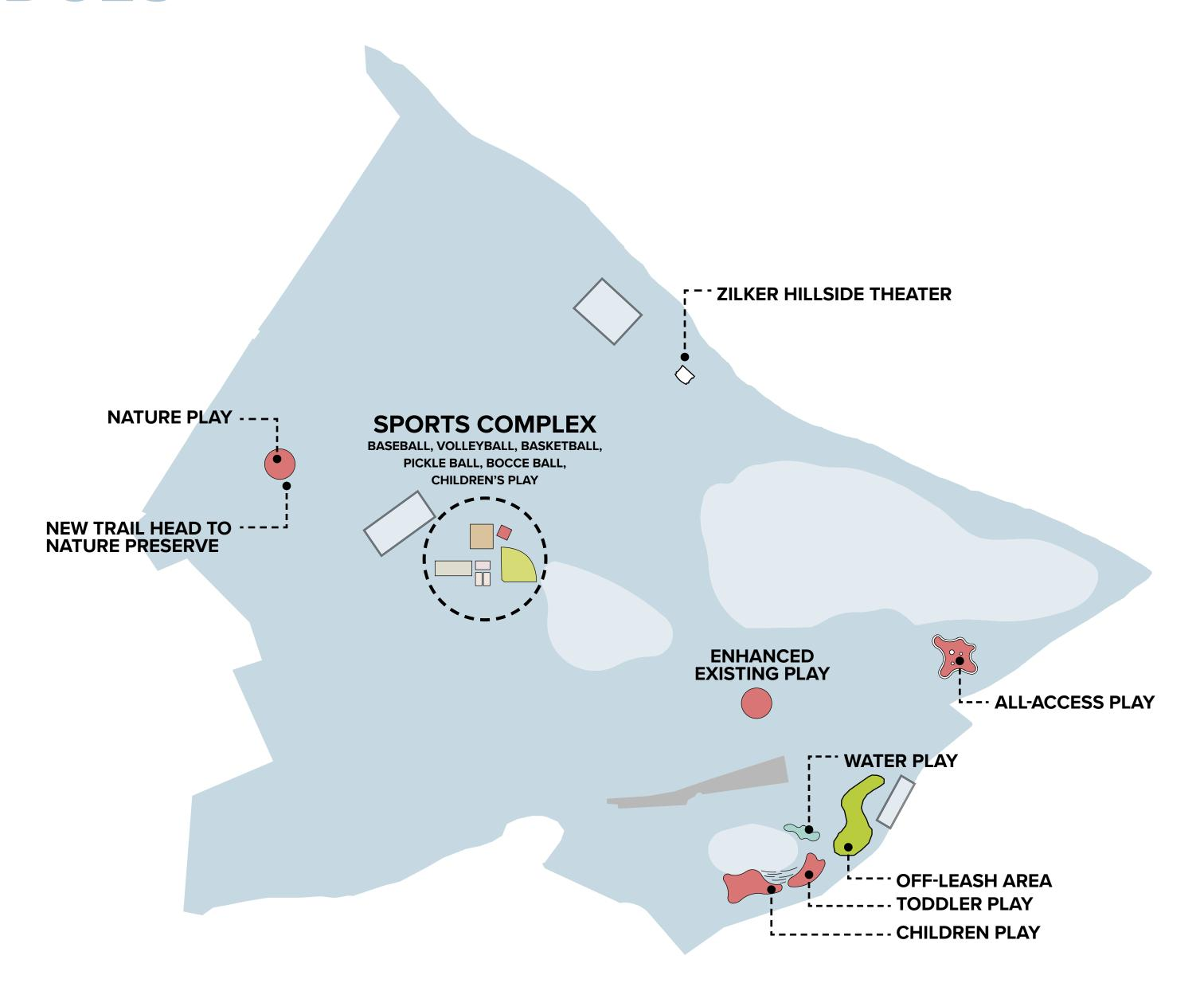
14.8 Miles Overall Trails:

Existing Trail: 12.6 Miles



PROGRAMMING

Program List Concentrated in the edges **Program Distribution Welcome Center** Off-Site No Change Caretakers Cottage 7 Different Types of Playground with Restrooms **Playgrounds** Volleyball Relocated to Polo Field **Great Lawn** Traffic is Calmed and Green Stormwater is implemented Sports Complex Polo Field Flex Lawn Parking Structure Polo Field: Off-Leash Off-leash Area South side of pool: Fenced **Butler Shores Hike and** | Separate Pedestrian and Bike Paths are **Bike Trail** Provided Piers for water contact **Violet Crown Trail** Improved with new trailhead masterplan **Nature Preserve Trail** Improve with new trailhead Volleyball To the new sports complex (Polo Field) - 6 courts **Disc Golf** To Polo Field **Rugby Field** Extended Additional Bridge where **Barton Creek Crossing** : Extension of Toomey Rd : West side of BSP" **Sunken Gardens** Restored New Trailhead to Nature Preserve Trail **Shooting Range Area** Playground Moved to Sports Complex Southball Field Polo Field Informal Parking, Andrew Zilker Road Removed Program for Vehicular Traffic



ECOLOGY

Ecological Uplift

21 ACRES Upland Woodland

12 ACRES Riparian Wetland/

36 ACRES Meadow/Savanna

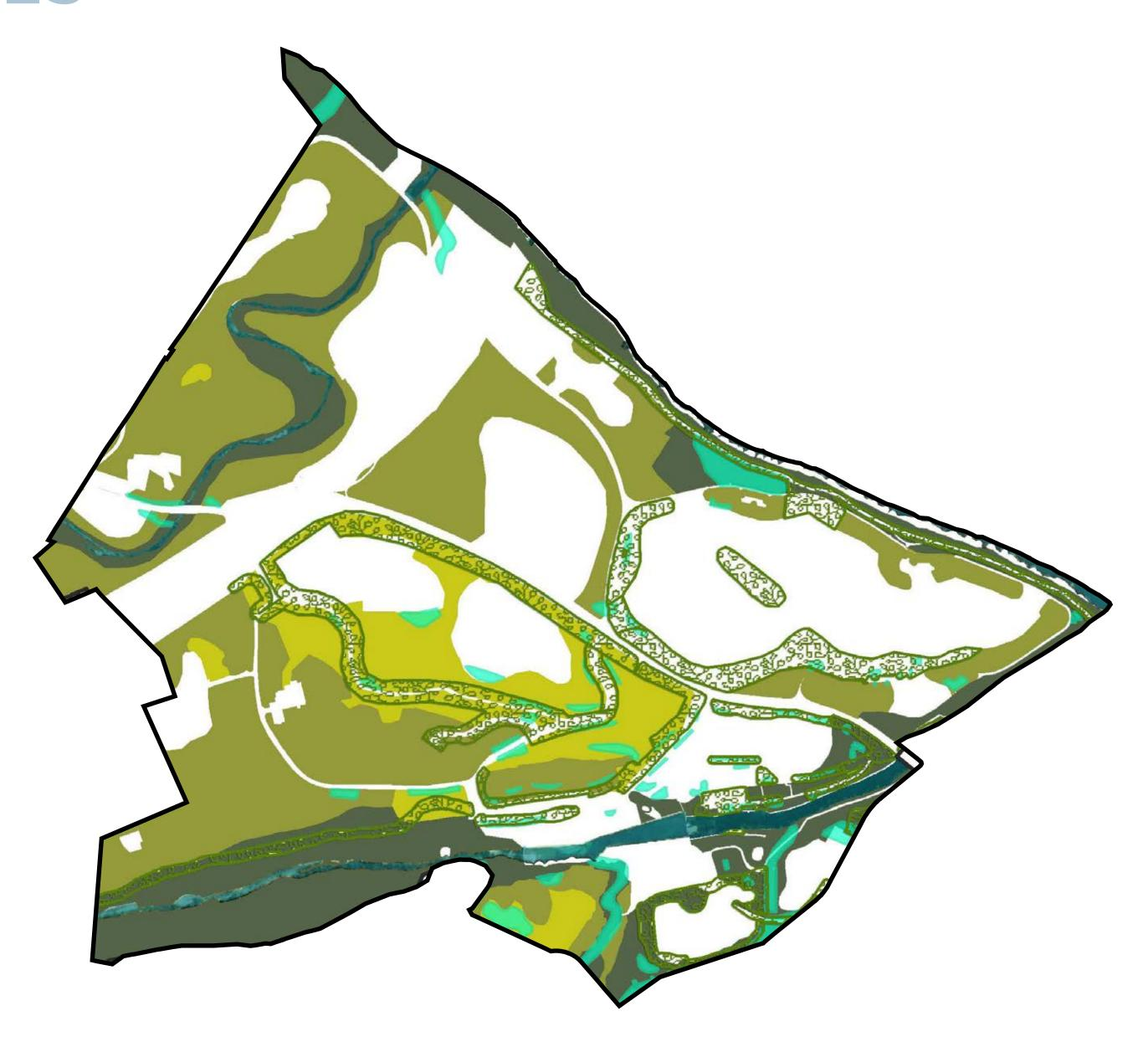
~10 ACRES Canopy Enhancement*

~2 ACRES Green Stormwater**

81 ACRES: Ecological Uplift Impact ★(293 ACRES: Total Natural Area)

*Does not include any canopy that overlaps with Meadow/savanna, Upland woodland, riparian wetland/woodland, or GSI. Includes 60% of canopy enhancement area that will not be mowed. Assuming 40% will be maintained for use by public.

**Does not include any GSI that overlaps with Meadow/savanna, Upland woodland, or riparian wetland/woodland.





KEY TAKEAWAYS

- Parking garages at the perimeter of the park
- Sports complex at Polo Field Lawn
- Tunnel under Barton Springs Road for pedestrians and bikes
- Removal of vehicular traffic from Lou Neff
- Removal of vehicular traffic from Andrew Zilker Road
- Ecological uplift of Butler Landfill adjacent to parking garage and Zilker Hillside Theater
- Pedestrian bridge at Toomey Road extension
- Barton Springs Road (2 lanes of traffic, on-street parking)
- Pedestrian/bike bridge across Lady Bird Lake to connect to Austin High area
- Nature Playground and new trailhead on west side of MoPac in the Zilker Preserve
- Off-leash area near Azie Morton Road / southern part of Zilker Park
- Playground in southern part of Zilker Park
- Additional pedestrian/bike bridge connections across Barton Creek
- New location of Zilker Hillside Theater (Great Lawn area)
- Stratford Drive realignment west of MoPac and closure of existing Stratford alignment to vehicular traffic