

ZILKER PARK

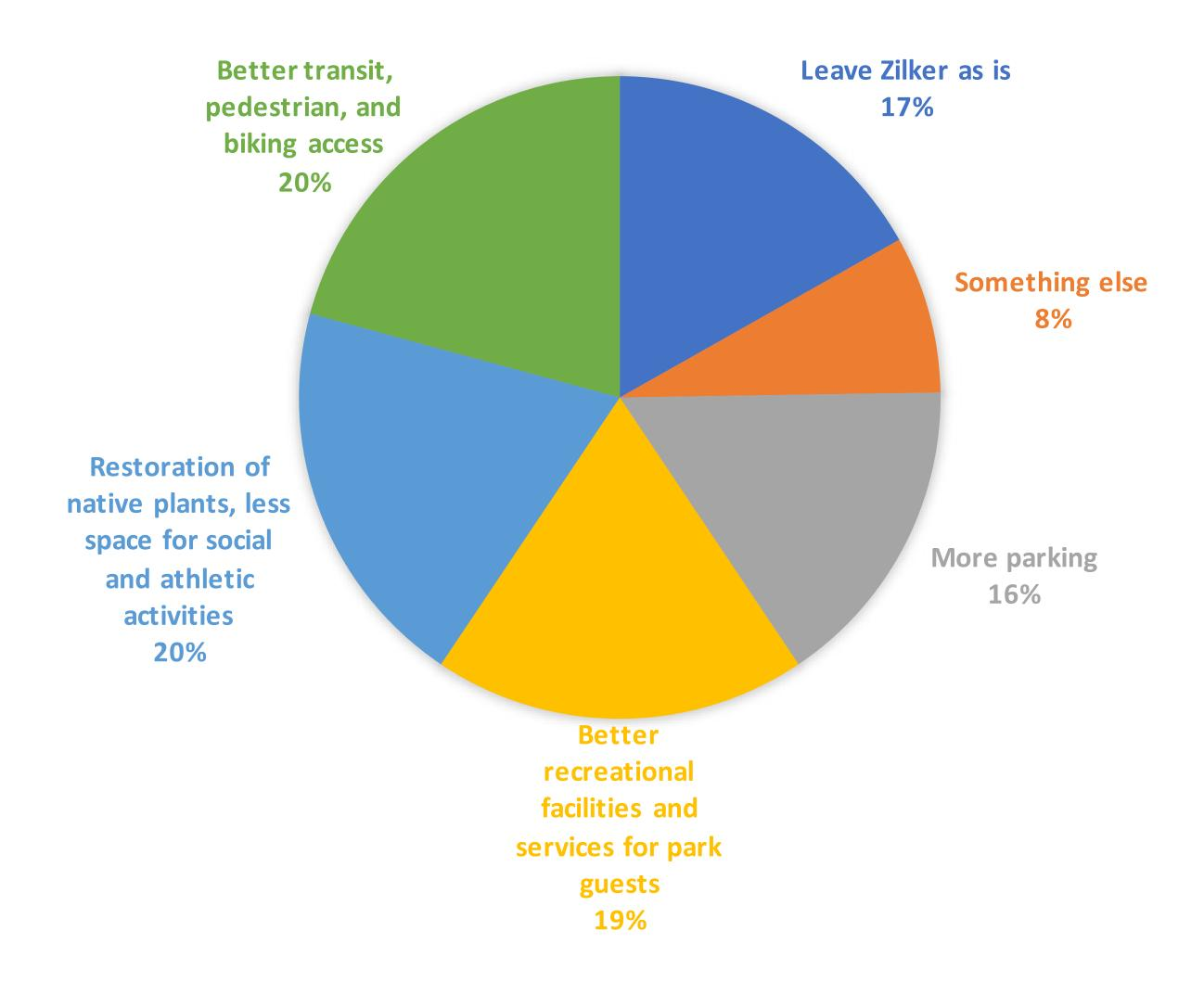
Notley/Monitor Poll: Austinites can't agree on greatest park challenges or solutions

WEDNESDAY, FEBRUARY 15, 2023 BY NINA HERNANDEZ

Austin residents regularly use city parks but are divided over how they should be maintained, according to a January/February poll of 429 voters commissioned by Notley and conducted by national pollster Change Research for the Austin Monitor.

The poll comes as Austin leaders continue to focus on parks and open space and projects like the Texas Capitol Complex and the Waterloo Greenway, and as the city considers its role in the Interstate 35 Capital Express project. The city is working with the Texas Department of Transportation to incorporate open and park space into the designs for the section that will run through Austin.

Zilker Park is undergoing a planning process called the Zilker Metropolitan Park Vision Plan. What do you think is the most critical improvement that can be made to Zilker Park?




ZILKER PARK: AN AUSTIN TREASURE












CALL TO ACTION

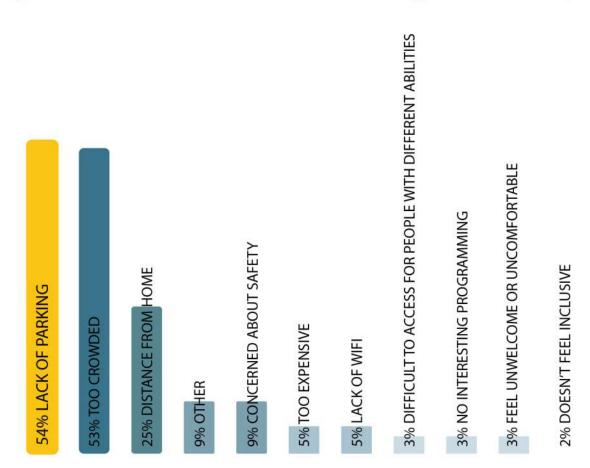
How well are the following facilities or amenities meeting your and your family's needs?

NATURAL AREAS	80%	12%	8%
	MEET NEEDS	DOES NOT MEET NEEDS	NO OPINION
PARKING AREAS	45%	46%	9%
	MEET NEEDS	DOES NOT MEET NEEDS	NO OPINION
PICNIC AREAS	59%	17%	24%
	MEET NEEDS	DOES NOT MEET NEEDS	NO OPINION
SPORT COURTS OR FIELDS	45%	15%	40%
	MEET NEEDS	DOES NOT MEET NEEDS	NO OPINION
TRAILS	79%	13%	7%
	MEET NEEDS	DOES NOT MEET NEEDS	NO OPINION
WATER ACCESS POINTS	34%	22%	44%
FOR PERSONAL WATERCRAFT	MEET NEEDS	DOES NOT MEET NEEDS	NO OPINION
WATERFRONT VIEWING AREAS	60%	22%	18%
	MEET NEEDS	DOES NOT MEET NEEDS	NO OPINION

PARKING ON THE LAWN AREA



If you DO NOT visit or avoid visiting Zilker Park, why?



54% Lack of Parking







CALL TO ACTION

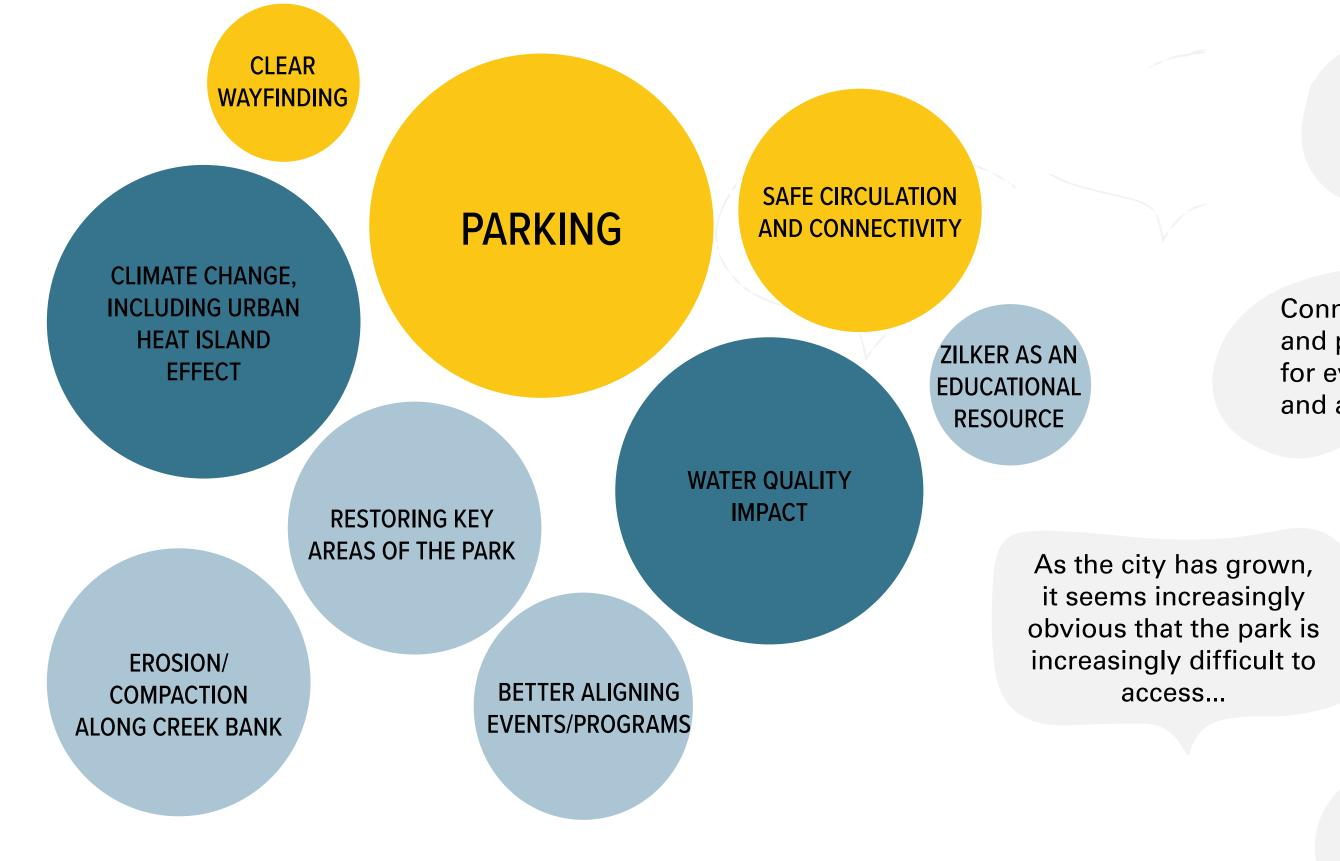
Add more parking.

Bicycle infrastructure on Azie Morton is badly needed to access the springs safely...

ACCESSIBILITY.
ACCESSIBILITY...

Barton Springs is a true Austin jewel. Ensure that it remains very easy to access...

> a dedicated bike lane...



Consider a land bridge!!

Connections and programs for every age and ability

Barton Springs road needs to be moved underground...

Bury Barton
Springs Road and
connect Zilker
park to Barton
springs...

What We Heard The Zilker Park Vision Plan Should Address

WHAT IS A VISION PLAN?

What it is

Outlines the long-term vision, principles, goals, and strategies for the enhancement, management, and operation of Zilker Park

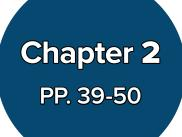
What it is <u>not</u>

Detailed design or construction plans

Detailed plans for day to day park management and maintenance

Detailed budgeting for park enhancements

GUIDING PRINCIPLES AND GOALS





ZILKER PARK VISION PLAN AND AUSTIN STRATEGIC MOBILITY PLAN

Mobility Goals

In reviewing past public engagement efforts, eight mobility goals emerged as recurring themes raised by Austin residents that serve as the goals for the Austin Strategic Mobility Plan: Commuter Delay, Travel Choice, Health & Safety, Affordability, Sustainability, Placemaking, Economic Prosperity, and Innovation.













Commuter Delay

Reduce the amount of time workers spend traveling between home and work.



Placemaking

Build a transportation network that encourages social interaction through quality urban design, and connects users to the many places that make Austin unique.



Travel Choice

Promote a balanced transportation network and the ability to make informed choices based on personal needs and preferences.



Economic Prosperity



Promote economic growth for individuals and the city through strategic investments in transportation networks that meet the needs of the 21st century.



Affordability

Lower the cost of traveling in Austin by providing affordable travel options.



Sustainability



Promote integrated designs and quality additions to the built environment while reducing impacts and promoting efficient use of public resources.



Health and Safety



Protect Austinites by lowering the risk of travelrelated injury and promoting public health.









Draw inspiration from forward-looking cities around the world, change the way we think about what's possible, and set an example for the rest of the country.

ZILKER PARK VISION PLAN

-- COMMUNITY SURVEY #2

833 PARTICIPANTS, 370 COMMENTS

JUN 29, 2021 - JUL 31, 2021

Project Schedule

4,062 PARTICIPANTS, 10,253 VIEWS, 4,606 COMMENTS

7 TAG Meetings 5 Virtual Meetings 1 In-Person Open House COMMUNITY **6 Community Surveys MEETING #3 5 PARB Working Group Meetings ALTERNATIVES** 127 Zoom Participants 7 Facebook Live FINAL DRAFT VISION PLAN •-----103 Live Poll Participants 107 Questions/Comments **REVIEW AND ADOPTION PROJECT** SMALL GROUP :---- POP-UP **TAG MEETING** 2023 **KICK-OFF DISCUSSIONS SERIES #1** - POP-UP **POP-UP** --POP-UP 19 POP-UPS FEB 1ST **16 DISCUSSIONS** SERIES #2 SERIES #3 SERIES #4 **27 POP-UPS 21 POP-UPS 34 POP-UPS MEETING** TAG MEETING----1 TAG MEETING - - -**AUG SEP** NOV APR MAY JUN JUL AUG SEP OCT NOV DEC MAR APR MAY JUN JUL OCT DEC JAN **FEB** 2021 2022 *---- SMALL GROUP L--- TAG MEETING TAG - = **MEETING DISCUSSIONS** TAG KICK-OFF MEETING **COMMUNITY COMMUNITY COMMUNITY 8 DISCUSSIONS COMMUNITY MEETING #1 MEETING #2 MEETING #4 MEETING #5** INTRO TO THE PROJECT **PROGRAMMING PLAN CONCEPTS DRAFT PLAN AND IMPLEMENTATION** 140 Zoom Participants 100 Zoom Participants 177 Zoom Participants 125 Live Poll Participants 63 Live Poll Participants 27 Facebook Live **DEC 7 2022 - VIRTUAL** 14 Facebook Live Participants 15 Facebook Live Participants 148 Live Poll Participants **DEC 10 2022 - IN PERSON** 63 Questions/Comments 102 Questions/Comments 235 Questions/Comments **COMMUNITY SURVEY #5 COMMUNITY SURVEY #3** COMMUNITY SURVEY #6 ---FEB 15, 2022 - APR 10, 2022 AUG 10, 2021 - OCT 4, 2021 NOV 15, 2022 - JAN 8, 2023 **820 PARTICIPANTS** 708 PARTICIPANTS, 6,487 VIEWS, 858 COMMENTS **COMMUNITY SURVEY #1** DEC 4, 2020 - JUN 4, 2021

COMMUNITY SURVEY #4

955 PARTICIPANTS, 3,902 VIEWS, 1,304 COMMENTS


OCT 25, 2021 - JAN 10, 2022

Chapter 4PP. 99-114

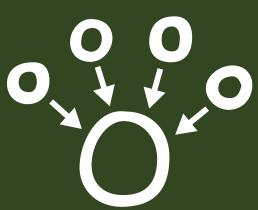
101 Pop-Ups

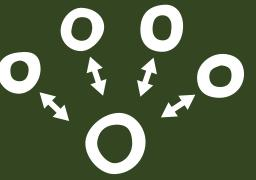
24 Small Group Discussions

IAP2 SPECTRUM OF PUBLIC PARTICIPATION



Board Display





Key Stakeholders

Technical Advisory Group

Sustainability

Accessibility



Equity, Diversity, and Inclusion



Nature and Ecology



Consult Involve Goal To provide balanced and objective To work with the public to make To obtain feedback on analysis, information in a timely manner issues, alternatives, and decisions sure that concerns and aspirations are considered and understood **Promise** We will keep you informed We will work with you to ensure We will listen to and acknowledge your concerns and aspirations are your concerns directly reflected in the decisions made **Small Group Discussion** Pop-up

Community Survey

Citywide Stakeholders

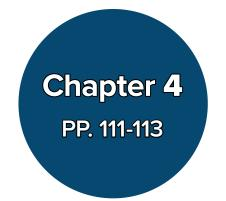
- Internal City of Austin Stakeholders
- PARD Parkners at Zilker
- Concessionaires
- Nonprofit Organizations
- Citywide Organizations
- Local Businesses
- Event/Festival Organizers
- Organized Sports
- Neighborhood Associations
- Cities Connecting Children to Nature Partners
- Academic Institutions
- City-level Governmental Agencies
- Parks & Recreation Department
- Austin Transportation Department
- CapMetro
- Texas Department of Transportation
- Public Works Department
- Watershed Protection Department
- Office of Real Estate Services
- Communications and Public Information
- Austin Water

·----- ;

- Austin Energy
- Housing and Planning
- Office of Sustainability
- Austin Resource Recovery
- Austin Fire Department

COMMUNITY ENGAGEMENT

Community Meeting #5 and Survey #6



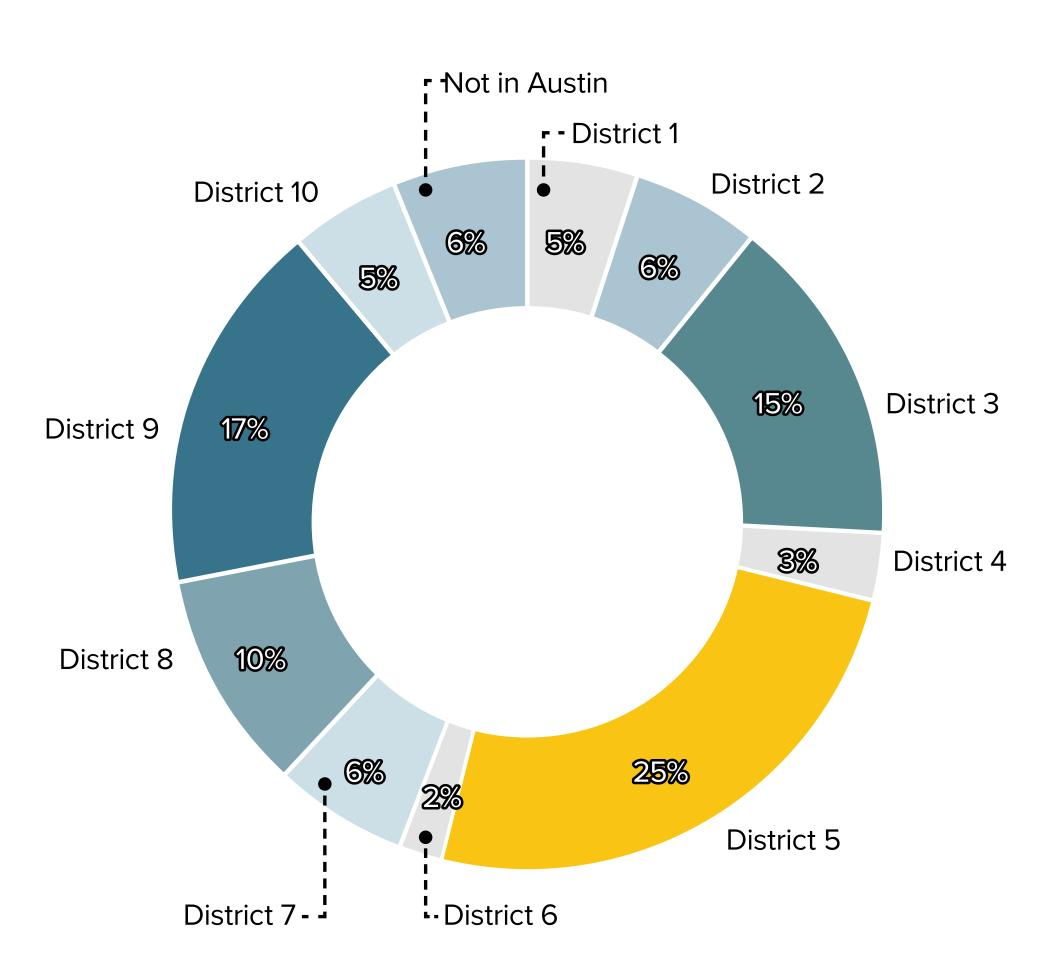
MEETING PARTICIPANTS

148
Zoom Participants

Live Poll Participation

130
Open House
Attendees

298
Questions/Comments
from Open House



OPEN HOUSE PARTICIPANTS

COMMUNITY SURVEY #6

2,898 Participants, 3,430 Comments, More than 2,300 Commenters, 26,904 Views

About 30% of commenters reside around Zilker Park (Zip Code: 78704, 78745)

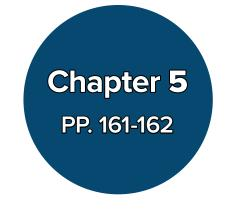
There are more than 6,000 views on the draft walk through video.



EXTERNAL SHUTTLE **Chapter 5** CONNECTING TRANSPORTATION HUBS AND EXTERNAL PARKING GARAGES PP. 157-158 Sustainability 9 Accessibility **Equity, Diversity, and** Inclusion **Nature and Ecology History and Culture** Urban Transportation Commission | 13

ACCESSIBILITY AND MOBILITY

VEHICULAR CIRCULATION











P P P P P P P P P P P P P P P P P P P	

	EXISTING	PROPOSED		
Parking	2,450 spaces	2,450 spaces		
Formal Parking	1,300 Spaces	2,450 Spaces		
Informal Parking	1,150 Spaces	O Spaces		

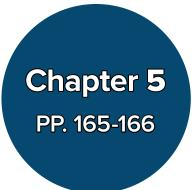
Impervious Cover	36 Acres	27 Acres
Roads	20.9 Acres	19.9 Acres
Parking Lots	12.52 Acres	3.5 Acres
Programs	2.5 Acres	3.6 Acres

- Traffic Light
- Vehicular Stop Sign
- CapMetro Stop
- Internal Shuttle Shop
- Zilker Eagle Stop

- Parking Garage
- Street Parking along Barton Springs Road
- P Surface Parking

ACCESSIBILITY AND MOBILITY

PROPOSED BARTON SPRINGS ROAD CONFIGURATION









Equity, Diversity, and

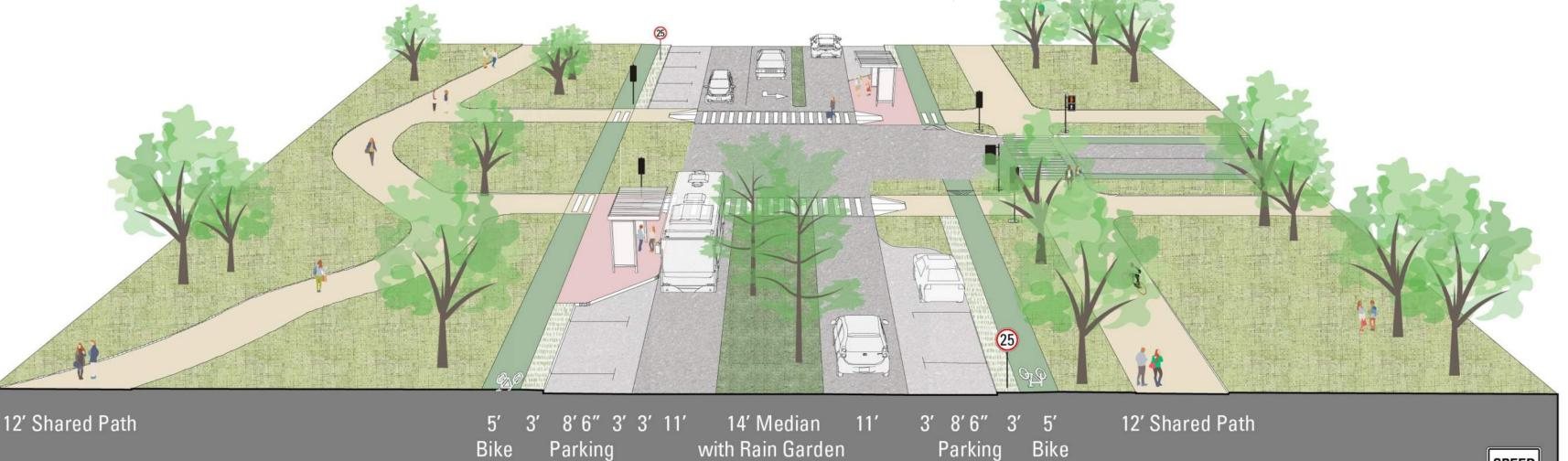





WHAT ABOUT CAPACITY?

There is often concern about reducing the capacity of a fourlane undivided roadway in half by converting it to a twolane with a turn lane cross section. Practitioners have found some cases of the four-lane undivided road operating as a de facto two-lane with a turn lane roadway due to turning movements and driver behavior. Therefore, the effective capacity reduction is much less than the theoretical reduction assumed before implementation.

ource: Road Diet Informational Guide, FHWA Safety Program, US Department of Transportation Federal

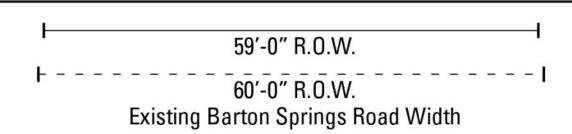






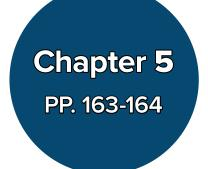
SPEED LIMIT

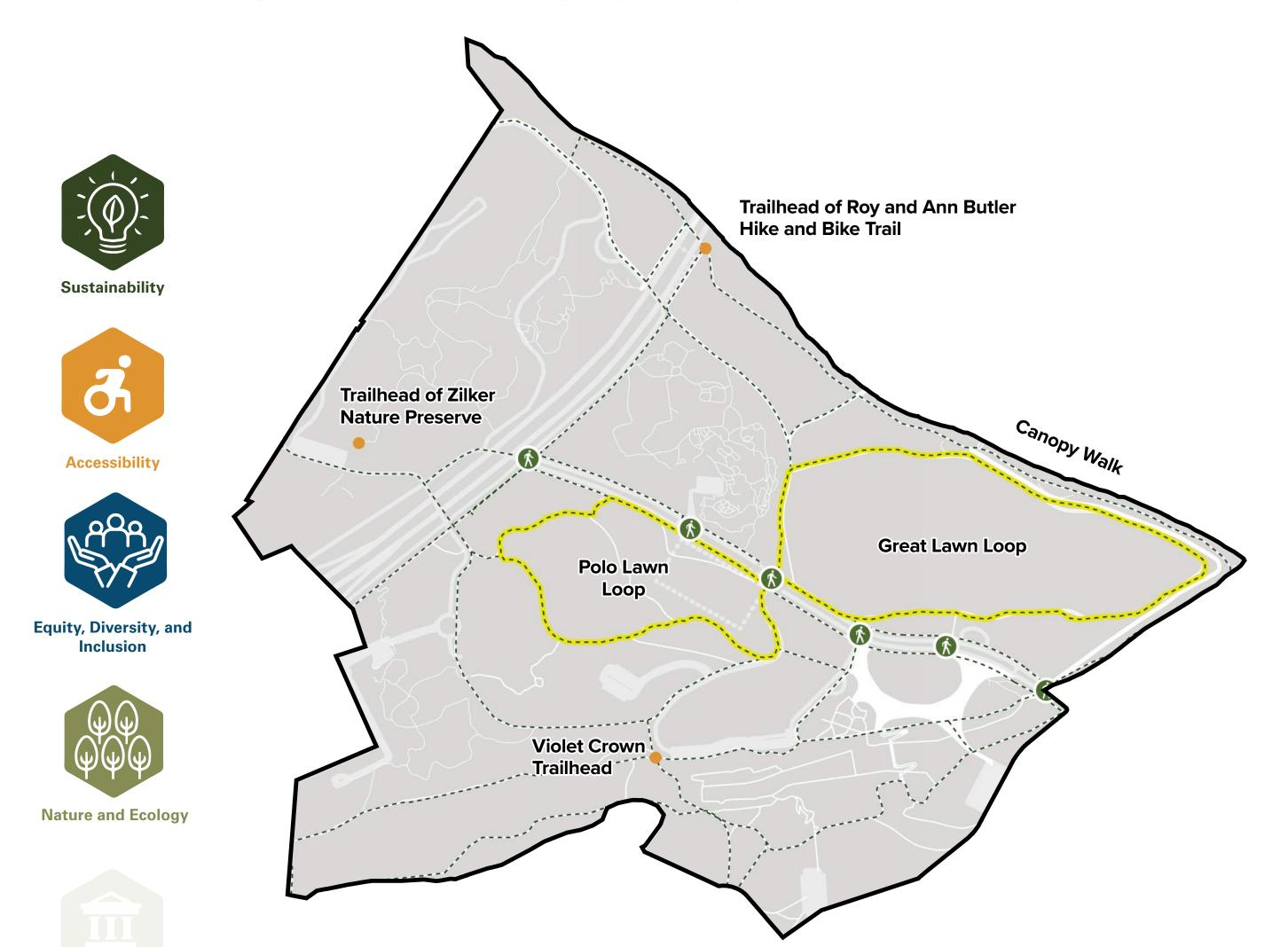
25



ACCESSIBILITY AND MOBILITY

PEDESTRIAN AND BIKE CIRCULATION







Canopy Walk in Serralves Park.
Source: https://scalemag.online/architecture/the-canopy-walkway-in-serralves-park/

EXISTING

PROPOSED

Trails

12.6 Miles 19.5 Miles

Trailhead

Vehicular Network

Loop Trail

Pedestrian and Bike Network

Pedestrian Crossing

Major Pedestrian/Bike Trail

Minor Pedestrian/Bike Trail

+55%



Chapter 5

PP. 123-124









Equity, Diversity, and Inclusion

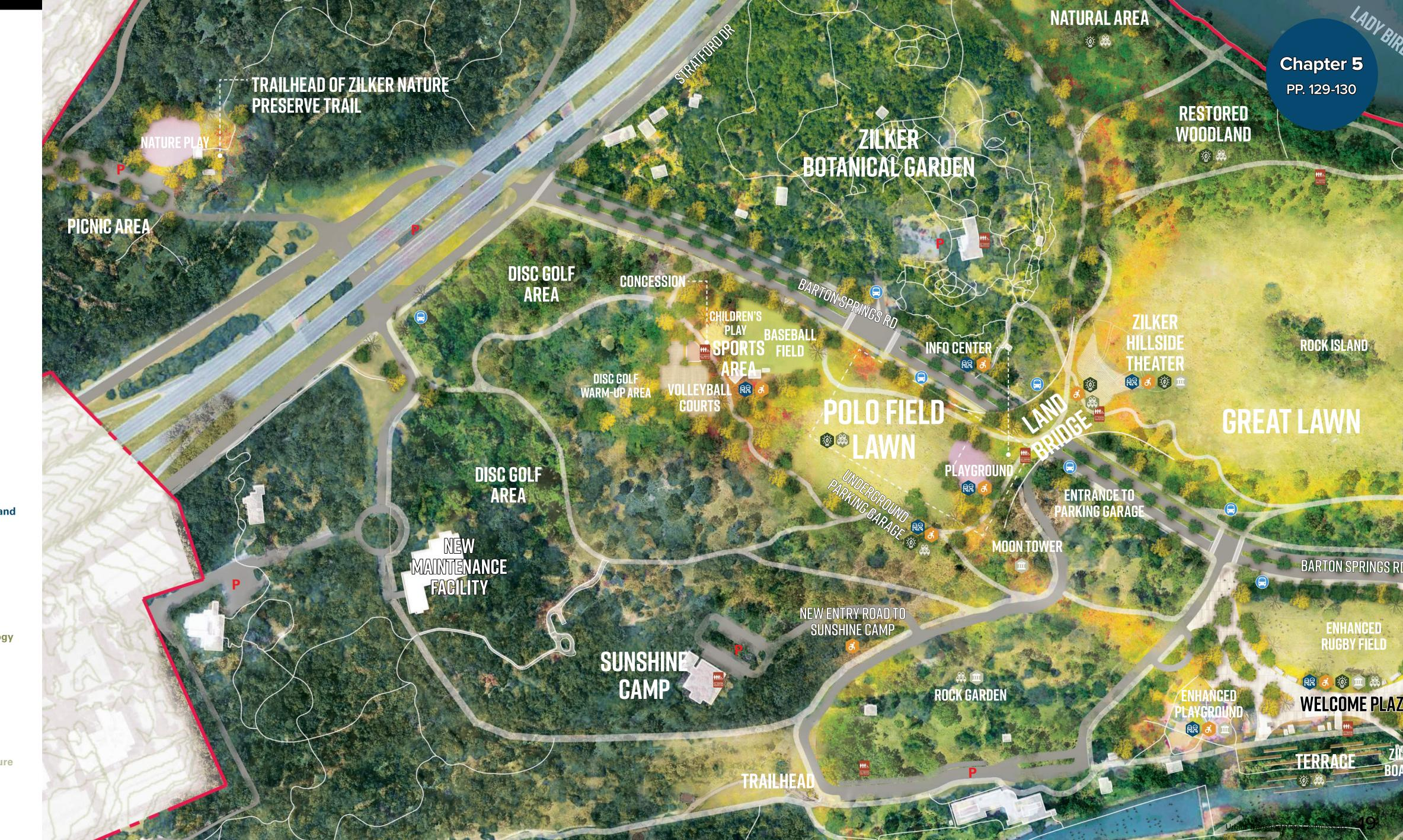


Nature and Ecology





तं









Equity, Diversity, and Inclusion



Nature and Ecology











Equity, Diversity, and Inclusion



Nature and Ecology













Equity, Diversity, and Inclusion



Nature and Ecology





तं

Chapter 5

PP. 143-144

PICNIC AREA







Equity, Diversity, and Inclusion



Nature and Ecology











Equity, Diversity, and Inclusion



Nature and Ecology











Equity, Diversity, and Inclusion



Nature and Ecology

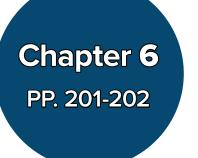




IMPLEMENTATION

PROJECTS

ACCESSIBILITY ADMINISTRATION



ANNUAL BUDGET/ MAINTENANCE REVIEW ZILKER PARK UMBRELLA ORGANIZATION

STRATFORD DR REALIGNMENT

ADDITIONAL AND RELOCATION OF BRIDGES ALONG BARTON CREEK

CLOSING ANDREW ZILKER ROAD FOR VEHICLES

DIVERSE VENDORS AND **OFFERINGS**

DEPARTMENTAL PARTNERSHIPS

ZILKER TRAILHEAD

CLOSING LOU NEFF ROAD TO VEHICLES

PED/BIKE BRIDGE ON LBL

ESTABLISHING PARTNERSHIPS WAYFINDING DESIGN

INTERNAL SHUTTLE

EXTENDED ZILKER EAGLE ROUTE

CANOPY WALK

GARAGE

ADDITIONAL TRAILS

PARKING GARAGE(S)

ECOLOGICAL UPLIFT

DRAINAGE **IMPROVEMENTS** RESTORATION OF LANDFILL AREA

PARKING UNDERGROUND PARKING

REMOVAL OF SURFACE

BARTON SPRINGS ROAD IMPROVEMENTS

NEW TRAILHEAD TO NATURE PRESERVE

EXTERNAL SHUTTLE

RESTORATION OF OLD ZILKER HILLSIDE AREA

MITIGATION OF EROSION **ISSUES**

FACILITY/PROGRAM

BARTON CREEK WATER ACCESS

SOUTH SIDE NEW PLAY **AREAS**

INVASIVE PLANT CONTROL

RESTORATION OF POLO FIELD

> PLAYGROUND NEAR THE LAND BRIDGE

ADDITIONAL RESTROOMS

EXISTING PLAYGROUND

ENHANCEMENT OF

NATURE PLAY

NEW PICNIC AREA WITH CONCESSION

WELCOME PLAZA

RESTORATION OF BARTON CREEK BANKS

TREE CANOPY **ENHANCEMENT**

SPORTS AREA

LAND BRIDGE

INTERPRETIVE STORYLINE

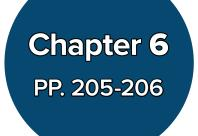
ZILKER HILLSIDE THEATER

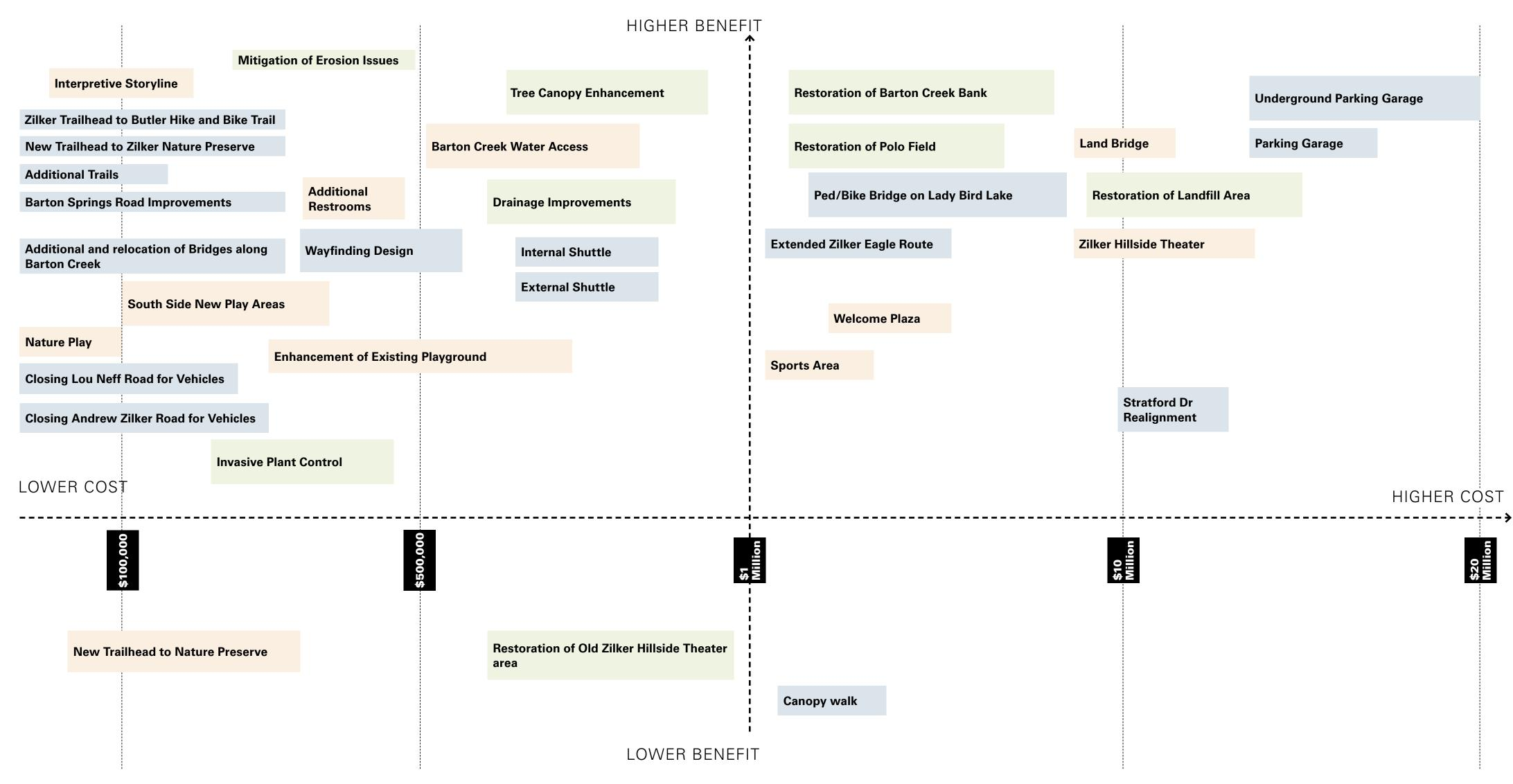
IMPLEMENTATION

COST AND BENEFIT RELATION

HIGHER BENEFIT / LOWER COST



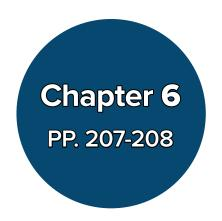




LOWER BENEFIT / HIGHER COST **LOWER BENEFIT / LOWER COST**

IMPLEMENTATION

PROJECT TIMELINE



YEA	R 1-3	NEAR	TERM	MID T	ERM	LON	G TERM
Establishing Partnerships	Departmental Partnerships	Land Bridge	Zilker Hillside Theater	Parking Garage(s)	New Trailhead to Nature Preserve	Sports Area	Canopy Walk
Restoration of Barton Creek Banks	Barton Springs Road Improvements	Closing Andrew Zilker Road for Vehicles	Underground Parking Garage	Restoration of Landfill Area	Ped/Bike Bridge on Lady Bird Lake		Stratford Dr Realignment
External Shuttle	Barton Creek Water Access	Restoration of Old Zilker Hillside Theater Area	Restoration of Polo Field	Additional and relocation of Bridges along Barton Creek	Welcome Plaza		
Additional Restrooms	Internal Shuttle	Enhancement of existing playground	Additional Trails	Zilker trailhead to Butler Hike and Bike Trail	Extended Zilker Eagle Route		
Drainage Improvements	Closing Lou Neff Road for Vehicles	piayground					
Wayfinding Design	South side new playgrounds						
Mitigation of erosion issues	Nature Play						
Zilker Park Umbrella Organization	Interpretive Storyline						
		Removal of Surface Parking					
Tree Canopy Enhancement							
Invasive Plant Control							

CONCLUSION AND NEXT STEPS

IMPACT OF THE VISION PLAN

- Balancing Competing Interests
- Urbanizing Recreation
 Within a Historic Context
- Ensuring Equity, Diversity and Inclusivity
- Linking Programming,
 Funding and Maintenance
- Improving Mobility to and Inside the Park
- Protecting the Ecological Heritage of Zilker

REVIEW AND ADOPTION

- DESIGN COMMISSION
- URBAN TRANSPORTATION COMMISSION
- ENVIRONMENTAL COMMISSION
- PARKS AND RECREATION BOARD
- PUBLIC HEALTH COMMITTEE
- CITY COUNCIL

JAN FEB MARCH APRIL MAY JUNE

THANK YOU

· Zilker Metropolitan Park Vision Plan Website

https://www.austintexas.gov/ZilkerVision

Contact Information

Gregory Montes: ZilkerVision@austintexas.gov

